

TOWN OF PAONIA THURSDAY, AUGUST 20, 2020 TOWN BOARD/ PLANNING & ZONING WORK SESSION AGENDA 5:00 PM

Call to Order

Announcements

New Business

1. Delta County Proposed Land Use Regulations – Elyse Casselberry

Adjournment

AS ADOPTED BY: TOWN OF PAONIA, COLORADO RESOLUTION NO. 2017-10 – Amended May 22, 2018

I. RULES OF PROCEDURE

Section 1. Schedule of Meetings. Regular Board of Trustees meetings shall be held on the second and fourth Tuesdays of each month, except on legal holidays, or as re-scheduled or amended and posted on the agenda prior to the scheduled meeting.

Section 2. Officiating Officer. The meetings of the Board of Trustees shall be conducted by the Mayor or, in the Mayor's absence, the Mayor Pro-Tem. The Town Clerk or a designee of the Board shall record the minutes of the meetings.

Section 3. Time of Meetings. Regular meetings of the Board of Trustees shall begin at 6:30 p.m. or as scheduled and posted on the agenda. Board Members shall be called to order by the Mayor. The meetings shall open with the presiding officer leading the Board in the Pledge of Allegiance. The Town Clerk shall then proceed to call the roll, note the absences and announce whether a quorum is present. Regular Meetings are scheduled for three hours, and shall be adjourned at 9:30 p.m., unless a majority of the Board votes in the affirmative to extend the meeting, by a specific amount of time.

Section 4. Schedule of Business. If a quorum is present, the Board of Trustees shall proceed with the business before it, which shall be conducted in the following manner. Note that all provided times are estimated:

- (a) Roll Call (5 minutes)
- (b) Approval of Agenda (5 minutes)
- (c) Announcements (5 minutes)
- (d) Recognition of Visitors and Guests (10 minutes)
- (e) Consent Agenda including Approval of Prior Meeting Minutes (10 minutes)
- (f) Mayor's Report (10 minutes)
- (g) Staff Reports: (15 minutes)
 - (1) Town Administrator's Report
 - (2) Public Works Reports
 - (3) Police Report
 - (4) Treasurer Report
- (h) Unfinished Business (45 minutes)
- (i) New Business (45 minutes)
- (j) Disbursements (15 minutes)
- (k) Committee Reports (15 minutes)
- (l) Adjournment

Section 5. Priority and Order of Business. Questions relative to the priority of business and order shall be decided by the Mayor without debate, subject in all cases to an appeal to the Board of Trustees.

Section 6. Conduct of Board Members. Town Board Members shall treat other Board Members and the public in a civil and polite manner and shall comply with the Standards of Conduct for Elected Officials of the Town. Board Members shall address Town Staff and the Mayor by his/her title, other Board Members by the title of Trustee or the appropriate honorific (i.e.: Mr., Mrs. or Ms.), and members of the public by the appropriate honorific. Subject to the Mayor's discretion, Board Members shall be limited to speaking two times when debating an item on the agenda. Making a motion, asking a question or making a suggestion are not counted as speaking in a debate.

Section 7. Presentations to the Board. Items on the agenda presented by individuals, businesses or other organizations shall be given up to 5 minutes to make a presentation. On certain issues, presenters may be given more time, as determined by the Mayor and Town Staff. After the presentation, Trustees shall be given the opportunity to ask questions.

Section 8. Public Comment. After discussion of an agenda item by the Board of Trustees has concluded, the Mayor shall open the floor for comment from members of the public, who shall be allowed the opportunity to comment or ask questions on the agenda item. Each member of the public wishing to address the Town Board shall be recognized by the presiding officer before speaking. Members of the public shall speak from the podium, stating their name, the address of their residence and any group they are representing prior to making comment or asking a question. Comments shall be directed to the Mayor or presiding officer, not to an individual Trustee or Town employee. Comments or questions should be confined to the agenda item or issue(s) under discussion. The speaker should offer factual information and refrain from obscene language and personal attacks.

^{*} This schedule of business is subject to change and amendment.

Section 9. Unacceptable Behavior. Disruptive behavior shall result in expulsion from the meeting.

Section 10. Posting of Rules of Procedure for Paonia Board of Trustees Meetings. These rules of procedure shall be provided in the Town Hall meeting room for each Board of Trustees meeting so that all attendees know how the meeting will be conducted.

II. CONSENT AGENDA

Section 1. Use of Consent Agenda. The Mayor, working with Town Staff, shall place items on the Consent Agenda. By using a Consent Agenda, the Board has consented to the consideration of certain items as a group under one motion. Should a Consent Agenda be used at a meeting, an appropriate amount of discussion time will be allowed to review any item upon request.

Section 2. General Guidelines. Items for consent are those which usually do not require discussion or explanation prior to action by the Board, are non-controversial and/or similar in content, or are those items which have already been discussed or explained and do not require further discussion or explanation. Such agenda items may include ministerial tasks such as, but not limited to, approval of previous meeting minutes, approval of staff reports, addressing routine correspondence, approval of liquor licenses renewals and approval or extension of other Town licenses. Minor changes in the minutes such as non-material Scribner errors may be made without removing the minutes from the Consent Agenda. Should any Trustee feel there is a material error in the minutes, they should request the minutes be removed from the Consent Agenda for Board discussion.

Section 3. Removal of Item from Consent Agenda. One or more items may be removed from the Consent Agenda by a timely request of any Trustee. A request is timely if made prior to the vote on the Consent Agenda. The request does not require a second or a vote by the Board. An item removed from the Consent Agenda will then be discussed and acted on separately either immediately following the consideration of the Consent Agenda or placed later on the agenda, at the discretion of the Board.

III. EXECUTIVE SESSION

Section 1. An executive session may only be called at a regular or special Board meeting where official action may be taken by the Board, not at a work session of the Board. To convene an executive session, the Board shall announce to the public in the open meeting the topic to be discussed in the executive session, including specific citation to the statute authorizing the Board to meet in an executive session and identifying the particular matter to be discussed "in as much detail as possible without compromising the purpose for which the executive session is authorized." In the even the Board plans to discuss more than one of the authorized topics in the executive session, each should be announced, cited and described. Following the announcement of the intent to convene an executive session, a motion must then be made and seconded. In order to go into executive session, there must be the affirmative vote of two thirds (2/3) of Members of the Board.

Section 2. During executive session, minutes or notes of the deliberations should not be taken. Since meeting minutes are subject to inspection under the Colorado Open Records Act, the keeping of minutes would defeat the private nature of executive session. In addition, the deliberations carried out during executive session should not be discussed outside of that session or with individuals not participating in the session. The contexts of an executive session are to remain confidential unless a majority of the Trustees vote to disclose the contents of the executive session.

Section 3. Once the deliberations have taken place in executive session, the Board should reconvene in regular session to take any formal action decided upon during the executive session. If you have questions regarding the wording of the motion or whether any other information should be disclosed on the record, it is essential for you to consult with the Town Attorney on these matters.

IV. SUBJECT TO AMENDMENT

Section 1. Deviations. The Board may deviate from the procedures set forth in this Resolution, if, in its sole discretion, such deviation is necessary under the circumstances.

Section 2. Amendment. The Board may amend these Rules of Procedures Policy from time to time.

AGENDA SUMMARY FORM

PAONIA C.O.L.O.R.A.D.O		
Summary:		
Notes:		

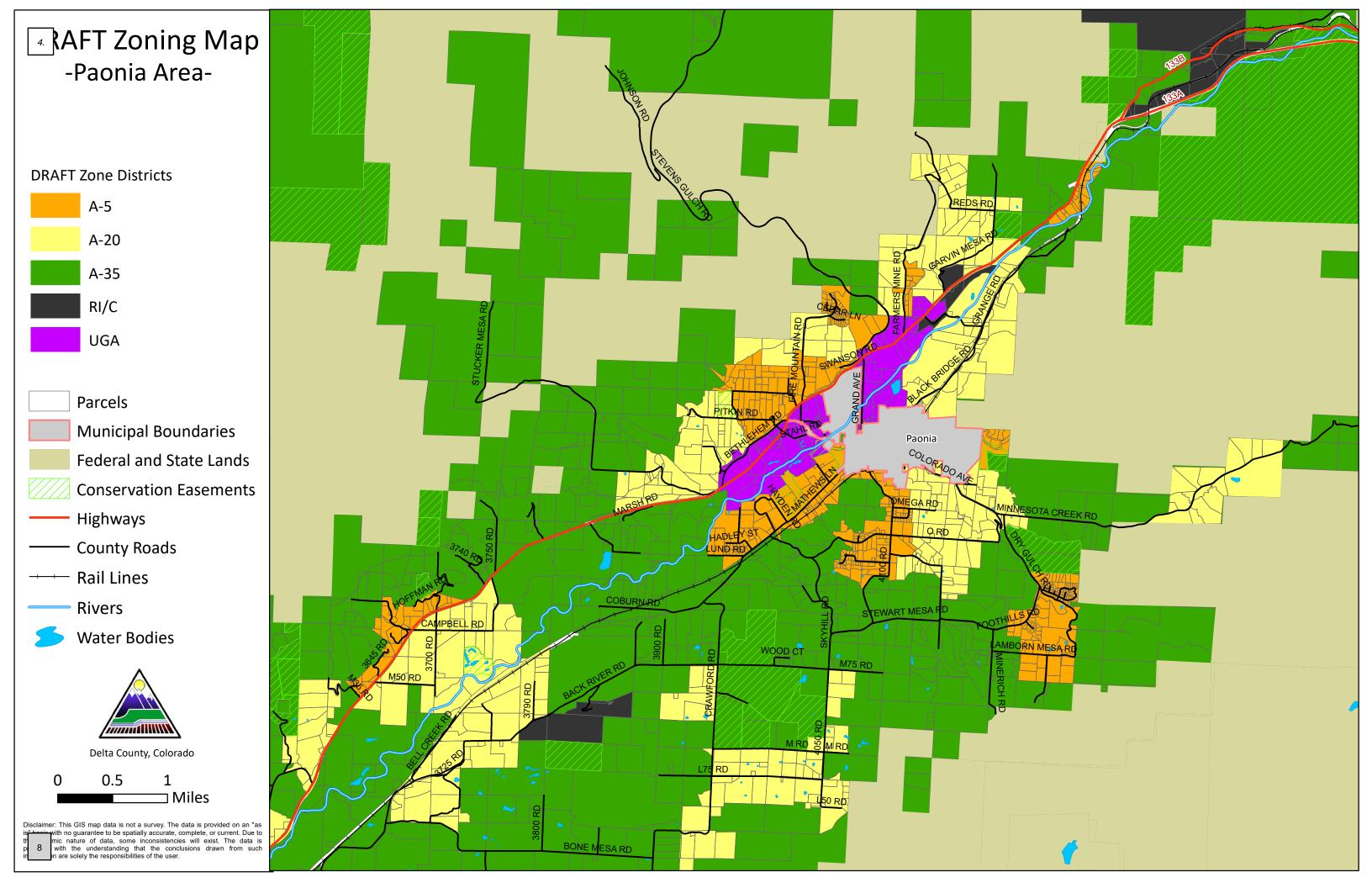
AGENDA SUMMARY FORM

PAONIA		
Summary:		
Notes:		

AGENDA SUMMARY FORM

PAONIA C.O.L.O.R.A.D.O		
Summary:		
Notes:		

PAONIA	Delta County Proposed La	nd Use Regulations	
Summary: A presentation of the	Proposed Land Use Regu	lations from Delta Count	y.
Notes:			
	COUNTY WEBSITE PAGI anty.com/680/Land-Use-R		
		1	



Delta County Land Use Code

DRAFT 2<u>Draft #2</u> for Public Review

<u>July August 2020</u>

Prior to Planning Commission certification of this Land Use Code to the Board of County Commissioners for adoption, the Planning Commission shall submit this document to the Division of Planning of the Department of Local Affairs for advice and recommendation regarding the zoning provisions, as required by C.R.S. § 30-28-122.

Table of Contents

Chapter 1. Intent, Interpretation & Decision Makers	23 13
Section 1. Title; Short Title	23 13
Section 2. Purpose; Interpretation; Authority; Jurisdiction	23 13
A. Purpose. The purposes of this Code are to:	23 13
B. Interpretation	23 13
C. Authority and Jurisdiction	24 <u>1</u> 4
Section 3. Transitional Provisions	25 1 5
A. Effect on Pending Applications	25 1!
B. Effect on Approvals and Permits that Pre-Date the Effective Date	26 1(
C. Effect of Development Agreements	26 1(
D. Effect on "Specific Development Approvals"	27 1 7
E. Effect on Existing Violations	27 1 7
F. No Effect on Existing Easements, Covenants, or Agreements	27 1 7
G. Existing Public Utility Facilities	2919
Section 4. Effective Date; Repealer; Severability	29 <u>19</u>
A. Effective Date; Repealer	29 <u>19</u>
B. Severability	29 1 9
Section 5. Development Approvals Required	29 1 9
A. Development Approval Required	29 <u>19</u>
B. Exemptions from Approval Requirement	30 1 9
Section 6. Development Review Bodies	30 2(
A. Director of Community Development	30 2(
B. Board of County Commissioners	31 2 1
C. Board of Adjustment	31 2 3
D. Planning Commission	33 23

Chapter 2. ZONING DISTRICTS AND LAND USE	36 25
Section 1. Establishment of Zoning Districts	36 25
A. Purpose and Establishment of Zoning Districts	36 25
B. Official Zoning Map Adopted	37 26
C. Interpretation of and Updates to Zoning Map	38 27
Section 2. Land Use by Zoning District	40 29
A. Interpretation of Land Use by Zoning District Tables	40 <u>29</u>
B. Land Use by Zoning District	
C. Uses that are Not Allowed in Any Zoning District	43 32
D. Uses that are Not Listed	43 32
Section 3. Temporary Uses and Accessory Business Use of the Home	44 33
A. Purpose and Application of Division	
B. Temporary Use of Recreational Vehicle, or other similar structure as Dwelling Unit	
C. Farm Stands	
D. Fireworks Stands	
E. Special Events	
F. Accessory Business Use of the Home	47 3€
Section 4. Permitted Uses Approval Standards & Process Requirements	47 36
A. Applicability of Permitted Use Development Standards	47 36
Section 5. Limited Use Approval Standards	47 36
A. Applicability of Limited Use Development Standards	47 36
B. Use Specific Standards	48 37
1. Intensive Agriculture	48 37
Section 6. Conditional Use Approval Standards	63 52
A. Applicable Standards.	63 52
B. Application & Process	6453

Chapter 3. LOTS, BUILDINGS, AND STRUCTURES	65 5 4
Section 1. Lot Dimensions by Zoning District	65 5 4
A. Lot Dimensions	65 5 4
B. Bulk Standards	65 5 4
Section 2. Accessory Residential Uses	66 55
A. Purpose and Application of Division	66 55
B. Additional Residences or Communal Living	66 55
C. Seasonal Farmworker Housing	67 50
Section 3. Other Improvements	67 5(
Chapter 4. SITE DESIGN AND ENVIRONMENTAL STEWARDSHIP	68 5 7
Section 1. Site Layout	68 5 7
A. Purpose and Application of Division	68 57
B. General Design Objectives	68 57
C. Standard Subdivision Design Standards	69 5 8
D. Clustered Subdivision Design Standards	70 5 9
E. Use of Stewardship Areas	71 60
Section 2. Roads, Access, and Circulation	72 6 1
A. Purpose and Application of Division	72 61
B. Access to State Highway System Required	72 61
C. Circulation Objectives	72 61
D. Right-of-Way Dedication Requirements	73 62
E. Engineering Standards and Cross-sections	74 63
F. Road Naming	74 63
G. Site-Specific Determinations	
Section 3. Parking	76 65
A. Purpose and Application of Division	76 65
B. Parking Ratio Guidelines	76 65
C. Parking Area Surfacing	79 68
D. Parking Area Design and Location	79 68

Section 4. Utilities	80 69
A. Purpose and Application of Division	80 69
B. Availability of Utilities	80 69
C. Utility Connections Required	80 69
D. Location of Utilities	80 69
E. Utility Easements	81 70
F. Installation of Utilities	81 70
Section 5. Agricultural, Natural, and Cultural Resources	81 70
A. Purpose and Application of Division	81 70
B. Agricultural Operations and Prime Agricultural Soils	82 71
C. Historic or Archeological Resources	83 72
D. Wildlife	84 73
E. Wetlands	85 74
F. Irrigation Systems	85 74
G. Scenic Impacts	87 76
Section 6. Geologic and Wildfire Hazards	87 76
A. Purpose and Application of Division	87 76
B. Disclaimer	87 76
C. Designation of Hazard Areas	
D. Geologic Hazard Mitigation	88 77
E. Wildfire Hazard Mitigation	91 80
F. Steep Slopes	91 80
G. Abandoned Mines and Quarries	92 81
H. Abandoned ("Orphaned") Oil and Gas Wells	92 81
Section 7. Environmental Quality	93 82
A. Purpose and Application of Division	93 82
B. Stormwater Management, Grading, Erosion, and Sediment Control	93 82
<u>C. Noise</u>	94 83
D. Odor Management	94 83
E. Pest Management	95 83
F Dust Control	96 8 4

Draft #2

G. Weed Control	<u> 9684</u>
H. Exterior Lighting	97 85
I. Domestic Animal Control	97 85
J. Operational Hazard Mitigation and Risk Management	97 85
K. Truck Routing Plans	98 86
Chapter 5. PUBLIC FACILITIES, INFRASTRUCTURE, AND SERVICES	<u>9987</u>
Section 1. Traffic Impacts	99 87
A. Purpose and Application of Division	99 87
B. Traffic Impact Study Contents	<u> 9987</u>
Section 2. Soils Suitability and Drainage Analysis	101 89
A. Purpose and Application of Division	
B. Geologic and Soils Report	
C. Drainage Report	
Section 3. Water Supply and Sanitary Sewage Disposal	104 92
A. Purpose and Application of Division	104 92
B. Determination of Adequacy of Water Supply	
C. Fire Protection Report	
D. Sanitary Sewage Disposal	105 93
E. Irrigation Water	105 93
Section 4. Improvements Agreements and Financial Guarantees	106 94
A. Purpose and Application of Division	106 94
B. Improvements Agreements	106 94
C. Maintenance Agreements	108 96
D. Financial Guarantees	108 96
Chapter 6. LAND DEDICATION, FIRE IMPACT FEES, DEVELOPMENT IMPROVEMENT	10007
AGREEMENTS	109 9/
Section 1. Land Dedication	109 97
A Purpose and Application of Division	10997

B. Land, Easements, and Public Improvements Dedicated or Conveyed to the	
County	109 97
C. Acceptance of Public Improvements	110 98
Section 2. Fire Impact Fees	110 98
Section 3. Development or Improvements Agreements	110 98
Chapter 7. Standardized Application Review Process	112 100
Section 1. Application Submittal Requirements	112 100
A. Pre-Application Meeting	112 100
B. Application	113 101
C. Application Fees and Escrows	
Section 2. Initial Application Review Process	115 103
A. Completeness Review	115 103
B. Sufficiency Review	116 104
C. Technical Review	116 104
D. Recommended Revisions	116 104
E. Stale Applications	117 105
Section 3. Referral to Agencies, Consultants, and Adjacent Property Owners	117 105
A. Referrals	117 105
Section 4. Public Notice	120 108
A. Public Notice	120 108
B. Contents of Public Notice	120 108
C. Types of Public Notice	121 109
D. Type of Public Notice Required by Application Type	121 109
E. Standards for Required Notices	122 110
F. Optional Notices	123 111
G. Frrors in Notices	123 <u>111</u>

pter 8. Review Processes	124 112
Section 1. Zoning Permits, Sketch Plan, and Site Plan Approval Administrative	
Review	
A. Administrative Review Established	
B. Administrative Review Process	124 112
Section 2. Conditional Use Permits and Rezoning Public Hearing Process	125 113
A. Public Hearing Process	125 113
B. Rezoning Approval Standards	126 114
Section 3. Minor Plats, Replat, & Administrative Review	127 115
A. Administrative Review Established	127 115
B. Administrative Review Process	128 116
Section 4. Preliminary and Final Plats Public Hearing Review	129 117
A. Application Review Process	129 117
All applications for subdivision shall be processed in accordance with	
Chapter 9 Standardized Application Review Process	129 117
B. Preliminary Plat	129 117
C. Final Plat	130 118
D. Plat Correction	131 119
Section 5. Other Land Use Approvals	131 119
A. Location and Extent Certificate	131 119
B. Text Amendments	131 119
C. Planned Unit Development	131 119
D. Areas and Activities of State Interest	132 120
Section 6. Vested Rights	132 120
A. Purpose	132 120
B. Eligibility	132 120
C. Required Certifications	132 120
D. Record of Regulations at Time of Application	134 <u>122</u>
E. Special Notice Requirements	134 122
F. Special Provisions for Stale Vested Rights Applications	136 124
G. Effective Date of Approval; Public Notice	136 124

H. Subsequent Regulation Prohibited	137 125
I. Extension and Amendments	138 126
J. Repealer	138 126
K. Recording of Approvals	138 126
L. Effect of Approvals	138 126
M. Duration of Approvals	139 127
N. Extensions of Approvals	139 127
O. Correction of Approvals	140 128
P. Denials	141 129
Chapter 9. Approvals and Denials	142 130
Section 1. Approvals and Denials	142 130
A. Recording of Approvals	142 130
B. Effect of Approvals	
C. Duration of Approvals	142 130
D. Extensions of Approvals	142 130
E. Correction of Approvals	
F. Denials	145 133
Section 2. Continuances and Withdrawal	145 133
Section 3. Successive Applications	145 133
Chapter 10. Administrative Modifications, Variances, Boundary Adjustments	147 135
Section 1. Administrative Modifications	147 135
A. Administrative Modifications and Reasonable Accommodations	147 13 5
Section 2. Variances	148 13 6
A. Variances	
Section 3. Boundary Adjustments	
A. Boundary Adjustment:	
B Process & Authority	149137

Chapter 11. NONCONFORMITIES; DEVELOPMENT REVIEW BODIES AND	
PROCEDURES	151 139
Section 1. Nonconformities	151 13 9
A. Purpose and Application of Division	151 13 9
B. Nonconforming Uses	152 14(
C. Nonconforming Buildings or Structures	153 141
D. Other Physical Nonconformities	154 142
Chapter 12. Appeals	156 1 44
Section 1. Appeals	156 14 4
A. Administrative Appeals to Board of Adjustment	156 14 4
B. Administrative Appeals to Board of County Commissioners	156 14 4
Chapter 13. ENFORCEMENT AND REMEDIES	158 145
Section 1. Violations and Remedies	158 145
A. Nature of Remedies	158 145
B. Administrative Remedies	158 145
C. Subdivision Violations and Remedies	158 145
D. Land Use Planning Violations and Remedies	159 14(
Chapter 14. MEASUREMENTS, CALCULATIONS, RULES OF CONSTRUCTION, ACRONYMS AND DEFINITIONS	162 14 9
Section 1. MEASUREMENTS, CALCULATIONS, RULES OF CONSTRUCTION,	
ACRONYMS AND DEFINITIONS	
A. Lot Area	
B. Lot Dimensions	
C. Setbacks	
D. Rules of Construction	
E. Acronyms	163 15(
Section 2. Definitions	165 <u>152</u>
A	165 152
В	167 15 4

C	167 15 4
D	168 155
E	168 155
F	
G	
Н	
I	
K	
L	
М	
N	
О	
Р	
R	
S	
T	
U	
V	
<u>W</u>	
Y	184 17 1

Appendix	185 172
Junk Ordinance	185 172
35 Acre Road Resolution	185 172
Floodplain Regulations	185 172
Fire Impact Fee Resolutions (reserved)	185 172
Wireless Communications Facility Resolution	185 172
Municipal Intergovernmental Agreements	185 172
Design and Installation Guidelines For UNDERGROUND IRRIGATION WATER CONVEYANCE	185 172
Chapter 1. Intent, Interpretation & Decision Makers	13
Section 1. Title; Short Title	13
Section 2. Purpose; Interpretation; Authority; Jurisdiction	13
A. Purpose. The purposes of this Code are to:	13
B. Interpretation	13
C. Authority and Jurisdiction	14
Section 3. Transitional Provisions	15
A. Effect on Pending Applications	15
B. Effect on Approvals and Permits that Pre-Date the Effective Date	16
C. Effect of Development Agreements	1 6
D. Effect on "Specific Development Approvals"	
E. Effect on Existing Violations	
F. No Effect on Existing Easements, Covenants, or Agreements	
G. Existing Public Utility Facilities	
Section 4. Effective Date; Repealer; Severability	19
A. Effective Date; Repealer	
B. Severability	
Section 5. Development Approvals Required	19
A. Development Approval Required	10

B. Exemptions from Approval Requirement	19
Section 6. Development Review Bodies	2(
A. Director of Community Development	20
B. Board of County Commissioners	21
C. Board of Adjustment	
D. Planning Commission	
Chapter 2. ZONING DISTRICTS AND LAND USE	25
Section 1. Establishment of Zoning Districts	25
A. Purpose and Establishment of Zoning Districts	25
B. Official Zoning Map Adopted	26
C. Interpretation of and Updates to Zoning Map	27
Section 2. Land Use by Zoning District	29
A. Interpretation of Land Use by Zoning District Tables	29
B. Land Use by Zoning District	3(
C. Uses that are Not Allowed in Any Zoning District	32
D. Uses that are Not Listed	32
Section 3. Temporary Uses and Accessory Business Use of the Home	33
A. Purpose and Application of Division	33
B. Temporary Use of Recreational Vehicle, or other similar structure as Dwelling Unit	3/
C. Farm Stands	3/
D. Fireworks Stands	3/
E. Special Events	
F. Accessory Business Use of the Home	
Section 4. Permitted Uses Approval Standards & Process Requirements	36
A. Applicability of Permitted Use Development Standards	36
Section 5. Limited Use Approval Standards	36
A. Applicability of Limited Use Development Standards	36
B. Use Specific Standards	37
1 Intensive Agriculture	3.

Section 6. Conditional Use Approval Standards	52
A. Applicable Standards.	52
B. Application & Process	53
Chapter 3. LOTS, BUILDINGS, AND STRUCTURES	54
Section 1. Lot Dimensions by Zoning District	5 4
A. Lot Dimensions	54
B. Bulk Standards	54
Section 2. Accessory Residential Uses	
A. Purpose and Application of Division	55
B. Additional Residences or Communal Living	55
C. Seasonal Farmworker Housing	56
Section 3. Other Improvements	56
Chapter 4. SITE DESIGN AND ENVIRONMENTAL STEWARDSHIP	57
Section 1. Site Layout	57
A. Purpose and Application of Division	57
B. General Design Objectives	57
G. Standard Subdivision Design Standards	58
D. Clustered Subdivision Design Standards	59
E. Use of Stewardship Areas	60
Section 2. Roads, Access, and Circulation	61
A. Purpose and Application of Division	61
B. Access to State Highway System Required	61
G. Circulation Objectives	61
D. Right-of-Way Dedication Requirements	62
E. Engineering Standards and Cross-sections	63
F. Road Naming	63
G. Site-Specific Determinations	64

Section 3. Parking	65
A. Purpose and Application of Division	65
B. Parking Ratio Guidelines	65
C. Parking Area Surfacing	68
D. Parking Area Design and Location	68
Section 4. Utilities	69
A. Purpose and Application of Division	69
B. Availability of Utilities	69
C. Utility Connections Required	69
D. Location of Utilities	69
E. Utility Easements	70
F. Installation of Utilities	70
Section 5. Agricultural, Natural, and Cultural Resources	70
A. Purpose and Application of Division	70
B. Agricultural Operations and Prime Agricultural Soils	71
C. Historic or Archeological Resources	72
D. Wildlife	73
E. Wetlands	74
F. Irrigation Systems	74
G. Scenic Impacts	76
Section 6. Geologic and Wildfire Hazards	76
A. Purpose and Application of Division	76
B. Disclaimer	76
C. Designation of Hazard Areas	77
D. Geologic Hazard Mitigation	77
E. Wildfire Hazard Mitigation	80
F. Steep Slopes	80
G. Abandoned Mines and Quarries	81
H. Abandoned ("Orphaned") Oil and Gas Wells	81
Section 7. Environmental Quality	82
A. Purpose and Application of Division	82

B. Stormwater Management, Grading, Erosion, and Sediment Control	82
C. Noise	83
D. Odor Management	83
E. Pest Management	83
F. Dust Control	84
G. Weed Control	84
H. Exterior Lighting	85
I. Domestic Animal Control	85
J. Operational Hazard Mitigation and Risk Management	85
K. Truck Routing Plans	86
Chapter 5. PUBLIC FACILITIES, INFRASTRUCTURE, AND SERVICES	 87
Section 1. Traffic Impacts	87
A. Purpose and Application of Division	87
B. Traffic Impact Study Contents	87
Section 2. Soils Suitability and Drainage Analysis	89
A. Purpose and Application of Division	89
B. Geologic and Soils Report	89
C. Drainage Report	90
Section 3. Water Supply and Sanitary Sewage Disposal	92
A. Purpose and Application of Division	92
B. Determination of Adequacy of Water Supply	<u>92</u>
C. Fire Protection Report	93
D. Sanitary Sewage Disposal	93
E. Irrigation Water	93
Section 4. Improvements Agreements and Financial Guarantees	94
A. Purpose and Application of Division	94
B. Improvements Agreements	94
C. Maintenance Agreements	96
D. Financial Guarantees	96

Chapter 8. Review Processes	112
Section 1. Zoning Permits, Sketch Plan, and Site Plan Approval Administrative Review	112
A. Administrative Review Established	112
B. Administrative Review Process	112
Section 2. Conditional Use Permits and Rezoning Public Hearing Process	113
A. Public Hearing Process	113
B. Rezoning Approval Standards	114
Section 3. Minor Plats, Replat, & Administrative Review	115
A. Administrative Review Established	115
B. Administrative Review Process	116
Section 4. Preliminary and Final Plats Public Hearing Review	117
A. Application Review Process	117
All applications for subdivision shall be processed in accordance with Chapter 9 Standardized Application Review Process	117
B. Preliminary Plat	117
C. Final Plat	118
D. Plat Correction	119
Section 5. Other Land Use Approvals	119
A. Location and Extent Certificate	119
B. Text Amendments	119
C. Planned Unit Development	119
D. Areas and Activities of State Interest	120
Section 6. Vested Rights	120
A. Purpose	120
B. Eligibility	120
C. Required Certifications	120
D. Record of Regulations at Time of Application	122
E. Special Notice Requirements	122
F. Special Provisions for Stale Vested Rights Applications	124
G. Effective Date of Approval; Public Notice	124

H. Subsequent Regulation Prohibited	125
I. Extension and Amendments	126
J. Repealer	126
K. Recording of Approvals	126
L. Effect of Approvals	126
M. Duration of Approvals	
N. Extensions of Approvals	127
O. Correction of Approvals	128
P. Denials	129
Chapter 9. Approvals and Denials	130
Section 1. Approvals and Denials	130
A. Recording of Approvals	130
B. Effect of Approvals	130
C. Duration of Approvals	130
D. Extensions of Approvals	130
E. Correction of Approvals	132
F. Denials	133
Section 2. Continuances and Withdrawal	133
Section 3. Successive Applications	133
Chapter 10. Administrative Modifications, Variances, Boundary Adjustments	135
Section 1. Administrative Modifications	135
A. Administrative Modifications and Reasonable Accommodations	135
Section 2. Variances	136
A. Variances	136
Section 3. Boundary Adjustments	137
A. Boundary Adjustment:	137
B. Process & Authority	137

Chapter 11. NONCONFORMITIES; DEVELOPMENT REVIEW BODIES AND	
PROCEDURES	139
Section 1. Nonconformities	139
A. Purpose and Application of Division	139
B. Nonconforming Uses	140
C. Nonconforming Buildings or Structures	141
D. Other Physical Nonconformities	142
Chapter 12. Appeals	144
Section 1. Appeals	144
A. Administrative Appeals to Board of Adjustment	144
B. Administrative Appeals to Board of County Commissioners	
Chapter 13. ENFORCEMENT AND REMEDIES	145
Section 1. Violations and Remedies	145
A. Nature of Remedies	145
B. Administrative Remedies	145
C. Subdivision Violations and Remedies	145
D. Land Use Planning Violations and Remedies	146
Chapter 14. MEASUREMENTS, CALCULATIONS, RULES OF CONSTRUCTION, ACRONYMS AND DEFINITIONS	149
Section 1. MEASUREMENTS, CALCULATIONS, RULES OF CONSTRUCTION, ACRONYMS AND DEFINITIONS	149
A. Lot Area	149
B. Lot Dimensions	149
C. Setbacks	149
D. Rules of Construction	149
E. Acronyms	150
Section 2. Definitions	152
A	152
В	154

Draft #2

C	154
D	155
E	155
F	156
G	156
H	156
I	157
J	158
K	159
L	159
М	159
N	160
0	161
P	163
R	164
S	166
Т	169
U	170
V	170
W	170
Y	171

Appendix	172
Junk Ordinance	
35 Acre Road Resolution	
Five Issue at Fee Resolutions (recovered)	
Fire Impact Fee Resolutions (reserved)	
Wireless Communications Facility Resolution	
Municipal Intergovernmental Agreements	172
Design and Installation Standards For UNDERGROUND IRRIGATION WATER CONVEYANCE	172

Chapter 1. Intent, Interpretation & Decision Makers

Section 1. Title; Short Title

This document shall be titled the Delta County Land Use Code and referred to as "this Code".

Section 2. Purpose; Interpretation; Authority; Jurisdiction

A. Purpose. The purposes of this Code are to:

- 1. Promote the health, safety, and general welfare of the residents of Delta County;
- 2. Protect the character of existing rural, urban communities and neighborhoods in Delta County;
- 3. Ensure that developers and subdividers provide adequate, safe, and efficient public utilities and public improvements, and provide for other community facilities and land for public places and uses; and
- 4. Establish adequate and accurate records of land subdivision.

B. Interpretation

1. Generally.

- a. Delta County has a strong commitment to private property rights, as set out in the County's Master Plan. The freedom to use private property is not just in the owner's interest, but also in the public interest. However; the impacts of the use of private property on surrounding properties, public infrastructure, and/or natural resources is a matter of County concern, and therefore a proper subject of County regulation.
- b. The right to develop and improve private property does not include the right to physically damage or adversely impact neighboring landowners, or to utilize more than the property owner's fair share of public facilities and resources, even if that means that the property owner cannot utilize property for its perceived "highest and best use."
- c. Zoning provides an efficient and fair way to provide for the orderly use and development of land in the County. Land uses that generate noise, dust, traffic or other potential off-site impacts are directed by this Code to certain zoning districts where there are adequate services (including roads, water, and sewer), and where off-site impacts may be more effectively absorbed and/or mitigated.
- d. This Code is designed to increase understanding among landowners, residents, business owners, and decision-makers as to the boundaries between private property rights and public interests in various areas of the County. This Code establishes a regulatory format for what it means to be a "good neighbor" in Delta County in terms of the use and development of land.

- e. This Code was developed in the context of, and subject to, constitutionally protected rights, which are articulated in the Constitutions of the United States and the State of Colorado and interpreted by federal and state courts with jurisdiction in and over Delta County. Further, this Code was developed in the context of constitutional and statutory provisions that both establish and limit the authority of the County government in Colorado.
- 2. **Relationship to Policy and Land Use Plans.** It is the intent of this Code to implement the policies outlined in the Master Plan, as well as other policy documents adopted prior or subsequent to the adoption of this Code. However, neither this Code nor any amendments thereto may be challenged on the basis of any alleged inconsistency or nonconformity with any policy document.
- 3. **Permits Issued in Conflict with Code.** Any permit issued in conflict with the provisions of this Code shall be null and void, and shall not be construed as waiving any provision of this Code, except in such cases where a waiver or modification is expressly authorized by variance or other comparable procedure set out herein. No oversight or dereliction of any office or employee of the County shall legalize, authorize, or excuse any violation of any provision of this Code. No legal, vested, or equitable rights shall be acquired under any invalid zoning or subdivision approval.
- 4. **Basic Requirements.** In their interpretation and application, the provisions of this Code shall be regarded as the basic requirements for the protection of public health, safety, comfort, convenience, prosperity, and welfare. This Code shall be interpreted in order to further its underlying purposes.
- 5. Construction with Other Laws. Whenever any provision of this Code or any provision of any other law, rule, contract, resolution, ordinance, or regulation of the County, state, or federal government contains certain standards covering the same subject matter, the interpretation that gives effect to all of the applicable laws controls unless County jurisdiction is preempted. Generally, that means that the more restrictive requirements or higher standards control the decision.

C. Authority and Jurisdiction

- 1. **Authority and Specific Limitations.** This Code is authorized and limited by the following state laws:
 - a. C.R.S. § 24-6-401, et seq. (Open Meetings Law)
 - b. C.R.S. § 24-65.5-101, et seq. (Notification of Surface Development);
 - c. C.R.S. § 24-67-101, et seq. (Planned Unit Development Act of 1972);
 - d. C.R.S. § 24-68-101, et seq. (Vested Property Rights)
 - e. C.R.S. § 25-15-200.1, et seq. (State Hazardous Waste Siting Act)
 - f. C.R.S. § 25-15-501, *et seq.* (State Hazardous Waste Incinerator or Processor Siting Act)

- g. C.R.S. § 29-20-101, et seq. (Local Government Land Use Control Enabling Act)
- h. C.R.S. § 29-20-201, et seq. (Regulatory Impairment of Property Rights)

Draft #2

- i. C.R.S. § 29-20-301, et seq. (Adequate Water Supply)
- j. C.R.S. § 30-28-101, et seq. (County Planning);
- k. C.R.S. § 30-28-401, et seq. (Cluster Development);
- l. C.R.S. § 31-23-212 (Implementation of Municipal Major Street Plan)
- m. C.R.S. § 43-2-301, et seq. (Vacation Proceedings)
- 2. **Additional Authority and Limitations.** The citations above are expansive, but not necessarily complete. As such, in addition to the specific authorities and limitations set out above, other statutes may be referenced herein or otherwise utilized as the basis for regulations, procedures, or definitions set out in this Code.

3. General Limitations.

- a. No part of this Code shall be interpreted in a manner that irreconcilably conflicts with a Colorado statute. *See* C.R.S. § 30-15-411.
- b. Regulations and restrictions of the height, number of stories, size of buildings and other structures, and the height and location of trees and other vegetation shall not apply to existing buildings, structures, trees, or vegetation except for new growth on such vegetation. *See* C.R.S. § 30-28-118(2)(c).
- c. The application of this Code may be further limited by existing or future federal law that preempts County jurisdiction or authority (*e.g.*, the U.S. Constitution, the U.S. Code, or the Code of Federal Regulations).
- 4. **Jurisdiction.** This Code applies within the unincorporated Delta County, Colorado.

Section 3. Transitional Provisions

A. Effect on Pending Applications

Generally. An application for approval of a site-specific development plan, as well as the
approval, conditional approval, or denial of approval of such plan, shall be governed only by
the duly adopted laws and regulations in effect at the time the complete application is
submitted.

See C.R.S. § 24-68-102.5, Applications - Approval by Local Government.

2. **Immediate Public Health and Safety Exception.** The County may adopt a new or amended ordinance or regulation, when necessary, for the immediate preservation of public health and safety, and may enforce such ordinance or regulation in relation to applications pending at the time such ordinance or regulation is adopted.

See C.R.S. § 24-68-102.5, Applications - Approval by Local Government.

B. Effect on Approvals and Permits that Pre-Date the Effective Date

1. **Generally.** Development that was approved by the County prior to the effective date of this Code, but not completed as of the effective date, may be carried out within the scope of the development approval or permit, provided that the approval or permit is valid and has not lapsed. Work that is authorized by permits must be commenced during the period in which the permit is valid, and then diligently pursued to completion.

2. Duration of Development Approvals.

- a. Development approvals and permits that are valid on the effective date of this Code, but for which no further action has been taken with respect to permitting, construction, or establishment of a land use are valid until the stated expiration date, which may be on the face of the permit or development approval, or within related documents such as development agreements or regulations in force on the date of the approval.
- b. The Director may grant an extension of up to one year for the approvals and permits listed above for good cause shown, provided that a request for the extension is filed with the Director not less than 30 days prior to the expiration date of the approval or permit.
- 3. **Scope of Development Approvals.** This shall not be interpreted to confer rights upon an applicant that are not set out within the scope of a development approval or permit.
- 4. **Conditions of Prior Approvals or Permits.** All conditions of development approvals or permits that were granted or issued prior to the effective date of this Code remain in force according to their own terms, regardless of the standards or requirements of this Code. Conditions of approval may be modified or eliminated by amendment to the development agreement through which the conditions were imposed.
- 5. **Approvals that are Abandoned.** This subsection will set out what happens when a "specific development" that is approved is abandoned. Currently a petition to extinguish the specific development approval is required. Content for this subsection will be provided after review of a sample of development agreements that are currently in place Development previously approved by development agreement that have not begun the use approved for within 12 months of this code shall be considered abandoned unless the development agreement specifically provides otherwise.
- 6. Effect of Termination of Approval. Approvals that terminate pursuant to this become void on the date of termination, and no further development approvals or permits may be issued in reliance upon them. No application for an extension or modification of an approval or permit will be accepted after termination of the approval or permit for which extension or modification is sought.

C. Effect of Development Agreements

This Code does not affect existing, executed development agreements, subdivision improvements agreements, public improvements agreements, or other agreements, however titled, between the

County and a landowner or applicant, except as may be provided therein or by applicable state or federal law.

D. Effect on "Specific Development Approvals"

- 1. **Generally.** Property that is subject to an approved specific development pursuant to the former Delta County Regulation for Specific Developments, as Amended, dated January 22, 2019 (repealed by this Code), may be developed in accordance with the specific development approval during the term of the specific development approval.
- 2. **Modifications to an Existing Specific Development Approval.** Specific development approvals may be modified by amendment to the development agreement that controls the specific development. Such amendments shall be consistent with the requirements of this Code. The Board of County Commissioners may agree to terminate a development agreement related to a specific development approval and allow the use to be addressed as provided in this Code.

E. Effect on Existing Violations

- 1. **Generally.** Any violation of the regulations that were repealed and replaced upon adoption of this Code (*see* Chapter 1, Section 4) shall be treated as follows:
 - a. If a violation occurred prior to the effective date and continued past the effective date, then the County may pursue remedies for each day of violation, based on the applicable ordinances or resolutions that were in effect on each day that the violation occurred.
 - b. If a violation occurred prior to the effective date, but the same activity is no longer a violation after the effective date, then the County may pursue remedies for each day of the violation, based on the ordinances or resolutions that were in effect on each day prior to the effective date during which the violation occurred.
- 2. **Fines and Penalties.** Payment of fines shall be required for any civil penalty assessed prior to the effective date (under the formerly applicable ordinances or resolutions), even if the original violation is no longer considered a violation under this Code.

F. No Effect on Existing Easements, Covenants, or Agreements

1. **Generally.** This Code does not modify, abrogate, or annul any easement, covenant, plat note, or any other agreement related to the use or development of land if the easement, covenant, or agreement pre-dates the effective date and does not contemplate modifications based on future changes to County ordinances and resolutions.

2. No Effect on Private Restrictions.

- a. *Generally*. This Code does not change or override private restrictions on property. This Code will be enforced on property that is subject to private restrictions in the same manner as other properties.
- b. *No Duty to Search for Private Restrictions*. The County has no duty to search for the existence of private restrictions on property. In the review of applications pursuant

Delta County Land Use Code

to this Code, the County will enforce only its own regulations and agreements to which it is a party or has an interest.

3. No Duty to Interpret or Apply Private Restrictions.

- a. The County will not interpret, apply, or enforce private restrictions or agreements (*e.g.*, homeowners' association covenants or private road maintenance agreements). However, the County may interpret or apply private restrictions (which may include placing conditions on, or denying, development approvals) if:
 - 1) It is a party to them, and as a party, the County determines that interpretation or application is necessary or appropriate; or
 - 2) The private restrictions are a conservation easement provided to a third party, and either:
 - The third-party easement holder objects to the proposed development on the basis that it is inconsistent with the terms of the conservation easement; or
 - ii. The County otherwise finds that that proposed development is inconsistent with the terms of the conservation easement.
- b. When the County zones or rezones property or otherwise issues a development approval, such action:
 - 1) Shall not be considered an interpretation regarding existing private restrictions to which the County is not a party; and
 - With respect to conservation easements, the County's interpretation shall not bind the easement holder (if different from the County).
- c. Parties to covenants who seek permits or development approvals from the County that are inconsistent with the covenants do so at their own risk that the covenants may be enforced by other parties who may have standing to file suit.
- 4. **No Duty to Enforce Private Restrictions.** The County will not generally seek to enforce private restrictions. The County may become involved in the enforcement of private restrictions only if:
 - a. The County is a party to or has an explicit right of enforcement set out in the restrictions; or
 - b. The County determines that enforcement is in the interest of the County as a whole; and the County finds that it is likely to have legal standing to enforce the private restrictions; or
 - c. In the case of conservation easements, the County may take action to rescind or modify a development approval if either:
 - 1) The applicant failed to disclose the existence of a conservation easement over the subject property during the development approval process; or

2) A court adjudicates that the development approval is inconsistent with an applicable conservation easement and prohibits the applicant from proceeding with development pursuant to said development approval.

G. Existing Public Utility Facilities

None of the provisions of this Code shall apply to any existing building, structure, or plant, or other equipment owned or used by a public utility. After the effective date of this Code, all extensions, betterments, or additions to buildings, structures, or plant or other equipment of a public utility shall only be made in conformity with this Code, unless the Public Utilities Commission orders (pursuant to C.R.S. § 30-28-127) that such extensions, betterments, or additions to buildings, structures, or plant or other equipment are reasonable and that such extensions, betterments, or additions may be made even though they conflict with this Code.

Section 4. Effective Date; Repealer; Severability

A. Effective Date; Repealer

- 2. **Amendments.** With respect to amended provisions of this Development Code, the "Effective Date" shall be the date that the amended provision became legally operative.

B. Severability

If any portion, paragraph, clause, or phrase within this Development Code is for any reason held to be invalid or unconstitutional, the same shall not affect the validity of this Development Code as a whole or any part or provision thereof, other than the part so adjudicated to be invalid or unconstitutional.

Section 5. Development Approvals Required

A. Development Approval Required

Unless specifically exempted by this Code, development approval is required for development and redevelopment activities. The required development approvals are set out in this Division.

- 1. **Generally.** The following are not subject to approval pursuant to this Code, but may be subject to other permitting processes (*e.g.*, access permits, well permits, septic permits, or federal or state permits or licenses):
 - a. The establishment, continuation, or modification of land uses that are listed as "allowed as-of-right" in Chapter 2, Section 2, *Land Use by Zoning District* in the zoning district in which the subject property is located.
 - b. The establishment, continuation, or modification of accessory business uses of the home.
 - c. The subdivision of land that is statutorily exempt from County Subdivision authority.

Section 6. Development Review Bodies

A. Director of Community Development

- 1. **Generally.** The Director shall be selected by the County Administrator. The County Administrator may appoint himself or herself as the Director.
- 2. **Duties and Responsibilities**. The Director shall supervise the administration and enforcement of this Code, including the following functions:
 - a. Developing and promulgating application forms and checklists as provided in Chapter 8 *Review Process*.
 - b. Coordinating and conducting pre-application meetings.
 - c. Coordinating and conducting various meetings with applicants and residents relating to development review and planning activities.
 - d. Processing and reviewing all applications (or causing applications to be reviewed) and either deciding the applications or making a recommendation regarding how the application should be decided based on the record documents and the applicable provisions of this Code.
 - e. Setting applications on the agendas of the Planning Commission, Board of Adjustment, or Board of County Commissioners, as appropriate.
 - f. Providing public notice (or verifying public notice) as required by this Code.
 - g. Promptly issuing written approvals, permits, resolutions, or orders that reflect the substance of approvals granted pursuant to this Code.
 - h. Maintaining the Zoning Map, including:
 - 1) Updates to reflect rezoning;
 - 2) Resolution numbers to indicate conditional use approvals.

- i. Tracking the term of approvals, and keeping records of approvals that have expired.
- j. Enforcing the provisions of this Code and approvals granted hereunder.
- k. Making recommendations regarding amendments to this Code and to the Master Plan and other land use or strategic plans approved or adopted by the County.
- Developing or supervising the development of master plans, special area plans, or strategic plans, however titled, as directed by the Board of County Commissioners, or the Planning Commission with the approval of the Board of County Commissioners.

3. Additional Authorization.

- a. The Director is authorized to:
 - Create illustrations, figures, and illustrative examples, and include them in this Code as the Director determines appropriate to provide additional clarity as to the intent of the standards set out herein;
 - 2) Add and maintain cross-references within this Code as the Director determines appropriate to facilitate navigation of this Code;
 - Add and maintain external hyperlinks from this Code as the Director determines appropriate to facilitate access to materials referenced in this Code; and
 - 4) Correct typographical and punctuation errors within this Code.
- b. If the Director exercises the authority that is delegated by this subsection, the Director shall report the same to the Planning Commission and Board of County Commissioners at their next regularly scheduled meetings.

B. Board of County Commissioners

- 1. **Generally.** The Board of County Commissioners shall have all powers conferred upon it by law, and shall make such delegations and take such responsibilities for administration of this Code as are set out herein.
- 2. **Special Voting Requirements for Rezonings and Text Amendments.** If the Planning Commission disapproves a proposed rezoning or text amendment within 30 days after the same is submitted to the Planning Commission, the proposed rezoning or text amendment may be adopted by the County Commission only by majority vote of the entire Board of County Commissioners. *See* C.R.S. § 30-28-116.

C. Board of Adjustment

- 1. **Generally.** The Board of County Commissioners shall appoint a Board of Adjustment of three or five members.
- 2. Composition and Compensation of Board of Adjust.

- a. *Qualifications*. All members of the Board of Adjustment shall be residents of the County. Not more than half of the members of the Board of Adjustment may at any time be members of the Planning Commission.
- b. *Term.* Members of such Board of Adjustment shall serve for a term of three years, and shall be staggered such that the term of at least one member will expire each year.
- c. *Removal*. Any member of the Board of Adjustment may be removed for cause (misconduct, nonperformance, or ineligibility) by the Board of County Commissioners upon written charges and after a public hearing.
- d. *Vacancies*. Vacancies shall be filled for the unexpired term in the same manner as in the case of original appointments.
- e. Associate Members (Alternates). The Board of County Commissioners may appoint associate members of the Board of Adjustment, and, in the event that any regular member is temporarily unable to act owing to absence from the county, illness, interest in a case before the Board of Adjustment, or any other cause, his place may be taken during such temporary disability by an associate member designated for that purpose.
- f. *Compensation*. The Board of County Commissioners shall fix *per diem* compensation and terms for the members of the Board of Adjustment, which terms shall be of such length and so arranged that the term of at least one member will expire each year.

3. Powers and Duties.

- a. *Powers*. The Board of Adjustment shall have all authority conferred upon it by this Code and C.R.S. § 30-28-101, *et seq*.
- b. *Officers*. The Board of Adjustment shall elect a chair from its members, whose term shall be for one year, and the Board of Adjustment may create and fill such other offices as it may determine.
- c. Rules, Regulations, and Records:
 - 1) The Board of Adjustment may adopt supplemental rules of procedure not inconsistent with this Code or C.R.S. § 30-28-101, et seq.
 - 2) Meetings of the Board of Adjustment shall be held at the call of the chair and at such other times as the Board of Adjustment in its rules of procedure may specify.
 - 3) The chair, or in his or her absence the acting chair, may administer oaths and compel the attendance of witnesses by application to the District Court. The District Court, upon proper showing, may issue subpoenas and enforce obedience by contempt proceedings as provided in C.R.S. § 30-28-117(4).
 - 4) The Board of Adjustment shall keep minutes of its proceedings showing the vote of each member upon each question, or, if absent or failing to vote, indicating such fact, and shall keep records of its examinations and other

official actions, all of which shall be immediately filed in the office of the board and shall be a public record.

- d. Open Meetings. All meetings of the Board of Adjustment shall be open to the public.
- 4. **Voting Requirement.** As required by C.R.S. § 30-28-118(3), the reversal or modification of an administrative decision pursuant to Chapter 12, Appeals, or the grant of a variance

pursuant to Chapter 10, Section 2, Variances, requires the concurring vote of:

- a. Three members of a three-member BOA; or
- b. Four members of a five-member BOA.

D. Planning Commission

- 1. **Generally.** The Board of County Commissioners shall appoint a Planning Commission of not less than three and not more than nine members.
- 2. Composition and Compensation of Planning Commission.
 - a. Membership. Each member of the Planning Commission shall be a resident of the County. Three members of the Planning Commission shall be selected from each County Commissioner District.
 - b. Term. The term of appointed members of the Planning Commission shall be three years and until their respective successors have been appointed, but the terms of office shall be staggered by making the appointments so that approximately onethird of the members' terms expire each year.
 - c. Removal. Any member of the Planning Commission may be removed for cause (misconduct, nonperformance, or ineligibility) by the Board of County Commissioners upon written charges and after a public hearing.
 - d. Vacancies. Vacancies shall be filled for the unexpired term in the same manner as in the case of original appointments.
 - e. Associate Members (Alternates). The Board of County Commissioners may appoint one associate member of the Planning Commission from each County Commissioner District. Each associate member shall be a resident of the County, and, in the event any regular member is temporarily unable to act due to absence from the County, illness, interest in any matter before the Planning Commission, or any other cause, his or her place may be taken during such temporary disability by an Associate Member designated for that purpose.
 - Compensation. The members of the Planning Commission shall receive such compensation as may be fixed by the Board of County Commissioners, and the Board of County Commissioners shall provide for reimbursement of the members of the Planning Commission for actual expenses incurred.
- 3. Powers and Duties.

- a. *Powers*. The Planning Commission shall have all authority conferred upon it by C.R.S. § 30-28-101, *et seq*.
- b. *Officers*. The Planning Commission shall elect a chair from its members, whose term shall be for one year, and the Planning Commission may create and fill such other offices as it may determine.
- c. Rules, Regulations, and Records. The Planning Commission shall adopt such rules and regulations governing its procedure as it may consider necessary or advisable and shall keep a record of its proceedings, which record shall be open to inspection by the public at all reasonable times.
- d. *Open Meetings*. All meetings of the Planning Commission shall be open to the public.
- e. Experts and Staff. The Board of County Commissioners has the authority to employ experts and a staff and shall pay such expenses as may be deemed necessary for the Planning Commission to carry out the powers conferred and the duties prescribed in this Code. The Planning Commission is directed to make use of the expert advice and information which may be furnished by appropriate federal, state, county, and municipal officials, departments, and agencies and in particular by the Director of the Division of Planning in the Department of Local Affairs of the State of Colorado.
- f. Funding Sources. The Planning Commission is specifically empowered to receive and expend all grants, gifts, and bequests, specifically including state and federal funds and other funds available for the purposes for which the Planning Commission exists, and to contract with the state of Colorado, the United States, and all other legal entities with respect thereto. The Planning Commission may provide, within the limitations of its budget, matching funds wherever grants, gifts, bequests, and contractual assistance are available on such basis.

Chapter 2. ZONING DISTRICTS AND LAND USE

Section 1. Establishment of Zoning Districts

A. Purpose and Establishment of Zoning Districts

1. Purpose.

- a. Relationship to Master Plan. This Code is designed to bring Delta County's land use regulations into consistency with the 2018 Delta County Master Plan. The Master Plan identified a need to create a simple, clear, fair, and predictable set of regulations. The Master Plan also identified a need to provide clarity and assurances for residents and property owners, and more predictability for commercial activities in the County.
- b. *Land Use in General*. This Code is designed to clarify where commercial, industrial, agricultural, and residential uses are most appropriately located around the County.
- c. Commercial Land Uses. This Code identifies the range of commercial uses that are anticipated in the County, and further identifies zoning districts in which each type of commercial use is appropriate or may be appropriate if certain conditions are met. Generally, commercial uses are most appropriately located in the RI/RC and UGA zoning districts. However, most of the other zoning districts allow for multiple land uses and sufficient flexibility such that a wide range of commercial land uses may be located almost anywhere where adequate services can be provided, and standards of this Code can be met.

Page 37

2. **Zoning Districts Established.** In order to carry out the provisions of this Code, the County is divided into the following zoning districts:

Table 2.a					
Zoning Districts					
Abbreviation	Zoning District Name	Purposes			
A-35	Agriculture (35-acre)	This zoning district is intended for agricultural and rural residential uses on larger parcels (generally, 35 acres or more). It allows for the broadest range of agricultural and supporting uses.			
A-20	Agriculture (20-acre)	This zoning district is intended for agricultural rural residential uses on parcels of land that are generally 20 acres or more. It allows for a broad range of agricultural and supporting uses.			
A-5	Agriculture (5-acre)	This zoning district is intended for small-scale agricultural and large-lot residential uses.			
RI/C	Rural Industrial / Commercial	This zoning district is intended to provide for rural industries that support farming and resource-based industries, or that otherwise benefit from locating outside of municipal boundaries (e.g., minerals processing, oil and gas services, etc.), as well as for a range of commercial uses in areas where there are sufficient services and infrastructure to accommodate them.			
UGA	Urban Growth Area	This zoning district applies to areas near incorporated municipalities, and provides a way for the County to work with the municipalities to achieve ordered urban and suburban growth. Areas around municipalities that are intended for new or continuing agricultural uses, or rural commercial/industrial development should not be zoned UGA.			

B. Official Zoning Map Adopted

- 1. **Official Zoning Map Adopted.** The boundaries of zoning districts are shown upon the map entitled "Official Zoning Map of Delta County, Colorado" (referred to hereinafter as "Zoning Map") which is incorporated into and made part of this Code by this reference.
- 2. **Force and Effect.** The Zoning Map and all notations, references, and other information shown on it are a part of this Code and have the same force and effect as this Code.

3. Status of Zoning Map. The Zoning Map that is on file at the Planning Department shall control in the event of a conflict between the map that is on file and any other reproduction of said map, including but not limited to, maps that are made available electronically.

C. Interpretation of and Updates to Zoning Map

1. Generally.

- a. Updates to the Zoning Map shall be made administratively following approval of a rezoning by the Board of County Commissioners.
- b. Technical changes to the Zoning Map that are necessary to correct the map and ensure that it accurately reflects zoning district boundaries previously approved shall also be made administratively.
- c. The precise location of any zoning district boundary line shown on the Zoning Map shall be defined by the rules of subsections (2), (3), (4), and (5) below, applied sequentially until the location is identified.

2. Rezoning Ordinances Resolutions.

- a. Rezoning ordinances resolutions shall be promptly reflected on the Zoning Map. The boundaries of property that are specified in a rezoning ordinance resolution are controlling, except as provided in this subsection.
- b. Conflicts between the zoning district boundaries on the Zoning Map and the zoning for property provided by an adopted rezoning ordinance resolution dated after the effective date of this Code could result from administrative, cartographic, or scrivener's errors. In the event of such conflict:
 - 1) It is presumed that the adopted rezoning ordinance-resolution controls, and the Zoning Map shall be promptly corrected when the conflict is identified. The Director shall provide written notice of the correction to the owners of property that is the subject of a Zoning Map correction.
 - 2) The presumption may be rebutted if it is obvious that the error is within the text of the rezoning ordinance resolution, in that:
 - i. The rezoning affects property that was not the subject of the application for rezoning; or
 - ii. The rezoning affects only a portion of the property that was the subject of the application, the application requested rezoning for the entire property, and the application was granted without conditions that restricted the extent of the rezoning.
- 3. **Identifiable Features.** In the absence of a rezoning ordinance-resolution that specifies parcel boundaries, where zone boundary lines appear to follow identifiable features, their location shall be determined by applying the rules of this subsection in order from (a) to (i):
 - a. Rights-of-Way. Boundary lines shown as following, or approximately following, roads, alleys, railroad tracks, or utility lines shall be construed as following the

- b. *Municipal or County Boundaries*. Boundary lines shown as following, or approximately following, municipal or County boundary lines shall be construed as following such lines.
- c. Property Lines. Boundary lines shown as following, or approximately following, lot lines or other property lines shown on the Zoning Map shall be construed as following such lines.
- d. *Floodplains*. Boundary lines shown as following, or approximately following, floodplain boundary lines shall be construed as following such lines.
- e. Service Area Boundaries. Boundary lines shown as following, or approximately following, special district service area boundary lines shall be construed as following such lines.
- f. Toe or Top of Slope. Boundary lines shown as following, or approximately following, the toe or the top of a steep slope, shall be construed as following the contour line of the toe or top of slope.
- g. *Watercourses*. Boundaries shown as following, or approximately following, the centerline of streams, canals, or other watercourses shall be construed as following the channel centerline.
- h. *Parallel to Features*. Boundaries shown as materially separated from, or shown within a set distance from, any of the boundaries or features listed in paragraphs (a) through (g), above, shall be construed to be separated from such features at such distances as are shown by the scale on the Zoning Map.
- i. Changes in the Location of Identifiable Features. Generally, the location of identifiable features that are used to identify zoning district boundaries shall be the location of the features on the date that the zoning district was assigned or changed. However, in the event of a natural change in the location of streams or other watercourses, the zoning district boundary shall be construed as moving with the channel centerline, and such movement shall not render existing development nonconforming.
- 4. **Un-subdivided Land or No Identifiable Feature.** In the absence of a rezoning ordinance resolution that specifies parcel boundaries, on unsubdivided land, or where a district boundary follows no identifiable feature, the location of zone boundaries shall be determined by applying the following rules in sequential order until the boundaries are known:
 - a. *Text Dimensions*. The boundary shall be located by reference to dimensions shown in text on the Zoning Map, if any.
 - b. *Map Scale.* The boundary shall be located using the map scale appearing on the Zoning Map.

- 5. All Land Within the Unincorporated County Shall Be Zoned. It is the intent of the Board of County Commissioners that all land within the unincorporated areas of the County shall be zoned. Accordingly, the A-35 zoning district shall be applied to all land on the Zoning Map that is not the subject of one of the situations identified in subsections (2), (3), or (4), above, and:
 - a. Within the unincorporated area of the County;
 - b. Not within a public right-of-way; and
 - Not shown within the boundaries of a particular zoning district on the Zoning Map.

Section 2. Land Use by Zoning District

A. Interpretation of Land Use by Zoning District Tables

- 1. **Generally.** Table 2.b, below, *Land Use by Zoning District* describes which land uses are permitted as-of-right without review, permitted as-of-right after review, permitted if certain conditions are met, permitted after public hearing if certain conditions are met, and not allowed in each zoning district.
- 2. **Legend.** The following symbols are used in the tables in this Division:
 - a. "A" means "allowed as-of-right." These uses must comply with applicable standards of this Code, but do not require review for compliance before they are established. However, they may require other types of permits (e.g., well permits, septic permits, or access permits).
 - "P" means "allowed, with a zoning permit." These uses require a zoning permit. Zoning permits are issued by the Director aAfter administrative review for compliance with the general requirements of this Code prior to establishment of the use. See Chapter 9, Section 1, Approvals and Denials. Other types of permits (e.g., well permits, septic permits, or access permits) may also be required.
 - c. "L" means "limited use." Limited uses require a zoning permit and sketch or site plan approval. Zoning permits are issued by the Director After administrative review for compliance with specific standards that pertain to the use, as well as the general requirements of this Code. Applications for limited uses may be referred to specific referral agencies. If there is an asterisk (*) next to the L, then public notice of the application is required pursuant to Chapter 8, Section 4, Preliminary and Final Plats Public Hearing Review. See Chapter 9, Section 1, Approvals and Denials. Other types of permits (e.g., well permits, septic permits, or access permits) may also be required.
 - "C" means "conditional use." Conditional uses are subject to public hearing review for compliance with specific standards that pertain to the use, the general standards for all conditional uses, and the general requirements of this Code. Applications for conditional uses will be referred to referral agencies. Public notices of hearings on the application are required pursuant to Chapter 8, Section 4, Preliminary and Final Plats Public Hearing Review. Conditional use permits are issued by the Planning

<u>Department</u> County after public hearing review <u>and approval by the Board of County Commissioners</u>. *See* Chapter 9, Section 2, *Continuances and Withdrawal*. Other types of permits (*e.g.*, well permits, septic permits, or access permits) may also be required.

- e. "—" means that the use is not allowed in the specified zoning district.
- 3. **Multiple Uses.** In instances where a proposed development will combine more than one listed use, each listed shall be evaluated independently for compliance with applicable standards.

B. Land Use by Zoning District

The land uses that are allowed in each zoning district are set out in Table 2.b, Land Use by Zoning District.

TABLE 2.b LAND USE BY ZONING DISTRICT						
	Zoning District					
Land Use Category / Land Use	A35	A20	A5	RI/C	UGA	
Agriculture Land Use Category						
Agriculture, Agribusiness, Silviculture, Viticulture	Α	А	Α	Α	Α	
Intensive Agriculture Land Use Category						
Minor Animal Feeding Operation ("MAFO")	Р	Р	L*	L*	_	
Intense Animal Feeding Operation ("IAFO")	L * [EC2]	L*	L*	L*	_	
Concentrated Aquatic Animal Production ("CAAP")	L*	L*	L*	_	_	
Concentrated Animal Feeding Operations (Large "CAFO")	L*	L*	_	_	_	
Rural Residential Land Use Category						
Single Family Detached	Α	Α	Α	Α	Α	
Duplex or Triplex	Α	Α	Α	Α	Α	
Manufactured Home Park	С	С	С	_	L	
Multifamily (4+ dwelling units)	L	L	L	L	L	
Assisted Living, Congregate Care, or Nursing Home	_	_	L	_	L	
Agricultural Support and Rural Industries Land Use Category						
Farm Supply / Feed and Seed	L	L	L	Α	Α	
Automobile Fueling or Service Station	_	_	_	Α	А	
Kennel	Α	Α	Α	Α	L	
Rural Light Industry with Retail	Р	Р	Р	Р	Р	
Rural Light Industry without Retail	Α	Α	Α	Α	Α	
Rural Medium Industry (e.g., hemp processing, slaughterhouse, meat processing, sawmill)	L <u>*</u>	L <u>*</u>	<u>C</u> Ł	<u>LP</u>	<u>C</u> Ł	
Rural Heavy Industry (e.g., explosives, rock crushing, tannery)	L <u>*</u>	L <u>*</u>	С	Р	_	
Veterinary Hospital or Clinic	Α	Α	Α	Α	Α	
Oil and Gas Support Services	L <u>*</u>	L <u>*</u>	L <u>*</u>	Α	L <u>*</u>	

Community Land Use Category						
Place of Assembly (e.g., churches, grange halls, etc.)	Α	Α	Α	С	Α	
Schools and Child Care Centers	L	L	Р	_	Р	
Cemetery	Р	Р	Р	Р	Р	
Commercial Land Use Category						
Retail Sales and Services (also includes banks, real estate, etc.)	L	L	L	Р	Р	
Office	L	L	L	Α	Α	
Restaurant	Р	Р	Р	Р	Р	
Sexually-Oriented Business	_	_	_	L	_	
Rural Recreation and Hospitality Category						
Bed and Breakfast	Α	Α	Α	С	Α	
Guest Ranch	Р	Р	Р	С	L	
Lodging (Inn, Hotel, Motel)	L	L	L	С	L	
Resort or Conference Center Hotel	С	L	L	L	L	
Equestrian Facilities (training, arenas, horse boarding, etc.)	Α	Α	Α	Α	Α	
Outdoor Shooting Range	С	С	С	С	_	
Indoor Shooting Range	L	L	L	L	L	
Racetrack	С	С	С	Р	_	
Paintball Course	A <u>L</u>	A <u>L</u>	A <u>L</u>	_	_	
Hunting, Fishing, or Watersports Club	Α	Α	Α	_	Р	
Campground	L	L	L	_	L	
Parks, Passive Recreation, Open Space, or Golf Course	Α	Α	Α	Α	Α	
Other Active Outdoor Recreation	<u>L</u> A	A <u>L</u>	A <u>L</u>	Р	Р	
Theater	_	Р	Р	_	<u>€A</u>	
Outdoor Theater	С	Р	Р	_	С	
Utilities, Communications, Mining, Energy, Transportation, and Dis	posal Cate	egory				
Water or Wastewater Treatment Plant	Р	Р	Р	Р	Р	
Wireless Communications Facility	See Wireless Communications Facility Resolution					
Renewable Energy Facility	L	L	L	L	L	
Truck Stop / Truck Wash	_	_	_	Р	Р	
Airport , Airstrip, Helicopter Landing Pad	L <u>*</u>	L <u>*</u>	L <u>*</u>	L <u>*</u>	L <u>*</u>	
Salvage Yard	С	С	С	С	С	
Minerals Extraction / Quarry	С	С	С	С	С	
Oil and Gas Extraction	(reserved)					
Waste Transfer Station	_	_	_	С	_	
Landfill	С	С	С	_	_	
Hazardous Waste Landfill	С	_	_	_	_	

C. Uses that are Not Allowed in Any Zoning District

The following uses are not allowed in any zoning district:

- a. Marijuana Uses; and
- b. Outdoor Junk Storage

D. Uses that are Not Listed

1. **Generally.** If a proposed use (including but not limited to any specific type of commercial use) is not listed in Table 2.b, *Land Use by Zoning District*, or in Chapter 2, Section 2(c), *Uses that are Not Allowed in Any Zoning District*, then the proposed use shall be evaluated pursuant to this.

2. Administrative Determination of Proposed Use.

- a. The Director shall review the description of the proposed use and decide whether the proposed use is:
 - 1) A principal land use, which is a use of land on an ongoing basis for a particular purpose, or a use that occupies permanent buildings or facilities on the land (*e.g.*, a farm, a shop, a dwelling unit, or a new neighborhood);
 - 2) A seasonal land use, which is a use of land and temporary buildings or structures for a continuous period of six months or less during any 12-month period, at the conclusion of which the temporary buildings or structures are removed (e.g., a farm stand that is not located on a farm);
 - A temporary land use, which is the temporary use of land (with or without temporary buildings or structures) for a purpose which is related to construction, sales, or special events (*e.g.*, a large festival or carnival that is held outside of an amusement park or fairgrounds);
 - An accessory use, which is a use of land that is associated with, but clearly subordinate to, a principal use (*e.g.*, a farm stand that is located on a farm, an accessory dwelling unit, or a business use of the home);
 - 5) An accessory building or structure (*e.g.*, a shed, ball field lighting, small wind energy conversion systems, fencing, etc.);
 - Mechanical, water, wastewater, electrical equipment, or communications equipment that provides services to a building or use on the applicant's property and not to other properties (e.g., air conditioner, water well, septic tank, roof-mounted or building-integrated photovoltaic panels, roof or wall-mounted television or HDTV antenna, etc.); or
 - An area or activity that is a customary part of the existing or approved principal use of the applicant's property (*e.g.*, a football field at a high school, or a garden or backyard play equipment on a residential lot).
- b. Proposed principal land uses shall be evaluated according to the standards of subsection (3), below. Other uses above do not require further analysis under this,

- 3. **Principal Land Uses.** New or changed land uses are exempt, permitted, limited, conditional, or prohibited in the same manner as uses defined in Table 2.b, above, and to which they are most similar. An unlisted use is similar to a listed use if, with regard to each of the decision criteria below, the unlisted use has no greater impacts than listed use to which it is being compared.
 - a. Average daily and peak hour trip generation (personal vehicles and heavy trucks);
 - b. Impervious surface;
 - c. Regulated air or water emissions;
 - d. Noise;
 - e. Exterior lighting;
 - f. Dust;
 - g. Odors (including but not limited to odors from storage of solid wastes prior to pickup);
 - h. Potentially hazardous conditions (such as risk of fire or explosion, projectiles leaving the site, etc.);
 - i. Use, storage, or disposal of hazardous materials; and
 - j. Nature and impacts of operation.

4. Effect of Determination.

- a. If the Director finds that an unlisted use is similar to an exempt, permitted, limited, or conditional use, then an application for approval of the unlisted use at a particular location shall be processed with the same restrictions as the listed use that is similar.
- b. If the Director determines that an unlisted use is most similar to a prohibited use, or is not similar to any listed use, then the unlisted use is a prohibited use.

Section 3. Temporary Uses and Accessory Business Use of the Home

A. Purpose and Application of Division

1. **Purpose of Division.** The purpose of this Division is to establish standards for certain temporary uses and business uses of the home.

B. Temporary Use of Recreational Vehicle, or other similar structure as Dwelling Unit

- 1. A recreational vehicle may be temporarily occupied as a dwelling unit during the period in which a dwelling unit is actively being constructed or installed on a subject property, provided that the occupant of the recreational vehicle is the owner of the property upon which the construction is occurring, or the contractor who is constructing the dwelling unit. Said use of the recreational vehicle shall terminate the earlier of:
 - a. 90 days after it is commenced; or
 - b. When the dwelling unit is substantially complete and habitable.
- 2. A recreational vehicle, or other similar structures not intended for permanent living, may be considered single-family detached residences when connected to permanent, reliable infrastructure, including power, water, and either sewer or a permitted individual sewage disposal system.

C. Farm Stands

Farm stands are allowed, provided that they do not take direct access from a state highway or arterial road unless CDOT or the Department of Roads and Bridges confirms that such access may be safely provided, and provided that the subject property is cleaned up and restored after the stand is removed.

D. Fireworks Stands

Fireworks stands are allowed provided that:

- 1. They do not take direct access from a state highway or arterial road unless the Department of Roads and Bridges confirms that such access may be safely provided;
- 2. A fire prevention and emergency response plan is provided and approved by the applicable fire protection district;
- 3. Fire restrictions are not in effect during the period that the fireworks stand is present; and
- 4. The subject property is cleaned up and restored after the stand is removed.

E. Special Events

1. **Generally.** The standards of this section apply to temporary special events that are likely to attract more than 500 people at any one time to a subject property that is not already put to a commercial, community, or hospitality use that would routinely attract large groups of people. Such events may include outdoor entertainment, cultural, religious, or charitable events, as well as flea markets, farmers' markets, craft shows, and comparable events.

2. Approval Standards.

a. Frequency and Duration. No subject property shall host a temporary special event more than 75 days per year (including setup and teardown), and no individual event shall be longer than 30 days.

- b. *Impact on Agriculture or Intensive Agriculture*. The location and nature of the special event shall be such that it will not adversely affect adjacent and nearby agriculture and intensive agriculture uses that involve livestock; or create a material risk of trespass onto or damage to agricultural fields, grazing areas, or livestock pens.
- c. *General Site Requirements*. The event shall be held on a site that is suitable for safely accommodating the expected level of attendance.
- d. *Buildings and Structures*. If existing buildings and structures are used, they must be in a condition that is safe and appropriate for the intended level of use and occupancy.
- e. Access and Circulation.
 - 1) The street from which access is taken must have adequate capacity to serve the temporary special event. The County may require a Traffic Impact Study to evaluate available capacity. A traffic management plan may be required to ensure safe access and safe operation of adjacent roads.
 - 2) Safe on-site vehicular and pedestrian circulation routes shall be identified and unobstructed emergency access shall be provided.

f. Parking.

- 1) The parking area available for the temporary special event shall be sufficient to accommodate the peak demands of the event, assuming four attendees per vehicle.
- Pewer parking spaces may be allowed if the applicant demonstrates that the reduced number is justified based on the nature of the event, the provision of alternative transportation (*e.g.*, buses and vans), or the close association of the event with a permanent use that provides parking for attendees.
- 3) Parking may be provided in remote locations, provided that if parking is provided more than 800 ft. from the boundaries of the temporary special event, an appropriate level of shuttle service is provided between the event and the parking area.
- 4) Truck parking and loading areas shall be provided as necessary to service the event and provide for storage of trucks and trailers that will remain onsite. Trucks shall be routed away from local residential streets.
- g. *Noise*. Noise controls may be required for temporary special events that are expected to generate high levels of noise or to operate after 9:00 p.m.
- h. *Security and Fire Protection*. Adequate security and fire protection shall be provided for the proposed temporary special event. The County may require a fire prevention and emergency response plan that is approved by the applicable fire protection district.
- i. *Sanitation*. Adequate restrooms (portable restrooms are acceptable) shall be provided to serve the event. Trash containers and recycling bins shall be placed in

- j. Cleanup and Restoration.
 - 1) The site of the temporary event and the adjoining right-of-way shall be cleared of all litter and debris from the event, including temporary signage, not more than two days after the last day of the event.
 - 2) If grass parking was utilized, restoration/re-seeding may be required to control dust in impacted areas.
 - 3) The County may require a refundable deposit for site clean-up and restoration.

F. Accessory Business Use of the Home

Accessory business use of the home is allowed as-of-right.

Section 4. Permitted Uses Approval Standards & Process Requirements

A. Applicability of Permitted Use Development Standards

- 1. **Generally.** An application for a permitted use requires issuance of a zoning permit and review of a sketch plan to certify compliance with this Code. The zoning permit and sketch plan shall be approved if the application demonstrates compliance with:
 - a. Chapter 3, Lots, Buildings, and Structures
 - b. Chapter 4, Site Design and Environmental Stewardship
 - c. Chapter 5, Public Facilities, Infrastructure, and Services

2. Application & Process:

- a. Applications for permitted use zoning permit and sketch plan approval shall submit an application in compliance with Chapter 8 *Standardized Application Review Process*.
- b. All applications will be reviewed administratively in accordance with Chapter 9, Section 1, *Approvals and Denials*.
- c. Conditions of Approval. The Director shall issue a zoning permit once verified that the proposed permitted use will be in compliance with the requirements of this Code.

Section 5. Limited Use Approval Standards

A. Applicability of Limited Use Development Standards

1. **Generally.** An application for a limited use requires approval of a zoning permit and sketch plan. The Director may require submission of a site plan if it is determined that additional

information or detail is necessary to review compliance with the requirements of this Code. The zoning permit and sketch or site plan may be approved if the application demonstrates compliance with:

- Chapter 2, Section 5, *Limited Use Approval Standards*, if applicable. a.
- b. Chapter 3, Lots, Buildings, and Structures
- Chapter 4, Site Design and Environmental Stewardship
- d. Chapter 5, Public Facilities, Infrastructure, and Services

2. Application & Process.

- a. Applications for limited use zoning permit and sketch plan approval shall submit an application in compliance with Chapter 8 Standardized Application Review Process.
- b. All applications will be reviewed administratively in accordance with Chapter 9, Section 1, *Appeals and Denials*.
- c. Conditions of Approval. The Director may approve a limited use with conditions to mitigate its impacts in order to ensure continuing compliance with the review applicable standards of this Code.

3. Conversion to a Conditional Use.

a. In the event that a use-specific standard for a Limited Use Permit cannot be met, the use may be processed (at the applicant's option or upon referral by the Director, subject to the exceptions of subsection (B), below) as a Conditional Use. Upon such election, the proposed use shall be processed in accordance with the Conditional Use standards in Chapter 2, Section 6, Conditional Use Approval Standards, and Chapter 9, Section 2, Continuances and Withdrawal. The applicable use-specific standards from this chapter shall be met to the extent practicable, and the Conditional Use Standards in Chapter 2, Section 6, shall be applied to offset the impacts that may result from the inability to fully comply with applicable usespecific standards. Flexibility in reducing setbacks and other standards with conditions of approval is limited for certain uses by subsection (B), below.

B. Use Specific Standards

1. Intensive Agriculture

a. *Definition:* Intensive Agriculture means a group of land uses that involve the raising, care, or feeding livestock, where the number of animals is equivalent to or greater than 50 animal units, and, the animals are stabled, confined, fed and/or maintained a total of 45 days or more in any 12-month period, and, where crops, vegetation, forage growth, or post-harvest residues are not growing, irrigated and sustained in the normal growing season over any portion of the lot or facility. The phrase "intensive agriculture" also includes concentrated aquatic animal production ("CAAP"). The phrase "intensive agriculture" does not encompass (without more) cattle and sheep that are moved between winter and summer pastures, and replacement heifers or breeding bulls on property where other cattle are grazing.

DEFINITION OF INTENSIVE AGRICULTURE (SEE CHAPTER 14 SECTION 2 FOR FULL DEFINITION)

A feeding operation (AFO) means any building or outdoor corral, pen, or other enclosure used to confine animals for the purpose of feeding or care, where no forage is harvested. The total number of animal units (see Chapter 14 Section 2 for definition) determines the applicable criteria and standards

Minor AFO	Intensive AFO	Large CAFO
50-149 animal units	<u>150-999</u> animal units	1000+ animal units

b.

- e.b. *Minimum Lot Area*. The minimum lot area for IAFO and CAFO uses is 35 acres. There is no minimum lot area for MAFO or CAAP uses.
- d.c. Setbacks. Intensive agriculture uses shall be set back as provided in Table 2.d, Setback Standards for Intensive Agriculture. Additional setbacks may be required in order to implement the requirements of subsections (c), (d), and (e), below. If an intensive agriculture application cannot meet the requirements of this subsection, and is processed as a conditional use in accordance with Chapter 2, Section 5 (A.3) Conversion to a Conditional Use, above, setbacks may be reduced, but only within the limits of subsection (h), below.

Table 2.d Setback Standards for Intensive Agriculture						
	Facility Type					
Standard	MAFO	IAFO	CAAP	Large CAFO		
Part A: Setbacks for feedlots, confinement buildings or pens, waste lagoons, and carcass disposal areas						
From Streams and Rivers	200 ft.	200 ft.	200 ft.	200 ft.		
From Irrigation Ditches	100 ft.	100 ft.	100 ft.	100 ft.		
From Community Water Sources	300 ft.	300 ft.	300 ft.	300 ft.		
From Domestic Water Wells	150 ft.	150 ft.	150 ft.	150 ft.		
From Residential Uses	Greater of 150 ft. or 1 ft. / AU	1 ft. / AU (min. 300 ft.)	150 ft.	1,000 ft.		
From Public Schools	2,640 ft.	2,640 ft.	2,640 ft.	5,280 ft.		
Part B: Setbacks for buildings used for confinement of animals, water or wastewater storage tanks, and accessory buildings or structures that are not covered by Part A, above.						
From all property lines 100 ft. 100 ft. 50 ft. ft.						

e.

- £d. Odor Management. An odor management plan is required. Mitigation measures that are set out in the odor management plans shall be conditions of approval of the intensive agriculture use.
 - i. <u>Animal confinement structures, structures or lagoons used to store</u> and/or treat wastewater, solids, or sludges, and areas used to process

4.

- and dispose of carcasses shall be designed to incorporate ventilation, aeration, treatment, and/or filtration technologies to reduce odors and pathogens.
- ii. Building exhaust vents shall include control equipment to prevent emissions of dust and odors to the greatest extent practicable.
- iii. Odor management plans for intensive agriculture shall include:
 - 1. A description of and a map that demonstrates the location of each of the operations and processes at the intensive agriculture operation, including the following:
 - a. Animal confinement structures and open animal feeding operations:
 - b. Manure collection, storage, and treatment systems, including anaerobic process wastewater vessels and impoundments and aerobic impoundments:
 - c. Composting storage sites; and
 - d. Land application equipment and sites.
 - 2. Construction and design plans for odor controls and management practices shall include all necessary and appropriate technology to minimize to the greatest extent practicable off-site odor impacts from all aspects of the intensive agriculture operations, including confinement structures, animal waste, and composting storage sites, and odor and aerosol drift from land application equipment and sites:
 - 3. Operation plans for odor controls and management practices, including plans for the following, if applicable:
 - a. Proper operation and maintenance of the necessary technology or practices to minimize the greatest extent practicable off-site odor impacts;
 - b. Operation of the required equipment in compliance with manufacturer's specifications and recommendations:
 - c. Proper operation and maintenance of covers. technologies and/or practices employed for anaerobic process wastewater vessels and impoundments to capture, recover, incinerate, or otherwise manage odorous gases to minimize, to the greatest extent practicable, the emission of such gases into the atmosphere; and
 - d. Proper operation and maintenance of the necessary

- technology employed for aerobic impoundments to ensure maintenance of aerobic conditions or otherwise to minimize the emission of odorous gases to the greatest extent practicable.
- 4. An animal waste management plan for odor control and management practices necessary to minimize to the greatest extent practicable off-site odor impacts
- 5. All plans and specifications for odor control equipment and management practices included in the odor management plan must conform to common and accepted professional practices.
- 6. <u>Testing, sampling, and analysis requirements appropriate for</u> the intensive agriculture use.
- g.e. Water Quality. A water quality management plan is required for all intensive agriculture uses. Mitigation measures that are set out in the water quality management plan shall be conditions of approval of the intensive agriculture use.
- h.f. Dust Management. A dust control plan is required for all intensive agriculture uses. Mitigation measures that are set out in the dust control plan shall be conditions of approval of the intensive agriculture use.
 - i. The dust control plan shall include all available practical methods that are technologically feasible and economically reasonable and that will reduce, prevent, and control fugitive dust into the atmosphere.
 - ii. For those materials, equipment, services or other resources (such as water for abatement and control purposes), which are likely to be scarce at any given time, an alternative control method must be included in the dust control plan.
 - iii. Where the intensive agriculture use is accessed by an unpaved road or access easement, the County may require that the dust control plan provide for mitigation of dust along the unpaved road or access easement.
- g. *Noise Mitigation*. A noise mitigation plan is required for all intensive agriculture uses. Mitigation measures that are set out in the noise management plan shall be conditions of approval of the intensive agriculture use.
 - i. Noise that is generated by development shall not exceed the thresholds set out in C.R.S. § 25-12-103, Maximum Permissible Noise Levels, except as provided in 25-12-109, Exception - Sport Shooting Ranges - Legislative <u>Declaration – Definitions, or any other specific exceptions created by the</u> State of Colorado after the effective date of this.
 - +ii. Where design is not sufficient to mitigate noise impacts, the applicant shall submit a noise mitigation plan that includes operational limitations to mitigate the noise impacts. Adherence to the noise mitigation plan shall be a condition of approval.
- h. Pest Management. A pest management plan is required for all intensive agriculture uses. Mitigation measures that are set out in the pest management plan shall be conditions of approval of the intensive agriculture use. The pest management plan

shall address the following:

i. The types of pests that may be associated with the proposed land use at a level that requires management;

Draft #2

- ii. The methods, techniques, barriers, biological agents, or chemical agents that will be used to control the identified pests (the "PEST MANAGEMENT PROGRAM"), the anticipated timing of application of chemical or biological agents, and the method of storage of chemical or biological agents; and
- j-iii. The controls that will be used to minimize the impacts of the Pest

 Management Program on nearby property, waterbodies (including but not limited to irrigation ditches and reservoirs), livestock operations, and environmentally sensitive lands.
- <u>I.</u> Truck Routing. A truck routing plan is required for all intensive agriculture uses. Routes and hours of operation that are set out in the truck routing plan shall be conditions of approval of the intensive agriculture use.
 - i. The type or class of vehicles that will be used by the proposed land use:
 - ii. The anticipated frequency of arrival and departures of trucks;
 - iii. The hours of truck traffic;
 - k.iv. A map illustrating the route(s), from a paved County arterial road or State Highway, of all trucks used by the proposed land use.

Lij. Limitations on Modifications.

- i. Setbacks for intensive agriculture uses shall only be modified through a conditional use review process described in Chapter 2, Section 5, *Limited Use Approval Standards*, in accordance with the following limitations:
 - 1. Setbacks to residential uses may be reduced by up to 50 percent; and
 - 2. Setbacks to property lines may be reduced by up to 25 percent, provided that setbacks to schools are not thereby reduced below minimum requirements.
 - 3. In determining whether setback reductions will be allowed, the Board of County Commissioners shall consider the concentration of intensive agriculture facilities in the vicinity, in order to evaluate the cumulative impacts of such uses on the land uses from which spacing is required.

1. Rural Residential Uses

- a. General Requirements.
- 1) Stewardship Areas. If steward areas are required to be identified based on Chapter 4 Site Design and Environmental Stewardship, such stewardship areas shall be managed in accordance with Chapter 4 of this Code. No development of lots, dwelling units, supporting infrastructure, or common areas shall occur in the designated stewardship area.
- 2) *Density*. The total number of rural residential uses <u>for {manufactured home parks and ,multifamily}</u> allowed on a parcel shall be limited to one dwelling

Page 53

unit per minimum acreage allowed by the applicable zone district. The total number of units allowed in the UGA shall be restricted only by the ability to connect to municipal services including water and sewer.

b. *Manufactured Home Park*. In addition to all other applicable standards of this Code, and compliance with Ordinance-Resolution 2006-R-010 regarding Pre-Hud Homes, manufactured home parks shall meet the following standards:

Draft #2

- 1) Perimeter Setbacks and Building Spacing. The minimum setback from the perimeter of the subject property shall be 25 ft. and the minimum spacing between manufactured homes shall be 10 ft.
- 2) *Common Buildings*. Manufactured home parks may include common buildings for administration, assembly, and utility purposes, such as leasing, recreation, storage, and laundry.
- c. *Multifamily*. In addition to all other applicable standards of this Code, multifamily uses shall meet the following standards:
- 1) *Perimeter Setbacks and Building Spacing*. The minimum setback from the perimeter of the subject property shall be 25 ft. and the minimum spacing between multifamily buildings shall be 20 ft.
- 2) *Common Buildings*. Multifamily uses may include common buildings for administration, assembly, and utility purposes, such as leasing, recreation, storage, and laundry.

2. Agricultural Support & Rural Industry Uses

(Reserved)

3. Community Uses

Community land uses shall not be located in wildfire hazard areas.

4. Commercial Uses

- a. *Sexually-Oriented Businesses*. Sexually-oriented businesses are regulated under the authority of C.R.S. 30-15-401(l). In addition to all other applicable standards of this Code, sexually-oriented business uses shall meet the following standards:
- 1) No sexually-oriented business shall be located within 1,000 ft. of a place of assembly, day care, dwelling unit, or school, measured from property line to property line. Setbacks related to Sexually-oriented businesses shall not be modified using the conditional use review process described in Chapter 2, Section 3, Temporary Uses and Accessory Business Use of the Home.
- 2) Access to the use shall be configured to allow for verification of age of customers before entry.
- 3) The interior of the use shall be configured so that there is no visibility of interior activities from outside of the building through windows or doors.

5. Rural Recreation & Hospitality

Delta County Land Use Code

- a. *Indoor Shooting Range.* In addition to all other applicable standards of this Code, indoor shooting range uses shall be:
- 1) Located within a free-standing building;
- 2) Sound-proofed so that the shooting activities are not audible at property lines;
- 3) Designed with closed loop range ventilation systems with HEPA filtration, dedicated to the range and not connected to the general HVAC system for the building;
- 4) Designed to prevent dangers from ricochets, backsplash, and lead dust;
- 5) Designed such that no door or entrance is located forward of the rearmost firing point, unless secured from the inside; and
- 6) Designed such that a red light is installed above all doors giving direct access to the range itself (not the building), with such lights turned on whenever the range is in use.
- b. *Outdoor Shooting Range*. In addition to all other applicable standards of this Code, outdoor shooting ranges shall be:
- 1) Either designed to mitigate noise impacts on residential uses, community uses, and/or livestock operations within 1,000 ft. to a level that does not exceed 70 dBA, or located not less than:
 - i. 1,000 ft. from residential buildings;
 - ii. One mile from the boundaries of a municipality; and
 - iii. Two miles from an airport or airstrip;
- 2) Designed to prevent projectiles from leaving the subject property; (a scaled site plan, elevations, and construction plans must show how all projectiles will be contained within the site);
- 3) Secured to prevent entry into surface danger zone areas;
- Designed according to the most recent version of "Range Design Criteria," promulgated by the U.S. Department of Energy, Office of Health, Safety, and Security; and
- 5) Designed to provide an impervious layer in the area where bullets land to intercept lead leachate and direct it to a monitored pond.
- c. *Racetrack*. In addition to all other applicable standards of this Code, racetrack uses shall meet the following standards:
- 1) The minimum area of the subject property shall be 60 acres;
- 2) The use shall be located not less than:

- i. One-half mile from buildings used for residential purposes, places of assembly, daycares and schools; and
- ii. One mile from the boundaries of a municipality;
- 3) All parts of the track and stands shall be set back:
 - i. 100 ft. from all property lines; and
 - ii. 300 ft. from arterial streets:
- 4) If the use is open to the public, access shall be provided by an arterial road or a local commercial or industrial road.
- d. *Campground.* In addition to all other applicable standards of this Code, campgrounds shall be developed according to the standards for a "Developed" campground as defined in 6 CCR 1010-9, 2.10.d.

Note that 6 CCR 1010-9 is available online at https://www.sos.state.co.us/CCR/GenerateRulePdf.do?ruleVersionId=410&fileName=6 %20CCR%201010-9

- e. *Outdoor Theater.* In addition to all other applicable standards of this Code, outdoor theater uses shall meet the following standards:
- 1) Access shall be taken from a collector or arterial road, or a local commercial or industrial road.
- 2) No outdoor theater shall be located within 100 ft. of property lines.
- 3) Amphitheater stages and drive-in screens shall face away from the nearest residential or livestock uses, and the applicant shall provide evidence that the use will comply with the standards of Chapter 4, Section 7(C), *Noise*.

6. Utilities, Communications, Mining, Energy, Transportation, and Disposal Uses

- a. *Airport*. In addition to all other applicable standards of this Code, airport uses shall meet the following standards:
- Airports. Airports shall provide a master plan for its physical expansion, and a forecast of aviation activity. The master plan and activity forecast may be approved as a component of the site plan and land use approval if it is demonstrated that:
 - i. The subject property is not less than 200 acres in area. Contiguous parcels may be aggregated to achieve the minimum acreage;
 - ii. The proposal is designed to minimize the impact on residential uses by:
 - 01. Minimizing the number of existing residences that are brought within the 55 DNL noise zone; and

- 02. Ensuring that residential uses do not come within the 65 DNL noise zone unless they are subject to an aviation easement that allows inclusion in this zone.
- 2) The proposal does not interfere with the implementation of the County's Comprehensive Plan or three-mile area plan of any municipality within the County; and
- 3) The plan for the airport shall demonstrate compliance with all other applicable federal regulations.
- b. *Airstrips*. In addition to all other applicable standards of this Code, airstrip uses shall meet the following standards:
- 1) Airstrips shall be located on a tract that is at least 80 acres in area;
- 2) Applications for approval of an airstrip shall include a determination by the Federal Aviation Administration (FAA) of "no objection" or "conditional," pursuant to 14 CFR § 157.7, FAA Determinations. If the determination is "conditional," then the applicant shall demonstrate how the conditions will be met; and
- 3) Airstrips shall be spaced not less than 1,500 ft., measured as the shortest distance from the edge of the airstrip to the nearest property line of the use from which spacing is required, from:
 - i. Lots that are developed with dwelling units;
 - ii. Municipal boundaries;
 - iii. Schools, public parks, and child care centers; and
 - iv. Places of assembly.
- c. Helicopter Landing Pad
- d. Salvage Yard. In addition to all other applicable standards of this Code, salvage yard uses shall be located at least 300 ft. away from State highways.
- e. Minerals Extraction/Quarry. In addition to all other applicable standards of this Code, minerals extraction/quarry uses shall meet the following standards:
- 1) The reclamation plan (however titled), if required for an applicable state permit (see, e.g., Rule 3, Mineral Rules and Regulations of the Colorado Mined Land Reclamation Board for the Extraction of Construction Materials; Rule 3, Mineral Rules and Regulations of the Colorado Mined Land Reclamation Board for Hard Rock, Metal, and Designated Mining Operations; and Rule 4, Rules and Regulations of the Colorado Mined Land Reclamation Board Pursuant to the Colorado Surface Coal Mining Reclamation Act) shall provide for reclamation of the subject property for a use that is permissible on the Subject Property under this Code;

- 3) A Dust Control Plan is required (see Chapter 4, Section 7(F), Dust Control); and
- 4) An Operational Hazard Mitigation and Risk Management is required (see Chapter 4, Section 7(J), Operational Hazard Mitigation and Risk Management).
- f. Waste Transfer Station. In addition to all other applicable standards of this Code, waste transfer station uses shall meet the following standards:
- 1) State Review. The County shall request a technical review of the site and facility documents and operation plan from CDPHE pursuant to 6 CCR 1007-2 § 7.1 for all applications for approval of a waste transfer station.
- 2) Setbacks. No building or area in which the unloading, storage, processing, or transfer of wastes or recyclable materials takes place shall be located within 300 ft. of:
 - i. The lot line on which the waste transfer station is located; or
 - ii. Any area of special flood hazard;
 - iii. Any wetland;
 - iv. Any water well;
 - v. Any natural or artificial pond (including a detention or retention pond or facility); natural stream, water way, or water course; or
 - vi. An artificial drainage way or irrigation canal.
- 3) *Minimum Area of Parcel Proposed for Development*. The minimum area of a parcel proposed for development as a waste transfer station is 40 acres.
- 4) Design Requirements.
 - i. Generally. The site shall be designed such that all activities associated with waste transfer, such as tipping, sorting, storage, compaction, transfer, reloading, and related activities are conducted in a fully enclosed building. No outdoor storage of materials or equipment is allowed. Appropriate enclosed office/and plumbed employee restroom facilities must be provided on-site.
 - ii. Mitigation of Hazards to Aircraft Waste transfer stations handling putrescible wastes within 10,000 ft. of any airport runway end used by turbojet aircraft or within 5,000 ft. of any airport runway end used only by piston-type aircraft shall be designed and operated in a manner that will not result in hazards (including bird strike hazards) to aircraft
- 5) On-Site Parking and Roads.

- i. Public streets shall not be utilized at any time for parking, stacking, or storage of employee vehicles, visitor vehicles, or trucks.
- The facility shall be designed with sufficient drive aisles and parking ii. areas to avoid potential conflicts between facility operations by trucks and passenger vehicles (e.g., for drop-off of household wastes), and the use of emergency access easements and fire lanes.
- iii. The road surface design shall be suitable for heavy vehicles and the road base shall be capable of withstanding all expected loads.
- iv. On-site roads shall be passable by loaded collection and transfer vehicles in all weather conditions.
- v. The road system shall be designed to eliminate the need for the backing of truck traffic.
- 6) Capacity. Solid wastes shall not remain at the transfer station for more than 72 hours. Any solid waste that is to be kept overnight at the station shall be stored in an impervious, enclosed structure.
- Unloading and Loading Areas. 7)
 - i. The unloading area shall be adequate in size and design to facilitate efficient unloading from the collection vehicles and the unobstructed movement of vehicles.
 - ii. The unloading and loading pavement areas shall be constructed of concrete or asphalt paving material and equipped with adequate drainage structures and systems.
 - iii. Processing, tipping, sorting, storage, and compaction areas shall be located within an enclosed building.
 - Provisions shall be made for weighing or measuring all solid wastes iv. transferred to the facility.
 - Sufficient internal storage areas shall be provided for incoming solid v. wastes.
- 8) Fencing and Aesthetics. Waste transfer station design shall include an opaque six foot perimeter fence or wall, interrupted only by necessary access and maintenance gates.
- 9) Waste Liquid Collection and Disposal.
 - All waste transfer stations shall be designed and constructed to i. include a collection and disposal system that will prevent liquids contained in waste materials and generated by normal operations, such as wash-out and cleaning of equipment, trucks, and floors ("waste liquids"), from contaminating the soil, surface water, or groundwater.

- ii. Tipping, loading, and unloading areas shall be constructed of impervious material and equipped with drains connected to either:
 - 01. A sanitary sewer system if approved by the utility provider; or
 - 02. A corrosion-resistant holding tank; or
 - 03. An alternative system, if the applicant demonstrates that the alternate design will prevent waste liquids from contaminating the soil, surface water, and groundwater.
- 10) Operational Requirements.
 - i. Waste Acceptance. Only household wastes, commercial and industrial wastes and recyclable materials shall be accepted at any waste transfer station. Unless otherwise collected in accordance with a plan approved by the County, no wastes classified as hazardous in accordance with C.R.S. § 25-15-101 et seq. shall be knowingly accepted. No asbestos wastes shall be knowingly accepted at a waste transfer station facility. The operator shall employ a plan for proper identification, control, and disposal of hazardous and asbestos wastes.
- Overnight Truck Parking. Trucks or vehicles shall not be parked or stored overnight at the waste transfer station unless screened from public rights-of-way. Any vehicle maintenance services shall be a secondary and subordinate use of the site and shall be limited to maintenance of vehicles associated with trash collection and transfer at the waste transfer station. Junked or inoperable vehicles shall not be stored at a waste transfer station.
- 12) *Emergency Access Required*. Emergency access easements and fire lanes shall be maintained at all times in an unobstructed and fully accessible condition.
- 13) Supervision of Facility. The waste transfer station or recycling center shall have an on-site operator on duty at all times that the facility is open. Such operator shall be licensed and/or certified if licensure or certification is required by state law. Suitable security measures and signage shall be provided to limit unauthorized persons from access to the facility when the station is closed.
- 14) *Management Plans*. The following management plans are required pursuant to Chapter 4, Section 7, *Environmental Quality*:
 - i. A pest management plan;
 - ii. An odor management plan;
 - iii. A dust control plan;
 - iv. An operational hazard and risk management plan; and
 - v. A truck routing plan.

- 15) Other Operational Requirements and Prohibitions.
 - No liquids, other than those used to disinfect, to suppress dust, or to absorb or cover odors from the solid waste, shall be added to the solid waste.
 - ii. Open burning is prohibited.
 - iii. Scavenging is prohibited.
- g. *Landfill.* In addition to all other applicable standards of this Code, landfill uses shall meet the following standards:
- Certificate of Designation Required. No landfill shall be developed or operated without a certificate of designation, as required by Title 30, Article 20, Part 1, Solid Wastes Disposal Sites and Facilities, Colorado Revised Statutes.
- 2) State Review.
 - Applications for approval of a disposal facility shall be reviewed by the Colorado Department of Public Health and Environment ("CDPHE") pursuant to Title 30, Article 20, Part 1, Solid Wastes Disposal Sites and Facilities, Colorado Revised Statutes.
 - ii. The report and recommendation of CDPHE are required prior to the processing of the application by the County.
 - iii. In addition to the application of the standards of this Code, no disposal site shall be approved without a recommendation of approval by CDPHE.
 - iv. Technical conditions of approval made by CDPHE shall be incorporated into the certificate of designation.
- 3) General Evaluation Criteria. No certificate of designation shall be issued unless the facility has a recommendation of approval by the CDPHE and the Board of County Commissioners finds that:
 - There is no exclusive site for solid waste disposal (pursuant to 30-20-107, Colorado Revised Statutes) with capacity to serve the County's needs;
 - ii. There is a demonstrated need for the facility to serve the residents and businesses of Delta County;
 - iii. The facility will not frustrate the implementation of the Comprehensive Plan, as amended from time to time;
 - iv. The facility complies with all technical rules promulgated by CDPHE;
 - v. The financial assurances provided pursuant to C.R.S. § 30-20-104.5 are adequate to serve their purposes; and

- 01. The effect that the solid wastes disposal site and facility will have on the surrounding property, considering the types of processing to be used, surrounding property uses and values, and wind and climatic conditions;
- 02. The convenience and accessibility of the landfill site and facility to potential users;
- 03. The ability of the applicant to comply with the health standards and operating procedures provided for in Title 30, Article 20, Part 1, Solid Wastes Disposal Sites and Facilities, Colorado Revised Statutes, and such rules and regulations as may be promulgated by the CDPHE; and
- 04. Recommendations by health departments that have jurisdiction within five miles of the facility.
- 4) *Minimum Area of Subject Property*. The minimum area of the subject property is 100 acres.
- 5) *Minimum Setbacks*. All disposal operations must be set back at least 200 ft. from all property lines.
- 6) Spacing.
 - i. The landfill shall be spaced not less than 1,000 ft., measured from the main entrance to the landfill perimeter to:
 - 01. Residential dwelling units;
 - O2. Parcel boundaries of schools, public parks, and child care centers; and
 - 03. Places of assembly.
 - 04. Landfills that are located within 10,000 ft. of any airport runway end used by turbojet aircraft or within 5,000 ft. of any airport runway end used only by piston-type aircraft shall be designed and operated in a manner that will not result in bird strike hazards to aircraft.
- 7) *Management Plans*. The following management plans are required pursuant to Chapter 4, Section 7, *Environmental Quality*:
 - i. A pest management plan;
 - ii. An odor management plan;
 - iii. A dust control plan;
 - iv. An operational hazard and risk management plan; and
 - v. A truck routing plan.

- i. Areas of special flood hazard;
- ii. Areas of wildfire hazard;
- iii. Areas of geologic hazard; or
- iv. Critical wildlife habitat.
- 9) *Buffering and Screening*. Landfills shall be buffered from surrounding property and public rights-of-way using berms, fences, topography, or landscaping, in order to minimize the visual impacts of the landfill operations from ground-level vantage points.
- h. *Hazardous Waste Landfill*. In addition to all other applicable standards of this Code, hazardous waste landfill uses shall meet the following standards:
- 1) Certificate of Designation Required. No hazardous waste landfill shall be developed or operated without a certificate of designation, as required by Title 25, Article 15, Part 2, Hazardous Waste Disposal Sites, and Colorado Revised Statutes.
- 2) Evaluation Criteria. No certificate of designation shall be issued unless the Board of County Commissioners finds all of the following:
 - i. CDPHE has made a recommendation of approval pursuant to 25-15-202(4) (c) (III), Colorado Revised Statutes.
 - ii. The hazardous waste landfill would not pose a significant threat to the safety of the public, taking into consideration:
 - O1. The density of population of the areas neighboring the subject property;
 - O2. The density of population of the areas adjacent to the delivery roads within a 50 mile radius of the subject property; and
 - 03. The risk of accidents during the transportation of waste to or at the site.
- 3) The applicant has demonstrated a need for the facility by Colorado hazardous waste generators.
- 4) The applicant has documented its financial ability to operate the proposed site.
- 5) The applicant, taking into account its prior performance record, if any, in the treatment, storage, or disposal of hazardous waste, has documented sufficient reliability, expertise, and competency to operate and manage the proposed facility.
- 6) The site conforms to the officially adopted land use plans, policies, regulations, and resolutions of the County.

- 7) Management Plans. The following management plans are required pursuant to Chapter 4, Section 7, *Environmental Quality*:
 - i. A pest management plan;
 - ii. An odor management plan;
 - iii. A dust control plan;
 - iv. An operational hazard and risk management plan; and
 - v. A truck routing plan.
- 8) Limitations on Location. Disposal facilities are not allowed within:
 - i. Areas of special flood hazard;
 - ii. Areas of geologic hazard; or
 - iii. Critical wildlife habitat.

Section 6. Conditional Use Approval Standards

A. Applicable Standards.

- 1. **Generally.** An application for conditional use requires approval of a conditional use permit and a site plan. The conditional use permit and site plan may be approved if the application demonstrates compliance with:
 - a. Chapter 2, Section 5(A) *Applicability of Limited Use Development Standards,* if applicable;
 - b. Chapter 3, Lots, Buildings, and Structures;
 - c. Chapter 4, Site Design and Environmental Stewardship;
 - d. Chapter 5, Public Facilities, Infrastructure, and Services;
 - e. That the proposed conditional use in its proposed location will not tend to frustrate the implementation of:
 - 1) The Comprehensive Plan;
 - 2) Any special area plans adopted by the County; or
 - 3) If the subject property is located within the UGA zoning district, the comprehensive plan or any special area plan adopted by the impacted municipality;
 - f. The location, size, design and operating characteristics of the proposed conditional use are such that the use will not create significant impacts on irrigation facilities, sensitive lands, or nearby agricultural operations;
 - g. The design, operation, location, and buffering of the use appropriately mitigates its impacts with regard to:
 - 1) Risks associated with the use and storage of hazardous materials; or

- 2) Potentially hazardous conditions, such as projectiles leaving the subject property; and
- 3) Odors, dust, lighting, vibration, and noise.

B. Application & Process

- 1. **Applications.** A site plan and development agreement plan approval shall submit an application in compliance with Chapter 8 *Review Process*.
 - <u>2.a.</u> All applications will be reviewed in accordance with Chapter 9 *Approvals and Denials*.
 - 3.b. An application for a conditional use permit may be approved if it demonstrates compliance with the standards of this Code.
- 4-2. **Conditions of approval.** The BOCC may approve a conditional use with conditions to mitigate its impacts, and/or in order to ensure continuing compliance with the review standards identified in subsection (A), above.

Section 1. Lot Dimensions by Zoning District

A. Lot Dimensions

1. **Generally.** The minimum lot area, lot width, and lot frontage by zoning district is set out in Table 3.a, *Lot Dimensions*.

TABLE 3.a LOT DIMENSIONS					
	Zoning District				
Standard	A35	A20	A5	RI/RC	UGA
Lot Size	35 ac.	20 ac.	5 ac.	2.0 ac.	7,500 sf. ¹
Lot Width	600 ft.	450 ft.	200 ft.	150 ft.	75 ft. ¹
Lot Frontage	75 ft.	75 ft.	75 ft.	75 ft.	30 ft.
TABLE NOTE:					

2. **Existing Lots.** The standards of this apply to lots created after the effective date of this Code. Lots that were lawfully created prior to the effective date shall be considered "conforming" to the requirements of this Code regardless of their zoning designation or dimensions.

¹ Applies to residential uses. Nonresidential uses shall meet the standards of the RC zoning district.

- 3. **Variations to Lot Size.** The County may approve the creation of new lots that do not conform to the requirements of Table 3.a, *Lot Dimensions*, provided that:
 - a. The subdivision conforms to all other requirements of this Code;
 - b. The new lots have at least the minimum dimensions set out in the standards for the UGA zoning district;
 - c. The size and configuration of the new lot minimizes disturbance or development of irrigated agricultural portions of a property, and does not interfere with wildlife habitat.
 - d. The final plat is annotated such that no further subdivision of either lot created by this subsection is allowed.

B. Bulk Standards

- 1. **Generally.** All principal buildings, accessory buildings, and accessory structures (except as specifically provided in Chapter 3, Section 3, *Other Improvements*) shall meet the standards of this.
- 2. **Setbacks.** All buildings and structures shall be setback 25 ft. from all roadways, and 15 ft. from all other property boundaries.

3. **Height.** There is no maximum height limitation. However, the height of buildings or structures may be limited as a result of the standards in Chapter 4, Section 5, *Agricultural, Natural, or Cultural Resources*; and Chapter 4, section 6, *Geologic and Wildfire Hazards*.

Section 2. Accessory Residential Uses

A. Purpose and Application of Division

1. **Purpose.** The purpose of this Division is to set standards for the development of accessory residential uses, including additional residences on a lot, and seasonal farmworker housing, in order to ensure that adequate services are provided, and that proper permits or taps for water and wastewater disposal are secured.

2. Application of Division.

- a. Chapter 3, Section 2(B), *Additional Residences or Communal Living*, provides standards for the development of more than one single-family dwelling unit on a lot.
- b. Chapter 3, Section 2(C), *Seasonal Farmworker Housing*, provides standards for the development of housing for seasonal use by farmworkers.

B. Additional Residences or Communal Living

1. Generally.

- a. In general, one residence is allowed per lot. Additional residences may be constructed, placed, or installed on a lot in accordance with the provisions and limitations of this. The number of additional residences is not specifically limited, but adequate water, sewer, power, fire protection, and access must be provided for each unit in accordance with the standards of this Code and other applicable law.
- b. A subject property that is developed with additional residences may also include accessory buildings that are not used as dwelling units (*e.g.*, common buildings, storage buildings, barns, stables, etc.).
- c. This allows for additional residences that are intended for permanent occupancy; however, such additional residences may also be used for seasonal housing, including seasonal farmworker housing. Additional residences that are used as temporary residential uses may be subject to Chapter 2, Section 3(B), *Temporary Uses of Recreational Vehicle, or other similar structure as Dwelling Unit.*

2. Site Design and Utilities.

- a. Although subdivision is not required, additional residences shall be accessed, located, spaced, oriented, and served by utilities such that the subject property could be subdivided into a standard subdivision or a cluster subdivision in the future. See Chapter 4, Site Design and Environmental Stewardship, for applicable design standards.
- b. Construction or installation of net new dwelling units requires compliance with Chapter 5, *Public Facilities, Infrastructure, and Services*, as applicable.

- c. Design according to the standards referenced in this subsection (2) shall not create a vested right to future subdivision. Future subdivision will be evaluated based on the standards in place on the date of application for the subdivision.
- 3. **Traffic Impacts.** If a subject property is proposed to include more than three net new dwelling units, a traffic impact study is required. *See* Chapter 5, Section 1, *Traffic Impacts*.

C. Seasonal Farmworker Housing

- 1. Seasonal farmworker housing may be constructed, placed, or installed on a lot, provided that:
 - a. The principal use of the lot (or a larger area of commonly-owned property within which the lot is integrated) is agriculture or intensive agriculture; and
 - b. The format for the seasonal farmworker housing is allowed in the zoning district in which the farm is located (*e.g.*, manufactured home park, multiple-family, or campground); and
 - c. The seasonal farmworker housing meets all of the applicable standards of this Code, based on its format and the zoning district in which the subject property is located:
 - 1) Additional residences or communal living (see Chapter 3, Section 2 (B), *Additional Residences or Communal Living*);
 - 2) Manufactured home parks (see Chapter 2, Sections 5 (B), *Use Specific Standards*);
 - 3) Multiple-family housing (see Chapter 2, Section 5 (B), *Use Specific Standards*);
 - 4) Campgrounds (see Chapter 2, Section 6 (B) *Application and Process*); provided that farmworker housing that will be occupied for periods of 30 days or more is in the format of a recreational vehicle, tiny home, cabin, yurt or mobile home. Tents and teepees shall not be occupied as farmworker housing for periods longer than 30 days.

Section 3. Other Improvements

(Reserved)

Chapter 4. SITE DESIGN AND ENVIRONMENTAL STEWARDSHIP

Section 1. Site Layout

A. Purpose and Application of Division

- 1. **Generally.** Development shall be designed as set out in this chapter, as applicable to the type of development that is proposed. The principal objective of this Division is to ensure that the various elements of proposed development are appropriately configured.
 - a. **Application of Division.** This Division applies to development for which a sketch plan, site plan, preliminary plat, or final plat is required.
 - b. **Designation of Stewardship Areas.** All sketch plans, site plans, preliminary plats, and final plats shall designate "stewardship" areas to comply with the requirements of this Code and specifically Chapter 4 Site Design and Environmental Stewardship.
 - c. **Stewardship areas.** Stewardship areas are those areas that are designated to protect irrigated agriculture, irrigation infrastructure, passive outdoor recreation activities, open space, wildlife, or environmental resources from development or disturbance. Grading, wells, fencing, retaining walls, landscaping, vegetation removal or disturbance, and other activities or construction that are consistent with such stewardship (e.g., thinning of vegetation for wildfire mitigation, irrigation infrastructure, habitat or wildlife migration corridor mitigation or restoration, weed control or invasive species control, nature trails, etc.) are allowed in stewardship areas subject to the standards of this Code.

B. General Design Objectives

- 1. **Generally.** The design objectives of this are intended to result in plans for development or redevelopment that reflect high quality design, but not to require a reduction of development potential to less than is allowed by this Code.
- 2. **Application.** These objectives are to be applied to new development to the extent that:
 - a. They do not directly conflict with the other requirements of this Code;
 - b. They do not result in conditions of approval that prevent a permitted use of a subject property that complies with the other standards of this Code; and
 - c. They are used in ways that ensure development is done in a manner that takes into account the unique natural features of a site, as well as its available or required infrastructure and services.
- 3. **Design Objectives.** The design of new development shall:
 - a. Coordinate with surrounding property with regard to the alignment of road rightsof-way, utility and drainage easements, open space, and wildlife habitat conservation; and minimize interference with existing access to adjacent and nearby

- properties, unless new and improved access is provided by the proposed development;
- b. Minimize impacts to surface and subsurface water quality from runoff, erosion, or discharge of pollutants;
- c. Protect and enhance natural and historic resources through incorporation of natural topographic and geologic features and historic, archaeological, and/or natural resources in ways that are consistent with their preservation or stewardship;
- d. Avoid impervious cover over, or erosion of, prime agricultural soils and sensitive lands; and
- e. Implement master street plans, as applicable.

C. Standard Subdivision Design Standards

- 1. **Generally.** Development areas shall be divided into blocks, lots, tracts, and/or roads, as appropriate to the subdivision. The boundaries of development areas shall be clearly indicated on the preliminary and final plat.
- 2. **Blocks.** Subdivision block lengths and widths shall be suitable for the uses or lot sizes that are contemplated, and shall be adequate for requirements pertaining to minimum lot areas and setbacks.

Lots.

- a. Dimensions and Geometry.
 - 1) The lot area, width, depth, shape, and orientation shall be sufficient and appropriate for the type of development and use that is contemplated, and shall facilitate buildings with sufficient access, emergency access, setbacks, open space, on-site parking, privacy, and view.
 - 2) Lot area shall meet the minimum requirements of the underlying zoning district. See Chapter 3, Section 1, *Lot Dimensions by Zoning District*.
 - A flag lot configuration shall be avoided when possible. The minimum width of a flag lot appendage shall be 30 ft. The access along the "flagpole" shall be graded, 20 ft. wide, clear of all encumbrances, and drained in order to provide adequate emergency access to the property.
- b. *Access*. If new residential lots are smaller than five acres, direct access to a county road is not allowed unless there is no feasible alternative access.
- c. Arrangement of Lots.
 - 1) No single lot shall be divided by a municipal or county boundary line.
 - 2) No lot shall be divided by a road, alley, driveway, or other lot.
 - 3) Corner lots shall accommodate the required building setback for both street frontages.

d. *Tracts*. Stewardship areas, private roads (if present), and commonly-owned recreation or open space areas that are located within the development area shall be located in tracts.

D. Clustered Subdivision Design Standards

1. **Generally.** Clustered subdivisions can generally allow for smaller lot configuration and may allow for more lots than the minimum allowed by zoning in exchange for layout of clustered lots that are designed to protect significant agricultural, natural, scenic, or archaeological resources on the subject property and, if possible, to avoid natural hazards (including flood hazards, wildfire hazards, and geologic hazards).

2. Design Objectives.

- a. Clustered subdivisions shall have a defined stewardship objective or combination of objectives based on either:
 - 1) Protecting identified priority resources (*e.g.*, forest stewardship, water quality preservation and enhancement, wildlife, etc.); or
 - 2) Protecting irrigated agricultural lands with a mechanism that ensures irrigation will continue;
 - 3) Providing a large common open space amenity.
- b. Stewardship areas shall be interconnected within the subject property and to comparable resources on adjacent properties, where such integration is practical and tends to enhance the resource value of the stewardship areas.

3. Lots.

- a. Dimensions and Geometry.
 - 1) The lot area, width, depth, shape, and orientation shall be sufficient and appropriate for the type of development and use that is contemplated, and shall facilitate buildings with sufficient access, emergency access, setbacks, open space, on-site parking, privacy, and view.
 - 2) Lot area may meet the minimum requirements of the underlying zoning district, or may be altered in accordance with Chapter 3, Section 1, *Lot Dimensions by Zoning District*.
 - A flag lot configuration shall be avoided when possible. The minimum width of a flag lot appendage shall be 30 ft. The access along the "flagpole" shall be graded, 20 ft. wide, clear of all encumbrances, and drained in order to provide adequate emergency access to the property.
- 4. **Design Approach.** The approach to designing a clustered subdivision shall follow a four-step process that emphasizes the protection of irrigated agriculture, natural resources and meaningful open space:

- a. Stewardship areas shall be identified and mapped (*see* Chapter 4, Section 5, *Agricultural, Natural, and Cultural Resources* and Chapter 4, Section 6, *Geologic and Wildfire Hazards*). Stewardship areas shall be designated as tracts.
- b. All other areas outside of stewardship areas are developable. Development areas shall be located to (in descending order of priority):
 - 1) Avoid flood hazards and geologic hazards;
 - 2) Avoid or reduce wildfire hazards;
 - 3) Avoid irrigated agricultural land;
 - 4) Avoid impacts to critical wildlife habitat, calving areas, winter range, and wildlife corridors;
 - 5) Minimize the impacts of clearing and grading on riparian areas, steep slopes, wetlands, and woodlands;
 - 6) Minimize the visual impact of the cluster subdivision on the landscape;
 - 7) Provide contiguity of common open space, stewardship areas, and, if present, agricultural lands (on-site and, where possible, off-site);
 - 8) Preserve the open sky backdrop above ridgelines, as viewed from public roads within one-quarter mile of the subject property; and
 - 9) Provide open space and scenic views for the principal buildings in the clustered subdivision.
- c. The road system shall be designed to allow safe and efficient movement through the subdivision, and to adjacent property as appropriate. The road system shall avoid impacts to the stewardship areas to the maximum feasible extent.
- d. Lot lines and lot areas shall be established to provide for the most appropriate conservation of the stewardship areas, and to optimize the design priorities set out in subsection (2), above.
- 5. **Long-Term Maintenance.** Financial surety or other mechanism for long-term maintenance of stewardship areas shall be provided.

E. Use of Stewardship Areas

- 1. **Generally.** Stewardship areas may be used for ecological, agricultural, recreational, utility (underground and overhead lines), drainage (*e.g.*, ponds, pipelines, swales, ditches, and related infrastructure), and access purposes (*e.g.*, trails, maintenance access, or general access if no other feasible alternative exists) that are consistent with the stewardship objectives for the area.
- 2. **Annotations.** Limitations on the use of or development activities within stewardship areas shall be set forth using annotations on the preliminary plat, final plat, site plan, or sketch plan, or by cross-reference to recorded covenants, deed restrictions, or conservation easements.

Section 2. Roads, Access, and Circulation

A. Purpose and Application of Division

- 1. **Generally.** Development shall be designed as set out in this Division (and this Chapter 4), as applicable to the type of development that is proposed. The principal objective of this Division is to ensure that the roads, access points, and internal circulation systems of a development are appropriately designed to promote public health and safety, mobility, and the efficient use of land.
- 2. **Application of Division.** This Division applies to development for which a sketch plan, site plan, preliminary plat, or final plat is required.

B. Access to State Highway System Required

- 1. **Generally.** No person may submit an application for preliminary or final plat approval unless the plat provides, pursuant to C.R.S. § 43-2-147, that all lots and parcels created by the subdivision will have access to the state highway system in conformance with the state highway access code. *See* C.R.S. § 30-28-133.1.
- 2. **Access Permits.** All connections to County Roads, State Highways, or Federal Highways shall be authorized by an access permit issued by the entity that controls access to the road or highway. A copy of the access permit is a prerequisite to sketch plan, site plan, or final plat approval.

C. Circulation Objectives

1. Internal Circulation.

- a. *Interconnection*. Circulation systems (roads and driveways) within a subject property shall be interconnected.
- b. *Alternate Routes of Travel*. If proposed development includes more than one road or more than 100 parking spaces, then the internal circulation system shall be designed such that alternative travel routes are provided through the development.

2. Private Access.

- a. Relationship to Overall Site Design. Access to parking areas shall be designed and constructed to facilitate the flow of traffic, provide maximum safety of traffic ingress and egress, and safety for traffic on the subject property.
- b. *Number of Access Points*. In general, the number of access points to a subject property shall be limited to the minimum number that:
 - 1) Will allow the property to accommodate the traffic to be anticipated;
 - Will allow for access by emergency services, or for evacuation of the subject property in the event of a fire or flood hazard, if the risk of such hazards is elevated due to the location of the subject property.

- c. *Location of Access Points*. Access points to individual properties shall not be located closer than 15 ft. to an interior side lot line, except that a common access to two adjoining properties may be provided at the shared lot line. Access points shall be located and configured such that normal maintenance, including dust control and snow removal, will not damage livestock or boundary fences.
- d. *Further Restrictions*. Additional restrictions on access to State and County roads may be imposed by the Delta County Roadway Design and Construction Standards and Colorado Department of Transportation rules.

3. Shared Driveway Access to Individual Lots.

- a. Shared driveways that provide access to individual lots are allowed. Shared driveways that are anticipated at the time of final plat shall be shown on the final plat.
- b. *Location and Width; Exceptions*. Such driveways shall be located on the lot line between the two lots, and the minimum width of the access easement shall be 60 ft. The Director may authorize exceptions to these requirements if topography or other practical considerations justify the exceptions and equivalent access is provided.

4. Subdivision Road Network Configuration.

- a. Proposed major subdivisions shall connect to existing and planned roads where necessary to complete planned road networks, and, as applicable, allow for the implementation of the major street plan of a municipality within its extraterritorial jurisdiction to implement such plan (its "three-mile planning area").
- b. Where feasible, roads shall be aligned and configured to:
 - 1) Avoid and minimize impacts to hillsides and sensitive lands;
 - 2) Enhance the scenic value of development; and
 - 3) Ensure that normal maintenance, including dust control and snow removal, will not damage livestock or boundary fences on adjoining properties.
- c. At least two points of connection to existing roads (different roads if practicable) shall be provided in proposed major subdivisions that:
 - 1) Include more than eight lots; or
 - 2) Include more than four lots and are located within a wildfire hazard area.

D. Right-of-Way Dedication Requirements

1. **Generally.** Right-of-way shall be sized and located to accommodate roads, sidewalks, and trails in accordance with the Delta County Roadway Design and Construction Standards (see Chapter 4, Section 2 (E), Engineering Standards and Cross-sections). Where required right-of-way within and along the perimeter of a subject property are not present, or where existing right-of-way is not adequate, right-of-way shall be dedicated in conformance with this Code and the Delta County Roadway Design and Construction Standards.

2. Off-Site Right-of-Way.

- a. Where a traffic study concludes that additional right-of-way is necessary to bring an existing road into conformance with the Delta County Roadway Design and Construction Standards in order to mitigate traffic impacts, the applicant shall acquire the necessary right-of-way prior to approval of a final plat or site plan.
- b. As an alternative to the acquisition of right-of-way by the applicant, the applicant may request the County's participation in the right-of-way acquisition, either through purchase or condemnation.
 - 1) County participation in the acquisition or condemnation of right-of-way, including the manner and timing of such acquisition, shall be the sole discretion of the Board of County Commissioners.
 - 2) If the County participates, the applicant will be required to reimburse the County for all costs associated with the acquisition, including, but not limited to, appraisals, purchase price, consultant and legal fees, and project administration.
- 3. **Improvements.** All new roads within a subdivision and new roads along the perimeter of a subdivision shall meet the applicable requirements of the Delta County Roadway Design and Construction Standards.

E. Engineering Standards and Cross-sections

- 1. **Generally.** Roads, driveways, drainage, and access points shall be designed and constructed in accordance with the Delta County Roadway Design and Construction Standards, as may be amended from time to time.
- 2. **Paving.** Roads within and along the perimeter of a new subdivision shall be paved if:
 - a. The boundary of the subdivision is located within the UGA zoning district;
 - b. The boundary of the subdivision is located within one-half mile of the boundaries of a municipality at the time of the final plat application;
 - c. The subdivision creates more than six new buildable lots; or
 - d. The subdivision creates six or fewer buildable lots, but paving is warranted by a required dust control plan; grading, erosion, and sediment control plan; need for all-season emergency access; or other extraordinary circumstances.

F. Road Naming

1. **Generally.** In cases where a subdivision will be accessed from a County Road or a State Highway, and will serve more than three lots and/or dwelling units, the road shall be assigned a road name from the County road grid system, and the lots shall be addressed accordingly.

2. **Selection of Road Name.** All new road names shall be approved by the Director of GIS. New roads shall be named in a manner that is consistent with the County's road grid system and the ROAD NAMING GUIDELINES FOR DELTA COUNTY, as may be amended from time to time.

G. Site-Specific Determinations

- 1. **Generally.** Parking requirements shall be established by a site-specific determination pursuant to this, if:
 - a. The use is listed in Table 4.a, Parking Ratio Guidelines and Surfacing Standards, and there is "No Guideline" in the parking ratio column;
 - b. The use is not listed in Table 4.a, Parking Ratio Guidelines and Surfacing Standards at all, but is allowed pursuant to Chapter 2, Section 2 (D), Uses That Are Not Listed; or
 - c. The use is otherwise subject to a specific parking ratio guideline, but due to the nature of the operations and/or location of the proposed use, the applicant seeks a reduction from the guideline.

2. Site-Specific Determination Requirements.

- a. A site-specific determination for a limited or conditional use shall be conducted by a qualified transportation planner or traffic engineer at the applicant's expense. The Director shall develop and maintain a list of qualifications and/or certifications that are acceptable to the City for this purpose.
- b. A site-specific determination for a permitted use may be conducted by the applicant or any third party, provided that the information is accurate and the calculations and projections are based on sound methodologies.
- The special study shall provide:
 - 1) A parking analysis of at least two functionally comparable similar uses.
 - 2) Documentation regarding the comparability of the referenced uses, including: name, function, location, gross floor area, parking availability, and access to transportation network.

3. Approval of Site-Specific Determination.

- The County may rely upon the site-specific determination or may request additional information or analysis, including, but not limited to: alternative or new data points, or consideration of additional or alternative factors related to comparability or peak demand, as supported by sound engineering principles.
- b. As a condition of approval of a site-specific determination, the County may require that land be reserved for additional parking if there is a reasonable probability the use could change, resulting in a higher demand for parking. Such additional land shall be located within the development area of the subject property, and shall be accessible from the area that is improved for parking.

Section 3. Parking

A. Purpose and Application of Division

- 1. **Purpose.** The purpose of this division is to ensure that:
 - a. Adequate motor vehicle parking areas are provided outside of road right-of-way for uses that are approved pursuant to this Code, in order to prevent obstruction of road right-of-way, traffic backups, and overflow parking onto adjacent and nearby private property; and
 - Appropriate parking areas and accessible routes will be provided for persons with disabilities when parking lots or structures are developed, expanded, or reconfigured.

2. Application.

- a. An applicant may demonstrate that adequate parking is provided in two ways:
 - 1) The applicant may demonstrate that the proposed development meets the applicable guideline from 4.a, *Parking Ratio Guidelines and surfacing standards*; or
 - 2) The applicant may demonstrate that the proposed development includes adequate parking based on a site-specific determination as provided in Chapter 4, Section 2 (G), Site-Specific Determinations.
- b. The design and construction of parking lots is subject to the standards set out in Chapter 4, Section 3(C), *Parking Area Surfacing* (which cross-references Table 4.a, *Parking Ratio Guidelines and Surfacing Standards*) and Chapter 4, Section 3(D), *Parking Area Design and Location*.

B. Parking Ratio Guidelines

1. **Generally.** Parking in accordance with the guidelines set out in Table 4.a, *Parking Ratio Guidelines and Surfacing Standards*, shall be considered to be adequate for the purposes of this Code. Alternative parking ratios may be approved for any land use pursuant to 4.b, *Site-Specific Determinations*.

TABLE 4.a Parking Ratio Guidelines and Surfacing Standards				
Land Use Category / Land Use	Parking Ratio			
Agriculture Land Use Category				
Agriculture, Silviculture, Viticulture	None ²			
Intensive Agriculture Land Use Category				
Minor Animal Feeding Operation ("MAFO")	No Guideline ³			
Intense Animal Feeding Operation ("IAFO")	No Guideline			
Concentrated Aquatic Animal Production ("CAAP")	No Guideline			

Concentrated Animal Feeding Operations (Large	No Guideline
"CAFO")	No Guideillie
Rural Residential Land Use Category	
Single Family Detached	2 sp. / d.u.
Duplex or Triplex	2 sp. / d.u.
Manufactured Home Park	1.5 sp. / d.u.
Multifamily (4+ dwelling units)	1.5 sp. / d.u.
Assisted Living, Congregate Care, or Nursing Home	1 sp. / 4 beds
Agricultural Support and Rural Industries Land Use Catego	ry
Farm Supply / Feed and Seed	1 sp. / 600 sf. GFA
Automobile Fueling or Service Station	1 sp. / 2 fueling or charging stations + 1 sp. / service bay
Kennel	1 sp. / 1,000 sf. GFA
Rural Light Industry with Retail	1 sp. / 600 sf. GFA
Rural Light Industry without Retail	1 sp. / 1,000 sf. GFA
Rural Medium Industry (e.g., hemp processing, slaughterhouse, meat processing, sawmill)	1 sp. / 1,000 sf. GFA
Rural Heavy Industry (e.g., explosives, rock crushing, tannery)	No Guideline
Veterinary Hospital or Clinic	1 sp. / 600 sf. GFA
Oil and Gas Support Services	No Guideline
Community Land Use Category	
Place of Assembly (e.g., churches, grange halls, etc.)	Greater of 1 sp. / 100 sf. in the principal assembly area or 3 sp. / 1,000 sf. GFA
Schools and Child Care Centers	No Guideline
Cemetery	1 sp. / acre; but If cemetery includes internal roads and grave sites are set back 10 ft. from roads, formal parking is not required
Commercial Land Use Category	
Retail Sales and Services (also includes banks, real estate, etc.)	3 sp. / 1,000 sf. GFA
Office	1 sp. / 500 sf. GFA
Restaurant	1 sp. / 250 sf. GFA
Sexually-Oriented Business	3 sp. / 1,000 sf. GFA
Rural Recreation and Hospitality Category	
Bed and Breakfast	1 sp. / rentable room
Guest Ranch	1 sp. / rentable room or cabin
Inn or Lodge	1 sp. / rentable room
Overnight Accommodations	1 sp. / rentable room
Resort or Conference Center Hotel	1 sp. / rentable room

Equestrian Facilities (training, arenas, horse boarding, etc.)	If arena, then 3 sp. / arena + 1 sp. / 10 lf. of bleachers; if no arena, then 1 sp. / 4 stables		
Outdoor Shooting Range	1 sp. / 2 stations		
Indoor Shooting Range	1 sp. / 2 stations		
Racetrack	No Guideline		
Paintball Course	2 sp. / acre		
Hunting, Fishing, or Watersports Club	No Guideline		
Campground	1 sp. / campsite		
Parks, Passive Recreation, Open Space, or Golf Course	No Guideline		
Other Active Outdoor Recreation	No Guideline		
Theater	Greater of 1 sp. / 100 sf. in theaters or 3 sp. / 1,000 sf. GFA		
Outdoor Theater	No Guideline		
Utilities, Communications, Mining, Energy, Transportation,	, and Disposal Category		
Water or Wastewater Treatment Plant	1 sp. / employee on maximum shift		
Wireless Communications Facility	None		
Renewable Energy Facility	None		
Truck Stop / Truck Wash	1 sp. / 2 fueling or charging stations + 1 sp. / service or wash bay		
Airport or Airstrip	No Guideline		
Salvage Yard	1 sp. / acre		
Minerals Extraction / Quarry	Special Study		
Oil and Gas Extraction	None		
Waste Transfer Station	3 sp. / 2 employees on maximum shift		
Landfill	3 sp. / 2 employees on maximum shift		
Hazardous Waste Landfill	3 sp. / 2 employees on maximum shift		

TABLE NOTES:

2. Parking Spaces.

a. Parking spaces do not have to be striped, except as required pursuant to subsection (C), below. However, the applicant shall demonstrate that the parking area will accommodate the required number of parking spaces (per guidelines above or per Chapter 4, Section 2(G), Site Specific Determinations, by showing that parking areas could, if striped, accommodate required parking with the dimensions set out in Table 4.b, Parking Dimensions, using a 90-degree configuration.

¹ Details of the surface requirements are set out in Chapter 4, Section 3(C), *Parking Area Surfacing*.

² Where the table provides a parking ratio of "None," no parking areas are required.

³ Where the table provides a parking ratio of "No Guideline," the applicant shall propose a minimum parking requirement and provide adequate evidence that such minimum parking requirement will be sufficient to meet the purposes of this Division as expressed in Chapter 4, Section 3(A), *Purpose and Application of Division*. *See* Chapter 4, Section 2(G), *Site-Specific Determinations*.

- b. If configurations other than 90 degrees are required, markers, rail ties, parking stops, or similar materials shall be placed to indicate the parking angles and aisle widths.
- 3. **Accessible Parking Spaces.** Accessible parking spaces shall be provided as set out in the most current revision of the ADA Standards for Accessible Design ("ADAAG"), 208, as may be amended or re-titled from time to time. Such spaces are counted towards (and not in addition to) parking requirements.
- 4. **Residential Parking Spaces.** Parking spaces for residential uses, except multifamily buildings with more than four units per building, may be located on driveways or gravel pads. Where access is provided from a collector or higher-order road directly to a driveway, parking shall be configured so that vehicles do not back out onto the road.

C. Parking Area Surfacing

The County may require a dust control plan, which may include requirements for anti-tracking improvements or hard surfacing of parking as appropriate to the type of development, and to prevent impacts on nearby agricultural and livestock operations.

D. Parking Area Design and Location

- 1. **Generally.** The design and location of parking areas shall be in accordance with this.
- 2. **Location.** Parking spaces and drive aisles for all uses except single-family detached and uses in the agriculture land use category shall be set back at least 10 ft. from property lines except at points of access to the subject property.
- 3. **Design.** Parking areas shall be designed to allow for safe circulation. Terminal ends of parking areas shall provide adequate room for vehicle turn-around.

4. Accessibility.

- a. The design and location of accessible parking spaces shall be as required by the current revision of the ADA Standards for Accessible Design, 502 ("ADA 502"), as may be amended or re-titled from time to time;
- b. Accessible routes to and from accessible parking spaces shall be provided as required by ADA 502, at the time the parking spaces are striped; and

c. Accessible routes shall be graded according to the standards of ADA 502, at the time the parking lot is developed or any time it is re-graded.

Section 4. Utilities

A. Purpose and Application of Division

1. **Purpose of Division.** The purpose of this Division is to ensure that proposed development is served with adequate and appropriate utilities, and that utilities are installed in appropriate locations to allow for efficient access and maintenance.

B. Availability of Utilities

Where a land use or subdivision requires electric or natural gas utilities, the applicant shall provide evidence of the availability and adequacy of such utilities. A letter of agreement between the applicant and utility serving the subject property shall be sufficient to establish that electric or, as applicable, natural gas service is available and adequate.

C. Utility Connections Required

- 1. **Generally.** The County finds that the public health, safety, and welfare is protected and advanced by a safe, reliable, and sustainable water supply and safe and effective treatment of effluent.
- 2. **Special District Water Providers.** If a subject property is located within the boundaries of a special district that provides water and/or sewer service, the subject property shall connect to the water and/or sewer lines of the District as a condition of development approval if the District has available capacity and has notified the applicant that such connection is required pursuant to the Special District Act (C.R.S. § 32-1-101, *et seq.*)
- 3. **Other Water Providers.** If the subject property can feasibly be served water by an existing water company, or municipality the subject property shall connect to the water lines of the existing water company or municipality as a condition of development approval if the water company or municipality has available capacity and has notified the applicant that such connection is feasible.

D. Location of Utilities

- 1. **Generally.** All utilities shall follow road and driveway corridors where possible. All new utilities (except electrical transmission lines) shall be installed underground, unless the undergrounding of the lines would require significant blasts to clear masses of outcrops or rock formations, or such installation is otherwise technically impracticable. Utility locations shall be in accordance with the requirements of the Delta County Roadway Design and Construction Standards.
- 2. **Installation Standards.** Utilities in and along roadway corridors shall be installed in accordance with Delta County Roadway Design and Construction Standards § 4.10, *Utility Installation Standards*.

3. **Alternative Locations.** The Director, in consultation with the County Engineer, may approve alternatives to the requirements of subsection (D), above, with good cause shown.

E. Utility Easements

Easements for the placement of, installation of and/or access to public or private utilities and drainage facilities and irrigation ditches and systems shall be shown on the final plat and dedicated to the appropriate entity. The width of the easement shall be provided as required by the utility companies. Wherever practical, utility easements shall be located within or along road right-of-way lines.

F. Installation of Utilities

The lines for domestic water, public sanitary sewer, and electrical power are required to be extended to the lot line of each new lot prior to the signing of the final plat by the Chair of the Board of County Commissioners.

Section 5. Agricultural, Natural, and Cultural Resources

A. Purpose and Application of Division

1. **Purpose.** The purpose of this Division is to ensure that areas with significant natural or cultural resources, wildlife use, or irrigation system infrastructure are developed or utilized in ways that take into account the long-term stewardship or management of the impacted resource.

2. Mapping of Resources.

- a. If there is evidence that the resource areas enumerated in subsection (3), below exist on the subject property, then preliminary plats and site plans shall identify and delineate their boundaries and essential characteristics.
- b. The Director may require the applicant to submit a title report and copies of documents that affect title in order to determine whether conservation easements or recorded irrigation ditch easements affect the subject property.
- c. Development that does not require a preliminary plat or site plan, but is located on a subject property that was not subdivided in accordance with the requirements of this, shall provide a summary evaluation in accordance with subsection (4), below.
- 3. **Resource Area Identification.** The following resources shall be mapped by a qualified professional according to the stated criteria or methodology:
 - a. *Prime Agricultural Soils*. Prime agricultural soils shall be identified using data from the U.S. Department of Agriculture Natural Resource Conservation Service or other publicly available data sources that are approved by the Director.
 - b. *Historic or Archaeological Resources*. Obvious historical or archeological resources shall be identified.
 - c. Wetlands and Riparian Buffers.

1) Wetlands shall be delineated according to the most recent version of the U.S. Army Corps of Engineers Wetland Delineation Manual. The type of wetland ecological system shall be identified using the criteria promulgated by the Colorado Wetland Information Center. A functional assessment of the wetlands shall be provided using the current version of the Functional Assessment of Colorado Wetlands ("FACWet").

Page 82

- 2) Riparian buffers shall be mapped as an area that extends 50 ft. landward of the ordinary high-water mark or top of bank, as applicable, from rivers, streams, and creeks.
- d. *Forests and Woodlands*. Forests and woodlands are naturally occurring areas of at least 40 contiguous acres in which trees have overlapping crowns that provide at least 50 percent land cover. Forests and woodlands are delineated by the outer edges of the crowns at the outer boundaries. Orchards are not considered forests and woodlands.
- e. *Critical Wildlife Habitat, Critical Winter Range, Calving Areas, and Big Game Migration Corridors*. Critical wildlife habitat, critical winter range, calving areas, and big game migration corridors shall be mapped in consultation with Colorado Parks and Wildlife ("CPW").
- f. *Geologic Hazard Areas*. Geologic hazard areas shall be identified using geologic hazard maps from the Colorado Geological Survey or those on file with Delta County. The extent of each type of geologic hazard on a subject property shall be mapped.
- g. *Irrigation Ditches and Irrigation Infrastructure*. The extent of irrigation ditches and irrigation infrastructure on or adjacent to a subject property shall be mapped.
- h. *Scenic Byways.* The applicant shall map those areas that are located within one-quarter mile of the right-of-way of a scenic byway.
- 4. **Summary Evaluation**. If the proposed development does not require resource mapping in accordance with subsection (2) (c), above, the applicant shall provide a summary evaluation that is limited to prime agricultural soils, irrigation ditches and irrigation infrastructure, and scenic byways.

B. Agricultural Operations and Prime Agricultural Soils

1. **Generally.** The agricultural resources of the County are essential to its economic base, and it is a central policy of this Code to support and protect the viability of agricultural operations in the County. The standards of this are intended to ensure that new development does not compromise existing agricultural operations, allowing new development and agriculture to co-exist in the same landscape.

2. Impacts.

a. Proposed development shall not adversely affect, or have the potential to limit the viability of, existing agricultural operations on surrounding and nearby property,

- including but not limited to their use of irrigation ditches, irrigated hay meadows, row crop operations, orchards, livestock operations, and historic stock drives.

Page 83

- b. To the extent reasonably feasible, proposed development shall be designed to avoid impacts to prime agricultural soils on the subject property.
- 3. **Buffers.** Depending upon the nature and management practices of agricultural operations adjacent to a subject property, a buffer area of up to 100 ft. in width may be required to protect the agricultural operations from the impacts of proposed development, and vice versa.

4. Fencing.

- a. Where proposed development is located next to existing agricultural operations, partition fences must either exist or be installed to separate the proposed development from adjoining agricultural land or stock drives. As appropriate to the boundary, openings in the fence may be restricted to wood or metal gates or cattle guards.
- b. Ongoing Maintenance. Where partition fences are required by this subsection (4), language shall be included in covenants, conditions, and restrictions, and on the final plat, to ensure that the partition fences are maintained by the lot owners or the homeowners' association at all times that the adjoining land is used for agricultural purposes.
- 5. **Plat Notes.** Where a non-agricultural subdivision is created adjacent to land used for agricultural purposes, a note shall be included on the final plat that indicates that the adjacent property is used for agricultural, and a right-to-farm disclaimer in the following form shall be included on the plat:

NOTICE TO LOT PURCHASERS. As of the date of this final plat, adjacent property is used for agricultural purposes. The land within this plat may be impacted by agricultural activities, including but not limited to noise from tractors and equipment; slow-moving farm vehicles on rural roads; dust from animal pens, field work, harvest and gravel roads; odor from animal confinement, silage, and manure; smoke from ditch burning; flies and mosquitoes; hunting and trapping activities; shooting sports; legal hazing of nuisance wildlife; and the use of pesticides and fertilizers in the fields, including the use of aerial spraying.

C. Historic or Archeological Resources

- 1. **Generally.** If there is evidence that historic or archeological resources exist on a subject property, the Director may require a report that delineates or describes such resources and provides stewardship measures to avoid, minimize, or mitigate (in descending order of priority) impacts on those resources.
- 2. **Stewardship Measures.** Stewardship measures shall include, to the extent feasible:

- a. The preservation of archaeological resources in their original location.
- b. Necessary excavations for purposes of recording and documenting the archaeological site, structure, or artifact.
- c. Examination and investigation sufficient to obtain necessary information to ensure the preservation of the historic, archaeological, and other scientific significance of the site, structure, or artifact.
- d. The completion of necessary mapping, photographing, or recording of any historical structure in accordance with standards of the Historical American Building Survey and the Historic American Engineering Record.

D. Wildlife

1. **Generally.** If there is evidence that critical habitat, critical winter range, calving areas, or big game migration corridors are present on a subject property, such resources shall be identified in a wildlife report.

2. Wildlife Report.

- a. The wildlife report shall consist of narrative and maps necessary to identify critical habitat areas and characteristics, big game winter ranges, and big game migration corridors.
- b. The wildlife report shall describe proposed measures for the protection of wildlife, habitat, and migration corridors, which shall first seek to avoid impacts, then to minimize impacts, then to mitigate impacts. The wildlife report shall demonstrate compliance with the following standards:
 - 1) Elements of habitat or range that are interdependent shall not be separated in ways that materially compromise the overall habitat or range.
 - 2) Protected areas of big game migration corridors and big game winter ranges shall provide a continuous connection to off-site big game migration corridors and big game winter ranges, such that large-scale regional wildlife movements are not impeded by the proposed development of the subject property.
 - Fencing and grading shall be designed so that it does not materially interfere with wildlife movement across critical habitats, big game migration corridors, and big game winter ranges[EC3].
 - 4) Monitoring to continue to assess impacts to wildlife habitat and strategies for continued mitigation
 - 3)5) Cumulative impacts to wildlife habitat taking into consideration development activity within the general vicinity [EC4].
- c. The report shall be prepared in consultation with the Colorado Parks and Wildlife ("CPW") personnel and resources, including documentation of any CPW recommendations.

 Conditions of Approval. The County may condition development approval on the implementation of the identified measures to avoid, minimize, and/or mitigate wildlife impacts.

E. Wetlands

- 1. **Generally.** If there is evidence that wetlands are present on a subject property, such resources shall be identified in wetlands delineation and a functional assessment report shall be provided.
- 2. **Exception.** The Director may waive the report requirement if it is demonstrated that the proposed development is sufficiently distant from the wetlands that the requirements of subsection (3), below, will be met, and impacts from the development (*e.g.*, from storm water runoff) on the wetlands are unlikely to be material.
- 3. **Development in Proximity of Wetlands.** Development shall not occur within delineated wetlands and within 100 ft. of the boundary of delineated wetlands, unless:
 - a. The proposed development within said area enhances the functional value (or protects and maintains a high functional value) of the wetlands (e.g., wetlands enhancement, remediation, management, or restoration) according to plans approved by the U.S. Army Corps of Engineers and other governmental authorities with jurisdiction; or
 - b. The wetlands delineation and functional assessment report indicate that development closer to the wetlands will not materially degrade the quality of the wetlands nor materially increase the risk of damage to the wetlands.

F. Irrigation Systems

1. Generally.

- a. Construction and maintenance of irrigation ditches and right-of-way are subject to the rights and obligations of Article XVI of the Colorado Constitution, C.R.S. 37-86-101, et seq., as amended, and other applicable law. Construction and maintenance of reservoirs and associated infrastructure is subject to the rights and obligations of C.R.S. 37-87-101, et seq., as amended, and other applicable law. Irrigation ditch right-of-way may be created in a number of ways, including by deed, by prescription, by prior use, by estoppel, or by irrevocable license. Not all of these involve a written public record.
- b. Operation of irrigation infrastructure may involve inspections; remote sensing; operation of head gates, flumes, and siphons; mowing and weed control (which may involve chemicals or flamethrowers); grading; tree removal; service road repair; ditch lining, conversion of ditches to pipelines; reshaping and excavation of ditches; trash and debris removal; and other activities.
- c. Ditches (even if lined or piped) may seep, and easements for such seepage may be expressed (e.g., by deed) or implied (e.g., created by prescription). Seepage may result in high water tables.

2. Crossings and Modifications within Ditch Right-of-Way.

- a. Development shall not involve crossings of or modifications to ditch right-of-way (below the surface, on the surface, or above the surface), unless:
 - The affected ditch company consents to such crossing or modification in writing, upon such terms as may be agreed between the applicant and the ditch company; or
 - If the right-of-way is an easement (and not a fee-simple ownership interest of the ditch company) a court authorizes the crossing by final, non-appealable order finding that the crossing or modification does not significantly lessen the utility of the easement, increase the burdens on the owner of the easement, or frustrate the purpose for which the easement was created.
 - If a crossing agreement is to be assigned to the County or another governmental entity (*e.g.*, the Colorado Department of Transportation), the applicant shall obtain approval of the anticipated assignee of the crossing agreement (as applicable) as to the form of the agreement and the conditions of assignment (if any) prior to approval of the application.

3. Construction Dewatering and Drainage Systems.

- a. No drainage system shall direct stormwater runoff into an irrigation ditch or reservoir without the written consent of the affected ditch company.
- b. All construction dewatering activities and drainage systems (either surface or subsurface) that are located within 100 ft. of a ditch or reservoir bank shall be evaluated at the applicant's expense by a qualified Engineer with regard to their potential impacts on seepage into or out of the ditch or reservoir. If such activities or systems are determined to create a material risk of such seepage, then the applicant shall:
 - 1) Propose appropriate and durable mitigation measures to prevent such seepage; or
 - 2) Enter into an agreement with the ditch company to address such seepage impacts on terms that are mutually acceptable to the applicant and the ditch company.

4. County Approval Conditions.

- a. Where a subject property is bounded by or crossed by an irrigation ditch right-of-way or other irrigation infrastructure, the boundaries of the ditch right-of-way or other irrigation infrastructure shall be shown on the approved plans and plat documents, as applicable.
- b. Delineated ditch easements shall be of sufficient width to allow for access and maintenance (both routine and extraordinary including removal and deposit of materials for cleaning purposes), including staging areas and dimensions sufficient

to accommodate over_swing of construction machinery, as necessary or appropriate. In making the determination of sufficiency, the County shall consider input from the affected ditch company or ditch users.

G. Scenic Impacts

- 1. **Generally.** This applies to a subject property that is located within one-quarter mile from the right-of-way of a scenic byway.
- 2. **Report Required.** A scenic impacts report shall contain the following information:
 - a. A graphic illustration of the impact of the proposed development on the views from designated scenic byways;
 - b. An illustration of ground elevations, existing buildings and structures, and vegetative cover before development (the "pre-development condition"), in plan view and elevation view, taking into account the elevation of the road and the distance to the scenic resource:
 - c. An illustration of the proposed development (the "post-development condition") in plan view, and in elevation view from the same vantage points that were used to illustrate the pre-development condition;
 - d. A narrative that describes the measures that are proposed in order to mitigate the impact of the proposed development on the scenic resource.

3. Implementation of Mitigation Requirements.

- a. The scenic impact of a proposed development shall not, by itself, be a reason for denying an application for development approval. However, the County may require mitigation measures such as alternative setbacks, building placement, building design, and landscaping techniques.
- b. The County may approve modifications to the development standards of this Code in order to improve the mitigation of the impacts of development on scenic resources, provided that such modifications do not materially impact public safety.

Section 6. Geologic and Wildfire Hazards

A. Purpose and Application of Division

1. **Purpose of Division.** The purpose of this Division is to ensure that development occurs with due regard to geologic and wildfire hazards, such that it does not exacerbate hazards for adjacent and nearby land uses or create a danger to public health and safety.

B. Disclaimer

The degree of hazard protection intended to be provided by this Division is considered reasonable for regulatory purposes and is based on engineering and scientific methods of study. This regulation does not imply that the areas outside of established hazard boundaries or uses permitted within these boundaries will be totally free from damage caused by these hazards. This

regulation shall not create any liability on the part of, or cause an action against, the County, the Board of County Commissioners, or any officer or employee or official (elected or appointed) thereof for damages that may result from reliance upon the regulations set out in this Division.

C. Designation of Hazard Areas

- Official Hazard Area Maps. Maps and documentation regarding the general location of geologic and wildfire hazard areas ("OFFICIAL HAZARD AREA MAPS") are on file at the Department.
- Wildfire Hazard Areas. Wildfire hazard areas are identified on maps prepared by the Colorado Forest Service and the Community Wildfire Protection Plan (www.councilcowildfire.org).
- 3. *Steep Slopes*. Steep slopes are those areas on a subject property with an average grade of 30 percent or more. Steep slopes shall be identified using U.S. Geological Survey topographic maps, site-specific surveys, or other techniques that are approved by the Director.
- 4. **Areas of Special Flood Hazard**. Areas of special flood hazard shall be mapped according to their boundaries as shown on the most recent official maps available from the Federal Emergency Management Agency ("FEMA").
- 5. *Abandoned Mines*. Abandoned mines are identified on maps promulgated by the Colorado Division of Reclamation, Mining, and Safety in conjunction with the U.S. Forest Service.
- 6. **Abandoned Oil and Gas Wells**. Abandoned oil and gas wells shall be identified using records from Colorado Oil and Gas Conservation Commission and physical inspection of the subject property.
- 7. **Site-Specific Delineation.** The maps described in subsection (1), above, define only approximate boundaries of hazard areas. The maps serve primarily as notice that geologic and/or wildfire and/or slope hazards are known to exist on or near a subject property, such that further analysis may be necessary. Precise boundary delineations require site-specific evaluation by qualified professionals.

D. Geologic Hazard Mitigation

1. **Generally.** This is not intended to categorically preempt all future development. The mitigation that may be required by this shall be proportionate to the nature, severity, probability, and frequency of the hazard and the nature and intensity of the proposed land use.

2. Engineering Study.

- a. *Scope of Study*. If a subject property is known or reasonably suspected to be located in a geologic hazard area or wildfire hazard area, then the Director may require the applicant to provide a site-specific engineering study to:
 - 1) Delineate the hazard;
 - 2) Define its degree of severity;

- 3) Determine its frequency/probability of recurrence;
- 4) Evaluate the compatibility of the proposed land use;
- 5) Propose appropriate mitigation measures to reduce risks to people, property, and natural resources; and
- 6) Propose ongoing operations and maintenance programs to ensure that the mitigation measures function properly.
- b. Qualifications of Investigator. All reports and studies required by this shall be prepared by a "professional geologist" (as defined by C.R.S. § 34-1-01, as amended) as to geologic investigations; or a "registered Professional Engineer" (as defined by C.R.S. § 12-25-102, as amended) as to engineering studies, each retained by, under the direction of, and at the expense of the owner or applicant. For the purposes of this, the Geologist or Engineer is referred to as the "investigator".
- c. Extent of Investigation. The extent of the site-specific investigation required shall be determined by the investigator; however, the investigation shall be of sufficient thoroughness and accuracy to allow such expert to certify to one of the following:
 - 1) The subject property can be developed for the specific development that is proposed, without corrective engineering, engineered construction, or other mitigation or alterations; or
 - 2) The subject property is a geologically sensitive area, but the specific development that is proposed:
 - i. Can be constructed with corrective engineering, engineered construction, or other mitigation or alterations that reduce the risks to the occupants of the development such that they are reasonable; and
 - ii. Will not increase the hazard to other property or structures or to public buildings, rights-of-way, roads, easements, utilities or facilities, or other properties of any kind.
 - 3) The subject property is a geologically sensitive area on which the specific proposed development is not appropriate because there are no mitigation techniques that could reduce the risks created by the geologic hazard to a reasonable level with respect to:
 - i. Occupants, improvements, and personal property on the subject property; and
 - ii. Other property or structures, public buildings, rights-of-way, roads, easements, utilities, or facilities of any kind that are currently affected by the hazard or that would likely be affected by the hazard if the proposed development occurred.
- d. Effect of Study.

- 1) *No Hazard.* If the investigator finds that the subject property does not contain and is not affected by geologic hazards, and therefore can be developed as proposed without corrective engineering, engineered construction, or other mitigation or alterations, then the proposed development may be approved without conditions relating to the mitigation of geologic hazards.
- 2) *Avoidance of Hazard.* If the investigator finds that the subject property contains or is affected by a geologic hazard, but the proposed location of the proposed development avoids the geologic hazard such that it can be developed as proposed without corrective engineering, or engineered construction, or other mitigation or alterations, the proposed development may be approved with conditions restricting the location of the proposed development on the subject property.
- 3) *Mitigation of Hazard.* If the investigator finds that the subject property contains or is affected by a geologic hazard, but that corrective engineering, engineered construction, or other mitigation or alterations can be implemented to reduce the risk to the public health, public safety, or public or private property to a reasonable level, and such mitigation does not increase the hazard to other property or structures, or to public buildings, roads, rights-of-way, easements, utilities, or facilities, approval of the proposed development shall be conditioned upon approval of plans for corrective engineering and engineered construction or other mitigation or alterations to acceptably reduce the risks.
- 4) No Practical Mitigation Technique. If the conclusion of the investigator is that the subject property cannot be developed as proposed because the danger posed by the geologic hazard cannot practically be reduced or mitigated to a reasonable level, such mitigation is otherwise not feasible, or the proposed development would exacerbate a hazard, the application for development approval shall be denied. Such denial shall not operate to limit applications for alternative uses for which a feasible mitigation plan may be developed.
- 3. **Techniques.** Mitigation techniques shall be consistent with the purposes of this Code. Examples of mitigation techniques which may be acceptable include:
 - a. Retaining walls, fill, rock bolting, or pilings;
 - b. Diversion, channeling, damming, or barriers;
 - Excavation of unstable areas, bridging of weak zones, or proper distribution of loading; or
 - d. Improvement of surface and subsurface drainage.
- 4. **Notice Requirements.** In order to provide reasonable notice of the presence of geologically sensitive lands in or affecting a proposed development, the following notices shall be provided for all new development in geologically sensitive lands:

- a. All final plats that are recorded after the effective date of this Code shall identify and designate each tract, lot, and block, or portions thereof, located within any geologically sensitive area, together with appropriate specific hazard designations.
- b. All other plans submitted after the effective date of this Code shall delineate geologically sensitive areas and identify the nature of the hazards.
- 5. **Existing Uses Continued; Exceptions.** Existing use of land, structures, or property that does not conform to this may be continued; except that no approval shall be granted for the expansion, alteration, or addition to existing buildings or structures in geologically sensitive areas unless all of the requirements of this are met.

E. Wildfire Hazard Mitigation

- 1. **Generally.** The Wildland-Urban Interface ("WUI") is a geographical area where structures and other human development meets or intermingles with wildland or vegetative fuels. The WUI creates a potentially dangerous situation for flames or embers from a wildland fire to come in contact with buildings and structures. The purpose of this is to provide a means to protect the public health, safety, and welfare by establishing standards for development within a WUI area in order to:
 - a. Reduce threats to life safety, property, and resources by improving development and construction standards, access to and defensibility of developments, homes, and other property in WUI areas;
 - b. Minimize the potential of spreading fire from wildland areas to buildings or structures and from building or structure fires to wildland areas;
 - c. Identify the appropriate use of cul-de-sacs, hammerhead turnarounds, and turnouts on streets and roads providing legal and physical access to subdivisions with the intent to provide better emergency access to remote areas; and
 - d. Require homeowners and neighborhoods to plan, create, and maintain defensible space that utilizes fire resistant construction and landscaping.
- 2. **Compliance with NFPA 1144.** Proposed development that is located in the WUI shall provide and implement a wildfire hazard mitigation plan [5] in accordance with NFPA 1144, and shall be designed and constructed in a manner that is consistent with NFPA 1144.

F. Steep Slopes

- 1. **Generally.** Steep slopes are divided into two groups: "moderately steep" slopes of 15 percent to 25 percent (inclusive), and "very steep" slopes greater than 25 percent.
- 2. **Minimization of Cut and Fill.** Cut and fill of steep slopes shall be minimized in one or more of the following ways:
 - a. Generally, sites shall be re-graded as a stable slope that is comparable to existing natural conditions.
 - b. Large-scale grade changes (where such changes are necessary) shall be divided into a series of benches and/or terraces. Parking areas that are planned for steep slopes

- shall be located on terraces that are designed to follow site contours. Benches and terraces shall be arranged so that they are not located in or immediately uphill or downhill from areas of potentially unstable slopes or known landslide areas, unless such areas are stabilized.
- c. Roads and driveways shall be designed to minimize cuts and fills in a manner that is consistent with safe geometric design and the long-term stability and durability of the road or driveway, while:
 - 1) Minimizing the alteration of the physical and visual character of the hillside (e.g., large notches in ridgelines should be avoided); and
 - 2) Retaining natural landforms by utilizing gentle horizontal and vertical curves in alignments (i.e., alignments on the hillside should be neither wider nor straighter than necessary).
- d. Where feasible, building foundations shall be stepped to follow significant existing contours, and the major axes of buildings shall run parallel to existing contours.
- 3. **Geologic and Soils Report.** A geologic and soils report is required prior to development upon very steep slopes. See Chapter 5, Section 2 (B), Geologic and Soils Report.

G. Abandoned Mines and Quarries

- 1. **Generally.** Abandoned mines and quarries involve significant hazards, potentially including, but not limited to, the presence of toxic gasses, chemicals, and metals; unstable soils and structures; and radioactive materials, in and around the mines or quarries. Abandoned mines or quarries may be a source of air and water pollution in areas that are distant from the mines or quarries.
- 2. **Evaluation.** If there is evidence that the subject property was impacted by past mining activities, the subject property shall be evaluated pursuant to the methodologies set out in the current version of "Best Practices in Abandoned Mine Land Reclamation," promulgated by the Colorado Division of Minerals and Geology.
- 3. **Reporting and Inspection.** If an abandoned mine or quarry is located, it shall be reported to the Colorado Division of Reclamation, Mining, and Safety, and an inspection by the Division shall be requested.
- 4. **Closure and Lateral Support.** Prior to development of the subject property, the applicant shall obtain approval of a closure plan, remediation plan, and/or lateral support plan, as appropriate, and implement such plan to the extent necessary to allow for safe development of the subject property. The County may allow development to proceed prior to full implementation of the plans if the location of the abandoned mine or quarry is secured and the development area is sufficiently distant from the abandoned mine or quarry that the risks to the development from the abandoned mine or quarry are minimal.

H. Abandoned ("Orphaned") Oil and Gas Wells

1. **Generally.** Abandoned wells shall be plugged, remediated, and reclaimed, as appropriate, according to state requirements, prior to development.

- 2. **Exceptions.** The County may allow development to proceed prior to plugging, remediation, and reclamation if:
 - a. The location of the abandoned well is secured; and
 - b. The development area is sufficiently distant from the abandoned well that the risks to the development from the abandoned well are minimal.

Section 7. Environmental Quality

A. Purpose and Application of Division

1. **Purpose.** The purpose of this Division is to establish minimum standards for maintaining environmental quality within the County. These standards apply to the planning, design, and operation of land uses in the County.

2. Right-to-Farm.

- a. The right-to-farm, as described and protected by C.R.S. §§ 35-3.5-101, et seq. shall not be compromised by this Division. Uses in the agriculture land use category shall not be found in violation of this Division to the extent that they employ methods or practices that are commonly or reasonably associated with agricultural production.
- b. C.R.S. § 35-3.5-102(2) (a) (I) provides protection against nuisance suits for agricultural uses that are established prior to surrounding land uses. Pursuant to the authority granted by C.R.S. § 35-3.5-102(7), the protection against nuisance suits that is created by C.R.S. § 35-3.5-102(2) (a) is expanded to uses in the agriculture land use category regardless of when they are established.

B. Stormwater Management, Grading, Erosion, and Sediment Control

- 1. **Generally.** Colorado follows the modified civil law rule that the owner of upstream property possesses a natural easement on land downstream for drainage of surface water flowing in its natural course. Natural drainage conditions may be altered by the owner of the upstream land, provided that the water in the post-development condition is not sent down in a manner or quantity to do more harm to the downstream land prior to development. Development proposals that would result in drainage volumes or patterns that would likely violate the modified civil law rule will not be approved unless the applicant obtains appropriate approvals and/or easements from the affected property owner(s).
- 2. **Stormwater Management Plans.** All site plans associated with limited and conditional uses shall be accompanied by a stormwater management plan, sealed by a Professional Engineer that certifies compliance with the requirements of subsection (1), above.
- 3. **State Permits**. A Colorado Discharge Permit System ("CDPS") permit shall be obtained if required by state law.

C. Noise

- 1. **Generally.** Noise that is generated by development shall not exceed the thresholds set out in C.R.S. § 25-12-103, *Maximum Permissible Noise Levels*, except as provided in 25-12-109, *Exception Sport Shooting Ranges Legislative Declaration Definitions*, or any other specific exceptions created by the State of Colorado after the effective date of this.
- 2. **Development Design.** Proposed development shall be designed to ensure that noise does not exceed the statutory limits. Where design is not sufficient to mitigate noise impacts, the applicant shall submit a noise mitigation plan that includes operational limitations to mitigate the noise impacts. Adherence to the noise mitigation plan shall be a condition of approval.

D. Odor Management

- 1. **Generally.** An odor management plan is required for intensive agriculture uses <u>(See Chapter 2 Section 5)</u>, and may be required for other land uses that tend to generate offensive or noxious odors. Odor management plans shall meet the minimum requirements of this, and shall achieve compliance with 5 CCR 1001-4, Part A or Part B, as appropriate.
- 2. Intensive Agriculture. Odor management plans for intensive agriculture shall include:
- a. A description of and a map that demonstrates the location of each of the operations and processes at the intensive agriculture operation, including the following:
- 1) Animal confinement structures and open animal feeding operations;
- Manure collection, storage, and treatment systems, including anaerobic process wastewater vessels and impoundments and aerobic impoundments;
- 3) Composting storage sites; and
- 4)—Land application equipment and sites.
- Construction and design plans for odor controls and management practices, including for the following technologies as applicable:
- 1)—All necessary and appropriate technology to minimize to the greatest extent practicable off-site odor impacts from all aspects of the intensive agriculture operations, including confinement structures, animal waste, and composting storage sites, and odor and aerosol drift from land application equipment and sites;
- 2)—Operation plans for odor controls and management practices, including plans for the following, if applicable:
- Proper operation and maintenance of the necessary technology or practices to minimize the greatest extent practicable off-site odor impacts;
- ii. Operation of the required equipment in compliance with manufacturer's specifications and recommendations;
- iii. Proper operation and maintenance of covers, technologies and/or practices employed for anaerobic process wastewater vessels and impoundments to capture, recover, incinerate,

or otherwise manage odorous gases to minimize, to the greatest extent practicable, the emission of such gases into the atmosphere; and

Page 95

- iv. Proper operation and maintenance of the necessary technology employed for aerobic impoundments to ensure maintenance of aerobic conditions or otherwise to minimize the emission of odorous gases to the greatest extent practicable.
- 3) An animal waste management plan for odor control and management practices necessary to minimize to the greatest extent practicable off-site odor impacts
- 4) All plans and specifications for odor control equipment and management practices included in the odor management plan must conform to common and accepted professional practices.
- 5)1. Testing, sampling, and analysis requirements appropriate for the intensive agriculture use.

3. Other Land Uses.

- a.2. Odor management plans for other uses (not intensive agriculture) shall identify:
 - 1)(1) The location of odor-emitting activities or procedures;
 - 2)(2) The source or sources of the odors;
 - 3)(3) The timing of odor-emitting activities;
 - 4)(4) The controls (*e.g.*, administrative, structural, chemical, or mechanical) that will be used to mitigate odor impacts; and
 - 5)(5) The maintenance program that will be followed to ensure the effectiveness of the proposed controls.
- b.3. Proposed odor controls shall be based on best available control technologies.
- e.4. Odor management plans shall also provide for complaint tracking. Complaint records shall be provided to the County within three business days after request by the Director.

E. Pest Management

- 1. **Generally.** Pest management plans shall be required as set out in this Code, and for proposed land uses that the Director finds may have a heightened risk of problematic pest infestations.
- 2. **Contents of Pest Management Plans.** Pest management plans shall identify:
 - a. The types of pests that may be associated with the proposed land use at a level that requires management;
 - b. The methods, techniques, barriers, biological agents, or chemical agents that will be used to control the identified pests (the "PEST MANAGEMENT PROGRAM"), the anticipated timing of application of chemical or biological agents, and the method of storage of chemical or biological agents; and

c. The controls that will be used to minimize the impacts of the Pest Management Program on nearby property, waterbodies (including but not limited to irrigation ditches and reservoirs), livestock operations, and environmentally sensitive lands.

F. Dust Control

1. **Generally.** Dust controls are required for industrial uses that generate dust, and for intensive agriculture uses (See Chapter 2 Section 5). Dust controls may also be required for roads, driveways, parking areas, and outdoor storage or processing areas that are not constructed with a dust-free hard surface.

2. Industrial and Extraction Uses.

- a. Industrial and extraction uses that generate dust, and intensive agriculture uses shall submit a dust control plan to accompany the proposed sketch plan or site plan. The dust control plan shall include all available practical methods that are technologically feasible and economically reasonable and that will reduce, prevent, and control fugitive dust into the atmosphere.
- b. For those materials, equipment, services or other resources (such as water for abatement and control purposes), which are likely to be scarce at any given time, an alternative control method must be included in the dust control plan.
- c. Where the proposed land use is accessed by an unpaved road or access easement, the County may require that the dust control plan provide for mitigation of dust along the unpaved road or access easement.
- 3. **Other Uses or Improvements.** Dust control may be required for subdivision roads, private driveways, parking areas, and outdoor storage or processing areas, in order to minimize adverse impacts to livestock, crops, and public health.

G. Weed Control

- 1. **Generally.** As mandated by the Colorado Noxious Weed Act (C.R.S. § 35-5.5-101, *et seq.*) all persons shall eliminate, contain, or suppress (as appropriate) noxious weeds on their property if:
 - a. Such weeds are a threat to neighboring landowners or natural ecosystems; or
 - b. Such control is required by C.R.S. § 35-5.5-101, et seq. or 8 CCR § 1206-2, Rules Pertaining to the Administration and Enforcement of the Colorado Noxious Weed Act.
 - c. Weed control programs shall be integrated in approach (using all available prudent technologies to achieve weed control), to the extent required by 8 CCR § 1206-2.
- 2. **Weed Control Plans.** The County may condition approval of subdivisions, limited uses, and conditional uses (or amendments thereto) upon approval of a plan for the control of the noxious weeds identified by the State or federal government or designated undesirable by the Board of County Commissioners. The plan shall include the interim time period during which the land is converted from its current use to its proposed use.

3. **Plat Note.** All final plats shall contain the following statement:

Each lot owner shall be personally responsible to control undesirable, noxious weeds within the boundaries of that lot, to prevent the spreading of such weeds to other lands and to comply with the recommendations of the Delta County Weed Coordinator concerning the control of such weeds.

H. Exterior Lighting

1. **Generally.** Outdoor lights shall be hooded or shielded (cut-off) so as to not cast light or glare onto adjacent property, or upwards in a manner that contributes to sky glow that dilutes the night sky.

2. **Required Plat Note.** All final plats shall contain the following statement:

Outdoor lighting shall be hooded or shielded (cutoff) so that light is directed downward. Outdoor lighting shall not create glare onto adjacent property or public or private roads, nor shall it contribute to sky glow that dilutes the night sky.

I. Domestic Animal Control

- 1. **Generally.** Dogs and other domestic animals that are not used to assist with the herding or care of livestock are not permitted to interfere with livestock, the care of livestock on agricultural lands, or with wildlife that is present on sensitive lands. Domestic animals must be controlled by kenneling, leash, fencing, or other physical or voice control constraints.
- 2. **Covenants.** The County may require that subdivisions include covenants that provide that any expense of enforcement of this domestic animal control restrictions by the County shall be at the expense of the responsible association or the individual.

J. Operational Hazard Mitigation and Risk Management

- Generally. An operational hazard mitigation and risk management plan is required for uses
 as specifically identified in this Code and for uses that the Director determines may involve
 substantial risks or hazards to nearby property owners, natural resources (including
 wildlife and sensitive lands), or water supplies due to the nature of the operations or
 materials likely to be used, stored, or disposed of on the subject property.
- 2. **When Required.** For the uses that require operational hazard mitigation and risk management plans, such plans shall be submitted with sketch plans or site plans.
- 3. **Updates.** The operational hazard mitigation and risk management plans shall be updated on a bi-annual basis, or within ten working days as conditions change (responsible field personnel change, ownership changes, etc.).
- 4. **Contents.** The operational hazard mitigation and risk management plan shall, at a minimum, consist of the following information:

a. Name, address and phone number, including 24-hour emergency numbers for at least two persons responsible for emergency field operations.

Page 98

- b. After the proposed development is completed, an as-built facilities map or map series, showing the name, location, and description of potential risks and hazards.
- c. A written response plan for foreseeable potential emergencies that may be associated with the land use. This plan shall include but not be limited to any or all of the following: explosions, fires, gas, chemical, or water tank or pipeline leaks or ruptures, toxic gas emissions, hazardous material transport vehicle accidents or spills, and/or natural disasters.
- d. Project-specific emergency response plans are required for any mining or oil and gas extraction project that involves drilling or penetrating through known zones of hydrogen sulfide gas.
- 5. **Confidentiality.** To the extent allowed by law, the operational hazard mitigation and risk management plan shall be held confidentially by the entities to which they are provided, and shall only be disclosed in the event of an emergency.

K. Truck Routing Plans

- 1. **Generally.** A truck routing plan is required for uses as specifically identified in this Code and for uses that the Director determines will involve the use of semi-trailers, dump trucks, trash hauling trucks, or comparable heavy trucks at a frequency that is likely to be disruptive to nearby property owners or potentially damaging to roads.
- 2. **When Required.** For the uses that require truck routing plans, such plans shall be submitted with sketch plans or site plans.
- 3. **Updates.** Truck routing plans shall be updated when:
 - a. New truck routes are proposed by the applicant.
 - b. The applicant proposes to increase truck traffic by more than 10 percent compared to that set out in the approved truck routing plan.
 - c. Truck routes are changed by the County or other relevant transportation authority in a manner that affects the approved truck routing plan, and the County or other transportation authority requests an update to the plan.
- 4. **Contents.** The truck routing plan shall include, at a minimum:
 - a. The type or class of vehicles that will be used by the proposed land use;
 - b. The anticipated frequency of arrival and departures of trucks;
 - c. The hours of truck traffic;
 - d. A map illustrating the route(s), from a paved County arterial road or State Highway, of all trucks used by the proposed land use.

Chapter 5. PUBLIC FACILITIES, INFRASTRUCTURE, AND SERVICES

Section 1. Traffic Impacts

A. Purpose and Application of Division

- 1. **Purpose of Division.** The purpose of this Division is to ensure that the traffic impacts of proposed development and subdivision are evaluated and that the impacts of such development on the County transportation system are offset by public improvements.
- 2. **Application of Division.** The requirements of this Division apply to sketch plans or site plans associated with limited or conditional uses, and preliminary plats (or final plats, where no preliminary plat is required prior to final plat approval), and also to additional residences, communal living, and seasonal farmworker housing if such accessory residential uses result in five or more dwelling units on a single lot. Uses that are allowed as-of-right are not subject to the requirements of this Division.

3. Scope of Study.

- a. A Level I Traffic Impact Study is required for all application types listed in subsection (2), above.
- b. Where a Level I traffic study indicates that a proposed development or subdivision will impact more than 20 percent of a road's capacity, a Level II traffic study shall be required.
- c. Where a Level II Traffic Impact Study indicates that improvements to the existing road network are necessary to address the traffic impacts of a proposed development or subdivision, a Level III Traffic Impact Study shall be required.

B. Traffic Impact Study Contents

1. **Generally.** Traffic impact studies shall include, at a minimum, the information required by this Table 5.a, *Traffic Impact Study Scope*, based on the level of study required.

TABLE 5.a Traffic Impact Study Scope				
Contents	Level I	Level II	Level III	
Site Plan and Mapping Information				
Location of the subject property, with the following information about all adjacent County roads: (i) name; (ii) functional classification; and (iii) right-of-way requirement based on functional classification	Required	Required	Required	
Sight distances for all existing and proposed access points	Not required	Required	Required	
The proximity and location of all access points and intersections within ½ mile of the subject property	Not required	Required	Required	
Identification of adjacent land uses	Required	Required	Required	

Proposed location, number, and use of lots within the subject property	Required	Required	Required
Proposed location of roads within the subject property	Required	Required	Required
Location of all proposed access points to County roads or State	Required	Required	Required
highways			
Traffic Counts			
Average daily traffic ("ADT") counts on adjacent roads ¹	Required	Required	Required
AM/PM peak hour traffic counts on adjacent roads	Not required	Required	Required
Trip Generation Calculations and Projections			
Trip generation calculations (ADT) ²	Required	Required	Required
Trip generation calculations (AM/PM peak hour) ²	Not	Required	Required
	required		
20-year ADT and AM/PM peak projections, including background	Not	Required	Required
and project-generated	required		
Analysis	1	ı	
Trip distribution analysis ³	Not	Required	Required
	required		
Current level of service ("LOS") of all impacted roads	Not	Required	Required
	required		
LOS including project-generated traffic from the proposed	Not	Required	Required
development.	required	D 1 1	D
Existing and proposed traffic controls on impacted roads	Not required	Required	Required
Indication if a CDOT Access Permit will be required	Not	Required	Required
indication if a CDO1 Access 1 clinic win be required	required	Required	Required
Additional cost and mitigation analysis (see subsection (2), below)	Not	Not	Required
, , , , , , , , , , , , , , , , , , ,	required	required	1

TABLE NOTES:

- 2. **Additional Cost and Mitigation Analysis.** A Level III Traffic Impact Study must include additional cost and impact mitigation analysis that is appropriate to the situation that created the need for the Level III Traffic Impact Study. Such analysis may include, at the direction of the Director:
 - a. A Dust Mitigation Plan.
 - b. Proposed road design changes that are intended to:
 - 1) Offset degradation of existing LOS;
 - 2) Address the functional classification of the road;

¹ From County records

² Calculations shall be based on the current version of the Institute of Traffic Engineers Trip Generation Manual ("ITE Manual"), with the following modifications: (i) single-family detached generate 10 average daily trips ("ADTs") per unit; (ii) multi-family attached generate 6 ADTs per unit; and (iii) manufactured homes in manufactured home parks generate 5 ADTs per unit.

³ The Study shall indicate the projection distribution of traffic entering and leaving the development, the projected direction and specific roads that are likely to be used and the total ADT and AM/PM peak hour trips of all potential distribution routes. Traffic distribution studies shall provide information on all potential routes to which the impact of the development on existing conditions is 5 percent or more.

- - 3) Address a proposed improvement to an existing intersection or road segment.
 - 4) Address design requirements imposed by a CDOT access permit.
 - c. A safety analysis, including conflict points, turning movements and accident history for the last three years.
 - d. An analysis of the sensitivity of the adjacent properties and/or other areas that may be impacted by the proposed development.
 - e. An analysis of the capacity of the existing road in relation to the marginal increase in traffic attributable to the proposed development, and the feasibility of road improvements to address the projected increase in traffic.
 - f. An analysis of feasible alternatives to mitigate the impacts of the proposed development.
 - g. An enhanced trip distribution analysis that includes an evaluation of current ADT and AM/PM peak hour traffic data (including turning movements) at all intersections to where the impact of the development on existing conditions is 5 percent or more.
 - h. Identification of any other specific problems or deficiencies that may result from the proposed development and proposed mitigation and/or improvements that are required to address the situation.
 - An Engineer's estimate of probable cost of identified improvements.
 - If signalization is required, an analysis that addresses all signal-related requirements of the CDOT State Highway Access Code (2 CCR 601-1) 2.3(5) for traffic signal analysis.

Section 2. Soils Suitability and Drainage Analysis

A. Purpose and Application of Division

- 1. **Purpose of Division.** The purpose of this Division is to establish minimum requirements for soils and drainage reports, to ensure that new development is constructed on suitable soils, that natural geologic hazards are avoided or mitigated where possible, and that drainage is designed in a manner that is consistent with State law.
- 2. **Application of Division.** Each section of this Division sets out the types of applications to which the section applies.

B. Geologic and Soils Report

1. **Generally.** Geologic and soils reports are required for site plans associated with limited or conditional uses, and preliminary plats (or final plats, where no preliminary plat is required prior to final plat approval). Where other application types involve a mandatory dedication

- of right-of-way (*e.g.*, to mitigate a traffic impact), the County may require a geologic and soils report for the area of land to be dedicated as right-of-way.
- 2. **Site Characteristics.** The geologic and soils report shall include the observations of a site visit by a qualified Engineer regarding the site characteristics outlined in Colorado Geological Survey, SP-06 GUIDELINES AND CRITERIA FOR IDENTIFICATION AND LAND-USE CONTROLS OF GEOLOGIC HAZARD AND MINERAL RESOURCE AREAS. The report shall address ground subsidence, expansive soil, and rock. The report shall also address the following as may be applicable to the subject property or its immediate environs:
 - a. Avalanche
 - b. Landslide
 - c. Rockfall
 - d. Radioactivity
 - e. Mudflow
 - f. Debris fan
 - g. Unstable and potentially unstable slopes
 - h. Seismic effects
- 3. **Soils Suitability.** The report shall assess the suitability of the soils for:
 - a. Building foundations and structures;
 - b. Infrastructure;
 - c. Proposed individual sewage disposal systems, including the cumulative impact of all proposed ISDS on the subject property; and
 - d. Implementation of the proposed drainage plan.
- 4. **Irrigation Infrastructure.** The report shall assess the impacts of proposed excavation and development on irrigation infrastructure within 100 ft. of the limits of construction, including impacts on the stability of ditch banks and seepage into or out of irrigation ditches.

C. Drainage Report

- 1. **Generally.** A drainage report consists of two parts: a drainage study and a drainage and erosion control plan. Drainage reports are required for site plans associated with limited or conditional uses and preliminary plats (or final plats, where no preliminary plat is required prior to final plat approval). Drainage reports shall demonstrate compliance with Chapter 4, Section 7 (B), *Stormwater Management, Grading, Erosion, and Sediment Control*, and any applicable state or federal standards for grading, erosion, and sediment control.
- 2. **Drainage Study.** The drainage study is intended to analyze the drainage characteristics of the subject property under both the existing condition (pre-development) and proposed

condition (post-development). Its principal purpose is to evaluate the drainage impacts of proposed development on downstream properties. The drainage study includes:

- a. Identification of the major drainage basin, sub basins, and drainageways; and
- b. Calculation of pre-development and post-development stormwater discharge rates for the five-year and 100-year storm events;
- c. An evaluation of the impacts of proposed development on adjacent and downstream properties; and
- d. Proposed mitigation measures and temporary, permanent, structural, and non-structural best management practices ("BMPs"), as appropriate, to ensure that stormwater runoff from the post-development condition does not affect adjacent or downstream properties in a manner or quantity that does more harm than the pre-development condition. The description of BMPs shall include information regarding the use, design, installation, maintenance, and removal of the BMP.
- 3. **Drainage and Erosion Control Plan.** The drainage and erosion control plan details the locations and specifications of the mitigation measures and best management practices that are detailed in the drainage study. The drainage and erosion control plan includes:
 - a. Identification of type, location, area, volume, elevation, depth, freeboard, and slope (as applicable to the type of improvement) of ponds, culverts, channels, swales, inlets, and other stormwater improvements;
 - b. Identification of potential pollutant sources that may reasonably be expected to impact the quality of stormwater discharges associated with:
 - 1) Land disturbance and storage of soils;
 - 2) Vehicle tracking, fueling, or maintenance;
 - 3) Loading and unloading operations;
 - 4) Outdoor storage of construction materials, fertilizers, or chemicals;
 - 5) Processes that generate significant dust or particulates;
 - 6) Concrete washout;
 - 7) Construction dewatering; and
 - 8) Other areas where spills that may affect water quality may occur.
 - c. Description and location of the construction stormwater pollution prevention BMPs related to erosion control, sediment control, and waste management control, designed and selected for the potential pollutant sources listed above, to be installed during each phase of construction (initial, interim, and final).

Section 3. Water Supply and Sanitary Sewage Disposal

A. Purpose and Application of Division

1. **Purpose of Division.** The purpose of this Division is to ensure that an adequate supply of water is available to serve proposed development, and that an adequate and appropriate means for sewage treatment and disposal is also available to serve proposed development.

B. Determination of Adequacy of Water Supply

 Generally. Proof of adequacy of water supply is required for sketch plans associated with permitted uses, sketch plans or site plans associated with limited or conditional uses, preliminary plats, and final plats, and also to additional residences, communal living, and seasonal farmworker housing if such accessory residential uses result in two or more dwelling units on a single lot.

2. Exceptions.

- a. Proof of adequacy of water supply is not required if previously provided during the review for a prior approval related to the same proposed development (*e.g.*, if proof of adequacy was provided for a preliminary plat, and subsequently a final plat application is filed that is consistent with the preliminary plat, additional proof of adequacy is not required).
- b. However, additional proof of adequacy of water supply may be required if:
 - The County determines that the proposed development has changed since the prior determination in a manner that will require additional water supply or changed water supply parameters (e.g., a subdivision is approved for residential development, and then a conditional use permit is requested for a nonresidential use); or
 - 2) The County determines that the water supply that was previously evaluated has materially changed since the prior determination of adequacy.

3. Scope of Evidence.

- a. Adequate evidence shall be provided that a water supply that is sufficient in terms of quality, quantity, and dependability will be available to ensure an adequate supply of water for the type of subdivision or development proposed.
- b. Such evidence may include, but shall not be limited to:
 - 1) Evidence of ownership or right of acquisition of or use of existing and proposed water rights;
 - 2) Historic use and estimated yield of claimed water rights;
 - 3) Amenability of existing rights to a change in use;
 - 4) Evidence that public or private water owners can and will supply water to the proposed subdivision stating the amount of water available for use within the subdivision and the feasibility of extending service to that area;

- 5) Evidence concerning the potability of the proposed water supply for the subdivision.
- 4. **Limitations.** Cisterns shall not be considered an adequate water supply for residential uses.

C. Fire Protection Report

Fire protection facilities shall be reviewed and approved by the appropriate Fire Protection District for sketch plans or site plans associated with limited or conditional uses, and preliminary plats (or final plats, where no preliminary plat is required prior to final plat approval). An improvements agreement and appropriate collateral shall be required for all fire improvements.

D. Sanitary Sewage Disposal

- 1. **Generally.** No sketch plan, site plan, or preliminary plat shall be approved by the County unless the Colorado Department of Public Health and Environment or Delta County Environmental Health Division has made a favorable recommendation regarding the proposed method of sewage disposal.
- 2. **Evidence Required.** The applicant shall provide evidence to establish that, if a public sewage disposal system is proposed, provision has been made for such system and, if other methods of sewage disposal are proposed, evidence that such systems will comply with state and local laws and regulations that are in effect at the time of application for development approval.

E. Irrigation Water

- 1. **Generally.** This applies to subdivisions in which irrigation water is to be divided and allocated among the lots. Such use of non-potable irrigation water is encouraged by the County. See; the County has the design standards guidelines which may assist in designing an appropriate system in the appendix.
- 2. **Contents of Irrigation Plan.** The irrigation plan shall describe the ditch infrastructure, easements, and maintenance that will be required to provide for continued water flow and delivery to the lots in the subdivision, along with the allocation of maintenance and operational responsibilities. If existing irrigation infrastructure on the subject property is owned, controlled, or operated by a ditch company, or otherwise connected to ditch company infrastructure, then the irrigation plan shall be approved by the ditch company.

3. Plat Requirements.

- a. Shared irrigation infrastructure shall be located within tracts that are either commonly owned by the lot owners in the subdivision, or owned by the ditch company that owns, controls, or operates the irrigation infrastructure.
- b. Tracts shall be large enough to accommodate the channel or pipeline, appurtenances, service roads, and additional areas that may be necessary for routine and periodic maintenance.
- c. If the tracts are commonly owned by the lot owners but the irrigation infrastructure is controlled or operated by a ditch company, then the applicant and the ditch

- company shall execute an agreement to provide for the long-term operation, maintenance, and repair of the ditch infrastructure. Such agreement (or a memorandum thereof) shall be recorded before or contemporaneously with the final plat.
- d. Easements shall be provided to distribute the water to the lots. Construction of any necessary ditches or pipes to distribute water shall be required prior to the final plat recording.
- e. The County may waive the requirements of this subsection (E) upon demonstration that an alternative legal arrangement will provide for the efficient long-term operation and maintenance of the irrigation infrastructure.

Section 4. Improvements Agreements and Financial Guarantees

A. Purpose and Application of Division

- Purpose of Division. Public improvements shall include all improvements required by this
 Code and the Delta County Roadway Design and Construction Standards, and all public
 improvements proposed for installation by the applicant, including, but not limited to,
 roads, bridges, sidewalks, trails, drainage, water, sewer, irrigation infrastructure, utilities,
 landscaping, buffering, noise mitigation, right-of-way monumentation and any other public
 improvements required to be installed or completed as part of a subdivision or
 development.
- 2. **Application of Division.** Improvements agreements are required to accompany final plats, sketch plans, and site plans that involve the construction or installation of public improvements.

B. Improvements Agreements

- 1. **Generally.** At the time that construction plans, profiles, and specifications for public improvements are approved by the County, the applicant shall prepare an improvements agreement providing for the installation of all approved public improvements. No final plat that involves public improvements shall be approved by the County or recorded until an improvements agreement has been fully executed.
- 2. **Minimum Contents of Agreement.** The improvements agreement shall address, at a minimum:
 - a. The manner and timing of the completion of all public improvements;
 - b. The responsibility for payment of the costs of the public improvements;
 - c. The provision of as-built road construction and drainage plans, stamped by a registered Professional Engineer prior to preliminary acceptance of the improvements by the County;
 - d. The provision of a financial guarantee (in the amount of 100 percent of the estimated cost of construction/installation of the public improvements) to ensure

- the completion of public improvements within a period of time specified within the improvements agreement; and
- e. The provision of a financial guarantee (in the amount of 20 percent of the estimated cost of construction/installation of the public improvements) to warrant the quality of materials and workmanship of all public improvements after inspection, as required by the Delta County Roadway Design and Construction Standards.
- 3. **County Participation in Public Improvements.** If the County is to participate in the cost of constructing any public improvements, then the improvements agreement shall:
 - a. Establish and set forth the extent to which the County is to participate, including, without limitation, improvements to collector or arterial roads.
 - b. State that County financial commitment shall be subject to appropriation if they extend beyond the current budget year.
 - c. Require the applicant to fully account to the County for all costs incurred in the construction of any public improvement that is subject to County participation, and to open the books and records of the applicant relating to such public improvement to the County at all reasonable times for the purpose of auditing or verifying such costs.

4. Reimbursement Provisions.

- a. An applicant may request fair-share reimbursement of the cost of any roads, storm drainage facilities, and other public improvements that the County requires the applicant to construct adjacent to or outside the subdivision, if the improvements are oversized in comparison to the demands created by the proposed development of the subject property.
- b. The reimbursement provisions shall:
 - 1) Specifically identify the off-site improvements that are covered by the reimbursement requirement;
 - 2) Provide for verification of costs associated with said improvements;
 - 3) Delineate the area that is benefitted by the improvements;
 - 4) Set out the methodology for assessing the benefitted properties for their fair share of the improvement costs as they are developed; and
 - 5) Identify timing and mechanism for reimbursement payments.
- c. The reimbursement period shall not exceed 15 years from the date of completion of an improvement.
- d. All improvement agreements that include reimbursement provisions shall be approved by the Board of County Commissioners after public hearing for which the owners of the benefitted properties receive mailed notice.

- 5. **Recordation.** The improvement agreements shall be recorded at the applicant's expense, and if it includes reimbursement provisions, it shall include an attachment that describes the properties that are subject to the reimbursement obligation.
- 6. **Optional Contents of Agreement.** An improvements agreement may include any other provisions agreed to between the applicant and the County, as may be necessary to ensure that the development is carried out in accordance with the approval, and as may be necessary to identify the timing, phasing, and responsibilities for construction and maintenance of public improvements.

C. Maintenance Agreements

- 1. **Generally.** Maintenance agreements shall be provided to ensure perpetual maintenance of local roads, stormwater facilities, and private recreation and open space areas. Maintenance agreements shall be recorded in the chain of title of the affected properties (the property to be maintained and the property that has maintenance obligations imposed upon it), and shall be enforceable by the County.
- 2. **Local Roads.** All new local roads within a subdivision shall be publicly-owned and privately maintained. The maintenance agreement shall provide for ongoing maintenance, right-ofway mowing, and snow removal at the expense of the owners of the lots in the subdivision (generally by way of a property owners' association).
- 3. **Drainage Facilities.** Drainage facilities shall be maintained by the owners of lots within subdivisions (generally by way of a property owners' association), or by the owner of the property upon which the facilities are located.
- 4. **Private Open Space and Recreation Facilities.** Private open space and recreation facilities shall be maintained by the owners of lots within subdivisions (generally by way of a property owners' association), by the owner of the property upon which the facilities are located, or by the holder of a conservation easement over the private open space.

D. Financial Guarantees

Financial guarantees that are required by this Division shall take the form of cash escrows, irrevocable standby letters of credit, or performance bonds. Documentation of the financial guarantees shall be in a form approved by the County Attorney.

Chapter 6. LAND DEDICATION, FIRE IMPACT FEES, DEVELOPMENT IMPROVEMENT AGREEMENTS

Section 1. Land Dedication

A. Purpose and Application of Division

1. **Purpose of Division.** The purpose of this Division is to ensure that land, easements, and public improvements that are dedicated to the County are appropriate for the use for which they are intended, and that adequate land areas and/or funds for the acquisition and development of open space and recreation areas are made available through the development approval process, such that the needs created by the proposed development are met.

B. Land, Easements, and Public Improvements Dedicated or Conveyed to the County

- 1. **Generally.** Land, easements, and public improvements that are dedicated or conveyed to the County pursuant to this Code shall meet the requirements of this.
- 2. **Physical Condition.** In addition to any other requirements of this Division, the physical condition of the land or easements dedicated to the County shall be appropriate for the purposes to which the land or easement is to be used. The County may require documentation of the physical condition of the land or easement, including studies outlined in Chapter 5, Section 2, *Soils Suitability and Drainage Analysis* and including a Phase I Environmental Assessment if the need for such assessment is identified by the Phase I Environmental Assessment). Such documentation shall be certified to the County and provided at the applicant's expense.
- 3. **Condition of Title.** In addition to any other requirements of this Division, all land or easements dedicated or conveyed to the County shall be free and clear of:
 - a. Financial liens or encumbrances, including but not limited to deeds of trust, enforcement liens, tax liens, and mechanics liens, the foreclosure of which could eliminate the County's interest;
 - b. Reversionary interests, unless the County specifically finds that such interests are not inconsistent with the purposes of the dedication or conveyance; and
 - c. Easements, servitudes, or surface use agreements that conflict with or are inconsistent with the intended use of the land or easement by the County.
- 4. **Tax Obligations.** All real estate taxes and assessments on land or easements to be dedicated or conveyed to the County shall be paid in full as of the date of the dedication or conveyance.

C. Acceptance of Public Improvements

Public improvements that are detailed in an improvements agreement are subject to preliminary and final acceptance as provided by the Delta County Roadway Design and Construction Standards, as may be amended from time to time.

Section 2. Fire Impact Fees

Fire impact fees shall apply to all new development located within any fire district where a resolution establishing such fee is approved and adopted.

Section 3. Development or Improvements Agreements

- 1. **Generally.** No final plat that includes or requires public improvements (on-site or off-site) shall be recorded, and no sketch plan or site plan that requires public improvements (on-site or off-site) or imposes conditions or obligations related to development approval shall be approved until the applicant has been submitted, and the Board of County Commissioners has approved one or a combination of the following:
 - a. An improvements agreement in which the applicant agrees to construct any required public improvements shown in the final plat documents, together with collateral which is sufficient, in the judgment of the Board of County Commissioners, to make reasonable provision for the completion of said improvements in accordance with design and time specifications; or
 - b. Other agreements or contracts, however titled, setting forth the plan, method, and parties responsible for the construction of any required public improvements shown in the final plat documents which, in the judgment of the Board of County Commissioners, will make reasonable provision for completion of said improvements in accordance with design and time specifications; or obligation to satisfy such conditions of approval as may be imposed pursuant to this Code.
- 2. **Reimbursements.** Applicants may be reimbursed for a proportionate fair share of the costs of oversized infrastructure that is required by the County to serve a final plat, limited use, or conditional use, provided that a reimbursement agreement is executed pursuant to this subsection.
 - a. The reimbursement agreement shall identify the oversized infrastructure and the marginal cost of the infrastructure that was not necessary to serve the applicant's subdivision or use, as well as the area benefitted by the excess capacity that will be created by the oversized infrastructure.
 - b. Reimbursement shall be in proportion to the benefits provided to the property from which reimbursement is required. The proportionate share for each property owner, or, alternatively, the method of calculation of the benefits shall be included in the reimbursement agreement.
 - c. The reimbursement agreement shall specify that as a condition of development approvals or permits (including access permits if issued by the County) for property

- within the benefitted area, reimbursable costs shall be paid to the applicant, less any reimbursement by the County.
- d. The reimbursement agreement shall establish the period during which reimbursement will be required, but said period shall not exceed 15 years from the date of completion of an improvement.

Chapter 7. Standardized Application Review Process

Section 1. Application Submittal Requirements

A. Pre-Application Meeting

1. Generally.

- a. A pre-application meeting is an opportunity for the potential applicant to meet with County staff before filing an application, in order to:
 - 1) Identify the applicable review procedures and likely timelines;
 - 2) Review preliminary materials and identify potential issues and related information requirements; and
 - 3) Identify what fees will be due, including whether an escrow payment will be required for professional consultant review.
- b. Suggestions and comments by County Staff at a pre-application meeting are advisory in nature and shall not bind the County with respect to decision-making on the subsequent application.

2. When Required.

- a. A pre-application meeting is required for all application types except:
 - 4) A zoning certificate for a permitted use; or
 - 5) When waived by the Director.
- b. Informal meetings may be scheduled prior to a pre-application meeting, at the discretion of the Director.
- 3. **Meeting Logistics.** Pre-application meetings may be conducted in person, by telephone, or by internet-based communication tools, as may be agreed between the potential applicant and the Director.
- 4. **Meeting Materials.** The potential applicant shall bring to (or submit prior to) the preapplication meeting sufficient supporting materials to explain, as applicable to the type of application to be submitted.
- 5. **Summary.** Upon request by the potential applicant, within 21 calendar business days of the pre-application meeting, the Director shall deliver to the applicant:
 - A checklist of submittal materials that will be necessary for the type(s) of application(s) sought; and
 - b. A copy of the County's application fee schedule.
- 6. **Courtesy Presentations.** At the pre-application meeting, a potential applicant may request an opportunity to make a courtesy presentation of a proposed development concept or conceptual subdivision map in a design charrette process. Attendees may include

appropriate staff, referral agencies, design professionals, and other persons identified by the Director or the potential applicant.

B. Application

Generally. Every application for approval that is required by this Code shall be submitted
on a form approved by the Director, along with the corresponding application fee (fees are
established by resolution of the County Commission). Unless waived by the Director, all
applications shall include electronic versions of all attachments in a format approved by the
Director.

2. Forms.

- a. The Director shall promulgate and periodically revise forms for each type of application required by this Code.
- b. Application forms shall include the specific information that is required to process each type of application. The specific information requirements shall be established and periodically revised by the Director, and have the purpose of facilitating:
 - The evaluation of applications for compliance with the standards of this Code; and
 - 2) The administration of this Code.
- c. The Director is authorized to establish a standardized format for each type of required submittal, and to allow deviations from the format in instances where the Director finds that an alternative format would provide for more efficient review.
- 3. Waiver or Expansion of Requirements. Application requirements may be waived or expanded by the Director if the nature of the application is such that the requirements would serve no useful purpose, or such that additional information is needed to evaluate compliance with the requirements of this Code. The Director may not waive application fees.
- 4. **Schedule.** The Director is authorized, but not required, to establish regular intake days or times for any or all classifications of applications for development approval, except administrative appeals.

C. Application Fees and Escrows

- 1. **Generally.** Fees shall be charged to offset the cost of application processing (including any application for amendments of existing approvals), reviews, public notices, hearings, and recordkeeping. Application fees to be charged by the County shall be established, from time to time, by resolution adopted by the Board of County Commissioners.
- 2. **Recording Fees.** Recording fees of the Delta County Clerk and Recorder's Office shall be paid to the County by the Applicant at the time of any required recording.
- 3. **Referral Agency Fees.** The Applicant may be required to pay any fees assessed by referral agencies in advance of their review and comment. Failure to obtain comments from referral agencies due to failure to pay review fees may result in delay or denial of an application.

4. Escrow for Consultant Review.

a. Consultant Review Authorized.

- 1) The Director is authorized to retain professional consultants at the applicant's expense to assist in the review of applications or petitions submitted pursuant to this Code.
- 2) The Director may make an initial determination as to the use of consultants at the time of the pre-application meeting, and may revise the determination at the time of application if new or changed information in the application materials justifies the revision.

b. Initial Escrow Payment.

- 1) If the Director determines that an application will require review by professional consultants, then the Director shall execute an escrow agreement in a form approved by the County Attorney, and make an initial escrow payment in an amount sufficient to cover the estimated review costs.
- 2) A schedule of minimum required escrows for different application types may be attached to the fee resolution described in subsection (1), above.
- The Director shall provide the applicant with a preliminary estimate of professional consultant review fees at a time established during the preapplication meeting by agreement with the Applicant. Alternatively, the Director may advise the applicant regarding the amount of a fixed-fee that has been established in advance for the type of application presented.
- c. *Use of Escrow Payment.* The County may draw upon the escrow, at the County's discretion, to pay the fees and expenses of professional consultants retained by the County to review the application.

d. Additional Escrow Funds.

- 1) The Director may require additional escrow funds to be paid for additional services related to the application, should they become necessary. Failure of the applicant to timely provide additional escrow funds may result in delays in application processing.
- 2) If a balance is due at the time an application is approved, it shall be paid by the applicant as a condition of approval.
- 3) If a balance is due at the time an application is denied, it shall be paid by the applicant within 30 days after delivery of an invoice to the applicant.
- e. *Return of Escrow Funds.* Escrow funds shall be returned to the applicant as follows:
 - 1) If the Director decides not to use consultants, then escrow funds shall be returned to the applicant within 30 days of said decision.
 - 2) If the applicant withdraws the application, then the Director shall notify the consultants to stop work within one business day after the withdrawal.

- Promptly after receipt of a final invoice from the consultants, the Director shall return the escrow to the applicant, less the amount required to pay the consultants for work actually performed.
- 3) When the application is decided, any positive escrow balance shall be returned to the applicant within 60 days.
- f. *Account Reports.* Applicants shall be provided with a monthly accounting of the use of escrow funds.
- g. Delinquent Payments.
 - If the applicant does not pay additional escrow funds required by subsection (4) (d), above, within 10 days after written notice from the Director, then, in addition to the other remedies the County may have, the County shall be entitled to a lien on the subject property, or the County may elect to certify the assessed costs and expenses to the office of the County Treasurer for collection in the same manner as general property taxes are collected. Such lien shall be perfected and may be foreclosed upon in accordance with applicable state laws.
 - 2) Nothing herein shall authorize the County to charge the applicant for costs and expenses the County incurs as a result of litigating a matter against the applicant or against a third party, unless such charges are otherwise authorized by law.
- h. Fixed-Fee Consultant Review. The Director is authorized to establish:
 - A roster of consultants that are pre-qualified to conduct reviews of various types; and
 - 2) For routine application types with predictable review fees, a schedule of fixed-fees for consultant review.

Section 2. Initial Application Review Process

A. Completeness Review

- 1. **Generally.** The Director shall review all submitted applications for completeness. A complete application includes all of the materials required on the application forms, materials requested at the pre-application conference, any required professional certifications, and all fees and escrows that are required for application processing.
- 2. **Schedule.** Generally, all applications shall be reviewed for completeness within seven calendar business days after an application is submitted.
- 3. Incomplete Applications.
 - a. Incomplete applications shall be returned to the applicant, along with any fee included with the application, with a written explanation that describes in general terms the materials that must be submitted in order to complete the application.

- b. An application that does not include the applicable processing fee shall not be considered complete.
- c. Incomplete applications are not considered filed.
- 4. **Complete Applications.** Upon a determination of completeness, the Director shall promptly provide notice to the applicant in the manner requested on the application (e.g., email or U.S.P.S.) regarding the status of the application. Complete applications shall be processed according to the applicable procedures of this Article.

B. Sufficiency Review

- 1. **Generally.** All applications shall be technically sufficient for review, meaning that:
 - a. The application materials are internally consistent, and presented as required by this Code and the applicable application forms.
 - b. Materials are prepared by qualified professionals (where such qualifications are required), and signatures and certifications are present, if required.
 - c. The application materials are technically sufficient to demonstrate compliance with applicable standards of this Code.

2. Insufficient Applications.

- a. An application is insufficient if it does not meet the standards of subsection (1), above.
- b. If an application is determined to be insufficient, the Director shall notify the applicant and provide a written explanation regarding the materials that must be submitted, or revisions that must be made, in order to continue processing the application.
- 3. **Sufficient Applications.** Technically sufficient applications shall be processed according to the applicable standards and procedures of this Chapter.

C. Technical Review

- 1. **Generally.** Upon determination that an application is complete and sufficient, the Director shall cause the application to be reviewed for technical compliance with all applicable requirements of this Code, as follows:
 - a. Appropriate County staff or consultants shall review the application; and
 - b. If required or determined appropriate by the Director, the application shall be promptly referred to applicable referral agencies and adjacent property owners for review and comment pursuant to Chapter 7, Section 3, *Referral to Agencies, Consultants, and Adjacent Property Owners,* and Chapter 7, Section 4, *Public Notice.*

D. Recommended Revisions

1. **Generally.** Following review of the application, referral agencies, and adjacent property owners, the Director shall:

- a. Provide comments to the applicant from County staff or consultants (collectively, "STAFF COMMENTS"). The staff comments shall address or include comments by referral agencies and adjacent property owners. The applicant shall revise and resubmit the application with appropriate changes based on staff comments, and with responses to staff comments that did not result in changes to the application.
- b. Upon receipt of the re-submittal, the Director may refer the application to referral agencies again if the changes substantially affect the interests of the agency in ways not anticipated by the agency's original comments (or lack thereof), or require the agency's technical expertise for appropriate review.
- c. The re-submittal shall not require an application fee unless both of the following conditions are met:
 - 1) The revisions are inappropriate or incomplete; and
 - 2) Repeated failure to address comments requires more than three rounds of revisions.

E. Stale Applications

- 1. **Generally.** This is intended to extinguish applications that become "stale" due to prolonged inaction or nonresponsive action by the applicant prior to a decision by the County.
- 2. **Expiration of Stale Applications.** When an action by the applicant is required for further processing of an application, the application shall become void if the requested action is not taken within 10 business days after additional notice to the applicant, such notice given six months after the date that the action is requested.
- 3. **Extension of Time.** The time for expiration of an application pursuant to subsection (2), above, may be extended by up to six additional months upon written request of the applicant before the end of the period set out in subsection (2), above.

Section 3. Referral to Agencies, Consultants, and Adjacent Property Owners

A. Referrals

- 1. **Generally.** Applications shall be referred for additional review by agencies or consultants according to the procedures set out in this Section. Referral agencies are identified in Table 7.a, *Referral Agency Review*.
- 2. **Referral Required.** Referral is required for the following types of applications:
 - a. Preliminary Plats (see C.R.S. § 30-28-136)
 - b. Conditional Use Permits
 - c. Certificate of Designation

3. **Discretionary Referrals.** The Director may refer any type of application not enumerated in subsection (2), above, if the Director finds that such referral will provide analysis or facts that are helpful in determining the application's compliance with this Code.

4. Inter-Jurisdictional Referrals.

- a. The Director shall maintain a list of referral agencies that may be affected by land use and development within the unincorporated County, or that may provide technical expertise with respect to development review. Except as provided by Colorado law, referral agency comments are advisory in nature.
- b. *Referral Agency List*. The list of referral agencies, and the application types and topics for which review must be requested, are set out in Table 7.a, *Referral Agency Review*. The table sets out minimum requirements and is not intended to limit the entities to which referrals may be sent, or the scope of review that the referral agencies provide.

	TABLE 7.a REFERRAL AGENCY REVIE	W
Agency	Topic	When Required
Delta County School District 50J	Projected impact on Schools; School capacity; ability of School District to serve anticipated population	Preliminary Plat Review or Final Plat Review (where Preliminary Plat is not required)Plat Review
Electric Power Provider	Ability and willingness to serve; required facilities and easements	Preliminary Plat Review or Final Plat Review (where Preliminary Plat is not required) Plat Review
Natural Gas Provider	Ability and willingness to serve; required facilities and easements	Preliminary Plat Review or Final Plat Review (where Preliminary Plat is not required)
Water Provider	Ability and willingness to serve; Adequacy of water supply; required facilities and easements	Preliminary Plat Review or Final Plat Review (where Preliminary Plat is not required)
Wastewater Treatment Provider	Ability and willingness to serve; required facilities and easements	Preliminary Plat Review or Final Plat Review (where Preliminary Plat is not required)
Communications Provider	Ability and willingness to serve; required facilities and easements	Preliminary Plat Review or Final Plat Review (where Preliminary Plat is not required)
Municipalities and Adjacent Counties	Potential Impacts on the Municipality or County	Preliminary Plat Review or Final Plat Review (where Preliminary Plat is not required) (if any part of a proposed subdivision is within two miles of a municipal or county boundary, the application shall be referred to that municipality or county); and limited or conditional uses, if any part of the subject property is within one mile of a municipal or County boundary.

_Page 120

c. *Limitations*. Table 7.a, *Referral Agency Review*, is not intended to restrict the comments provided by referral agencies or prevent the County from referring application materials to other entities, agencies, or individuals. Referral agencies may provide any comments that the agency determines will be helpful to the processing of the application.

5. Process.

- a. The Director shall refer the application as required by this Section, and may refer the application to any other agency, jurisdiction, ditch company, land management entity, utility, or department that the Director determines is likely to be materially affected by the application, or that has expertise in a subject matter potentially impacted by the application. The Director's determination regarding such additional referrals is not appealable.
- b. The agency referral period is 21 calendar days. The referral period may be extended by up to 30 additional days by mutual consent of the applicant and the Director.
- c. Failure of an agency to respond within the prescribed agency referral period is interpreted as consent by that agency to the contents of the application. However:
 - For a preliminary plat that involves twenty or more dwelling units, the school district shall be required to submit within said time limit specific recommendations with respect to the adequacy of school sites and the adequacy of school structures;
 - 2) An agency that does not timely respond does not waive any authority it may have by virtue of concurrent jurisdiction with the County; and
 - 3) Consent is not implied if the applicant fails to pay the agency's required review fees and the agency reports the same to the County within the agency referral period.
- 6. **Consultant Review.** Upon notice to the applicant, the Director may refer the application to consultants selected by the County, in order to obtain technical review and recommendations. The cost of such referrals shall be borne by the applicant.

Section 4. Public Notice

A. Public Notice

For applications that require public notice, public notice shall be provided according to the standards of this.

B. Contents of Public Notice

- 1. Public notice shall include the following elements:
 - a. The phrase "PUBLIC NOTICE" or "NOTICE OF PUBLIC HEARING" (as appropriate to the notice) at the top of the notice. For posted notice, these letters shall be not less than three inches in height.

- b. A brief description of the type of application (*e.g.*, application for preliminary plat approval).
- c. The date, time, and place of the hearing.
- d. A brief summary of what the applicant is requesting (e.g., approval of a subdivision).
- e. The physical address of the subject property, or if an address is not available, a location map of the property or a statement that the legal description is on file with the Director (this requirement does not apply to text amendments that are generally applicable).
- f. A notice that interested persons may obtain more information from the Director.
- g. Contact information for the Director.

C. Types of Public Notice

Table 7.b, *Types of Public Notice*, sets out standardized requirements for publication, posting, and mail notice that are used for different application types and different phases of the application process. The types of notice that are set out in the table are used to establish notice requirements for each type of application in Table 7.b, *Types of Public Notice*.

	Т	TABLE 7.b YPES OF PUBLIC NOTICE	
Type of Notice	When Required	Frequency or Duration	Other Requirements
Publication	At least 14 days before public hearing	1 publication	N/A
Posting	At least 14 days before public hearing	Post until public hearing commences	N/A
Mail 1	At least 14 days before public hearing	1 mailing	Mail to adjacent property owners (includes properties separated only by a right-of-way)
Mail 2	At least 14 days before public hearing	1 mailing	Mail to property owners within a 1,000 ft. of the boundaries of the subject property

D. Type of Public Notice Required by Application Type

Table 7.c, *Required Public Notice by Application Type*, sets out the notices that are required at each state of processing for each type of application for which notice is required.

Table 7.c REQUIRED PUBLIC NOTICE BY APPLICATION TYPE			
	Form of Required Public Notice for		
Application Type	Director Review	BOA or PC Review	BOCC Review

Land Use / Zoning			
Zoning certificate for limited use (and associated sketch plan or site plan) that is marked with an asterisk (*) in Table 2.b, Land Use by Zoning District	Posting Mail 1	N/A	N/A
Conditional use permit (and associated sketch plan or site plan)	N/A	Posting Mail 1	Posting Mail 1
Rezoning	N/A	Posting Mail 1	Publication Posting Mail 1
Certificate of Designation	N/A	Publication Posting Mail 2	Publication Posting Mail 2
Development Plans and Subdivision Plat	S.		
Final Plat, Minor	Posting Mail 1	N/A	N/A
Preliminary Plat	N/A	Posting Mail 1	Posting Mail 1
Final Plat and Improvements Agreements	N/A	N/A	Posting Mail 1
Location and Extent	N/A	Mail 1	Mail 1
Variances and Appeals			
Variance	N/A	Posting Mail 1	N/A
Administrative Appeal to BOA	N/A	Posting Mail 1	N/A
Administrative Appeal to BOCC	N/A	N/A	Posting Mail 1
Text Amendments		,	
Text Amendments	N/A	Publication	Publication
Vested Rights		<u> </u>	
Vested Rights	N/A		r 8, Section 6 (E), Special quirements

E. Standards for Required Notices

- 1. *Publication*. Published notice shall be printed in a newspaper of general circulation in Delta County.
- 2. *Posting.* Posted notice shall be on a sign in a form approved by the Director.
- 3. Mail. Mailed notice shall be delivered via first class U.S. Mail.

F. Optional Notices

- 1. Electronic Mail. Electronic mail notices may be delivered to an opt-in distribution list that is created for the purpose of notifying people about applications for approvals and permits in the unincorporated Delta County. Electronic mail notices shall include the subject line "PUBLIC NOTICE OF PROPOSED DEVELOPMENT," and the statement in the body of the email that "Electronic mail notice is provided as a courtesy to opt-in subscribers. Failure of an e-mail communication to reach a subscriber does not constitute failure of public notice."
- 2. *Internet*. Internet notices may be posted on an official web site of the County, on a page or pages that are designated for such notices. However, internet notice is also provided as a courtesy and is not official notice. Therefore, failure of internet notice shall not constitute a failure of public notice.

G. Errors in Notices

The standard for compliance with this shall be "substantial compliance." If the Director determines that there has been substantial compliance with the requirements of this, despite any particular technical error, then the decision or recommendation reached at the noticed hearing shall be final. If the Director determines that there has not been substantial compliance with the requirements of this due to an error, then the decision or recommendation reached at the noticed hearing shall be vacated (or the hearing on the item cancelled), and a new hearing shall be scheduled with proper notice provided.

H. Notice to Mineral Estate Owners

- 1. Notices to mineral estate owners shall be provided not less than 30 days before the date scheduled for the initial public hearing on an application for development (as the phrase is defined in C.R.S. 24-65.5-102(2)(a)), as required by Article 65.5 of Title 24 C.R.S., *Notification of Surface Development*.
- 2. *Exceptions*. If notice to mineral estate owners is not required by the statute, the applicant shall state the reason or reasons for the exemption.
- 3. *Contents of Notice*. The notice shall contain the time and place of the initial public hearing, the nature of the hearing, the location and legal description by section, township, and range of the subject property, and the name of the applicant.
- 4. *Proof of Notice*. Proof of notice shall be provided to the County not less than 30 days before the hearing that is the subject of the notice.

Chapter 8. Review Processes

Section 1. Zoning Permits, Sketch Plan, and Site Plan Approval Administrative Review

A. Administrative Review Established

- Generally. Administrative approvals and permits are issued by the Director upon a finding
 of compliance with the applicable requirements of this Code. No public hearing is
 required.
- 2. *Other Approvals and Permits May Be Required.* These approvals and permits are in addition to other reviews, approvals, and permits that may be required for compliance with other laws, statutes, or regulations, which may include but are not necessarily limited to:
 - a. State or federal law, including, but not limited to, the Clean Water Act, the Clean Air Act, or the Endangered Species Act;
 - b. Adopted building and safety codes;
 - c. Ordinances Resolutions that require permits for activities on public land or within public right-of-way; or
 - d. Business licensing ordinances resolutions.

B. Administrative Review Process

- 1. **Administrative Recommendation, Decision, or Referral.** Promptly after determination that a complete, sufficient application addresses the comments and recommendations provided pursuant to Chapter 7, Section 2 (D), *Recommended Revisions* (or, after finding that no revisions will be required):
 - a. If the application is for an administrative approval or permit, then the Director shall verify public notice has been given, if required (*see* Chapter 7, Section 4, *Public Notice*), and either:
 - Approve, approve with conditions, or deny the application, as appropriate, and promptly provide written notice, including the reasons for the decision, to the applicant; or
 - 2) Refer the application to the Planning Commission for review and recommendation and Board of County Commissioners for decision according to the applicable standards of this Code, upon a determination by the Director, in his or her sole discretion, that the development, as proposed justifies the referral because it:
 - May have material impacts on neighboring properties or public resources that are unusual in kind or degree due to the unusual context of the subject property; or

- ii. Involves material potential for reasonable disagreement regarding whether the proposed development complies with the standards of this Code, or whether particular standards of this Code apply.
- b. If referred, the application shall be processed as a Conditional Use permit in accordance with Chapter 8, Section 2, *Conditional Use Permits and Rezoning Public Hearing Process*.
- c. If the application is referred for a public hearing approval, then the Director shall make a recommendation regarding the application and forward the recommendation and the application materials and referral comments to the next body that will consider it for further recommendation or approval.

Section 2. Conditional Use Permits and Rezoning Public Hearing Process

A. Public Hearing Process

1. **Generally.** Approvals and permits are issued upon a finding of compliance with applicable requirements of this Code following a public hearing with the applicable review body.

2. Public Hearing Review of Conditional use or Rezoning Process:

- a. Promptly after determination that a complete, sufficient application addresses the comments and recommendations provided pursuant to Chapter 7, Section 2 (D), *Recommended Revisions* (or, after finding that no revisions will be required):
 - The Director shall verify public notice has been given (*see* Chapter 7, Section 4, *Public Notice*)
 - 2) The Director shall make a recommendation regarding the application and forward the recommendation and the application materials and referral comments to the next body that will consider it for further recommendation or approval.
 - The Director shall set the application on the agenda of the next body that will consider the application.
 - 4) Generally, the application shall be heard during the next regular meeting of that body that meets the following two conditions:
 - i. There is sufficient time to meet applicable public notice requirements; and
 - ii. There is available room on the agenda.
 - The Director shall coordinate with recommending and decision-making bodies to fix reasonable times for hearings. Said bodies are authorized to convene special meetings to hear applications as they determine appropriate.
 - 6) The Director, or a designee, shall notify the Applicant regarding the time and place of the public hearings.

- 7) When reviewed by the Planning Commission, The Planning Commission shall determine if the application complies with this Code. The Planning Commission shall recommend approval, approval with conditions, or denial.
- When reviewed by the Board of County Commissioners, the Board of County Commissioners shall determine if the application complies with this Code.

 The Board of County Commissioners shall approve, approve with conditions, or deny the application.
- 9) The Director shall promptly provide written notice, including the reasons for the decision, to the applicant following action by the Board of County Commissioners.

B. Rezoning Approval Standards

- 1. **Generally.** The Board of County Commissioners may approve an application for rezoning if it finds that:
 - a. The criteria of subsections (2) and (3), below, are met; and
 - b. One or more of the alternatives set out in subsection (4), below, are met; and
 - c. No lot, tract, or unplatted land will contain multiple zones within its boundaries as a result of the rezoning.

2. Resource Protection Policy

- a. It is the policy of the County not to rezone property in a manner that would create or facilitate the creation of development rights or entitlements that would either:
 - 1) Reduce the level of protection for significant natural resources that exist on the subject property; or
 - 2) Expose additional people or personal property to unmitigated natural hazards that are present on the subject property (*e.g.*, fire, flood, or geological hazards).
- b. This policy may be waived upon a finding by the Board of County Commissioners that:
 - 1) Alternative means have been implemented to achieve a comparable or better level of resource protection (*e.g.*, conservation easements, development agreements, or other comparable mechanisms for resource protection); or
 - 2) The policy is outweighed by a community interest that is served by approval of the rezoning.

3. Plan Consistency and Public Facilities

All applications for rezoning shall meet the following criteria:

- a. The proposed zoning district, as applied to the subject property, is consistent with its land use designation in the Comprehensive Plan or an amendment to the Comprehensive Plan prior to (or concurrently with) the approval of the rezoning application; and
- b. Adequate public facilities are available to serve development in the proposed zoning district; or the proposed zoning district would limit demands upon public facilities more than the existing zoning district; or reasonable assurances are provided that adequate public facilities will be made available to serve new development by the time the new development places demands on the facilities.
- 4. **Additional Findings.** The Board of County Commissioners may approve an application for rezoning upon a determination that at least one of the following four criteria has been met.
 - a. *Alternative #1: Plan Implementation*. The proposed zoning district is more appropriate than the existing zone to implement an adopted or approved current County plan that was developed with public input.
 - b. *Alternative #2: Change in Character of the Area.* The proposed zoning district is more appropriate than the existing zoning district because:
 - 1) There has been a change in character or capacity of public facilities in the area (*e.g.*, installation of public facilities, other rezonings, new growth trends, deterioration, development transitions, etc.); and
 - 2) The proposed zone allows for the reasonable development or redevelopment of the subject property in a manner that will be compatible with its existing or planned context.
 - c. Alternative #3: Need for Zoning District to Increase Land Inventory. The proposed zoning district is more appropriate than the existing zoning district because:
 - 1) There is greater need in the County for land in the proposed zoning district than the existing zoning district based on market conditions; and
 - 2) The proposed zoning district will promote a balance of land uses in the County that will improve economic opportunity or community mobility.
 - d. Alternative #4: Proposed Zoning District Does Not Diminish Agricultural or Natural Resources. The proposed rezoning will not operate to, directly or indirectly, individually or cumulatively, diminish the agricultural or natural resource value of nearby properties.

Section 3. Minor Plats, Replat, & Administrative Review

A. Administrative Review Established

1. **Generally.** Minor Plats for creation of two lots, lot line adjustments, and boundary adjustments approvals are issued by the Director upon a finding of compliance with the applicable requirements of this Code. No public hearing is required.

- 2. *Other Approvals and Permits May Be Required*. These approvals and permits are in addition to other reviews, approvals, and permits that may be required for compliance with other laws, statutes, or regulations, which may include but are not necessarily limited to:
 - a. State or federal law, including, but not limited to, the Clean Water Act, the Clean Air Act, or the Endangered Species Act;
 - b. Adopted building and safety codes;
 - c. Ordinances Resolutions that require permits for activities on public land or within public right-of-way; or
 - d. Business licensing ordinances resolutions.
 - e. 35-Acre Road Ordinance Resolution

B. Administrative Review Process

- 1. **Administrative Recommendation, Decision, or Referral.** Promptly after determination that a complete, sufficient application addresses the comments and recommendations provided pursuant to Chapter 7, Section 2 (D), *Recommended Revisions* (or, after finding that no revisions will be required):
 - a. If the application is for an administrative approval or permit, then the Director shall verify public notice has been given, if required (see Chapter 7, Section 4, *Public Notice*), and either:
 - 1) Approve, approve with conditions, or deny the application, as appropriate, and promptly provide written notice, including the reasons for the decision, to the applicant; or
 - 2) Refer the application to the Planning Commission for review and recommendation and Board of County Commissioners for decision according to the applicable standards of this Code, upon a determination by the Director, in his or her sole discretion, that the development, as proposed justifies the referral because it:
 - May have material impacts on neighboring properties or public resources that are unusual in kind or degree due to the unusual context of the subject property; or
 - ii. Involves material potential for reasonable disagreement regarding whether the proposed development complies with the standards of this Code, or whether particular standards of this Code apply.
 - b. If referred, the application shall be processed as a preliminary plat in accordance with Chapter 8, Section 4(B), *Preliminary Plat*.
 - c. If the application is referred for a public hearing approval, then the Director shall make a recommendation regarding the application and forward the recommendation and the application materials and referral comments to the next body that will consider it for further recommendation or approval.

2. **Recordation:** Minor plats may be recorded when all public improvements shown on the plat are installed and the County has granted preliminary acceptance of the improvements pursuant to Chapter 6, Section 1(C), *Acceptance of Public Improvements*.

Section 4. Preliminary and Final Plats Public Hearing Review

A. Application Review Process

All applications for subdivision shall be processed in accordance with Chapter 9 Standardized Application Review Process.

- 1. **Public Notice Requirement.** Public notice shall be made in accordance with Chapter 7, Section 4, Public Notice.
- 2. **Public Hearing Requirements.** Except for minor final plats, all subdivision applications are reviewed and considered for approval, approval with conditions, or denial at public hearings.

B. Preliminary Plat

1. Generally.

- a. Approvals are issued upon a finding of compliance with applicable requirements of this code following a public hearing with the applicable review body.
- b. Except in the case of a minor final plat, preliminary plat approval is required prior to the approval of a final plat. Preliminary plats shall demonstrate compliance with this Code, including Chapters 3, 4, 5 and 6.

2. Preliminary Plat Review Process.

- a. Promptly after determination that a complete, sufficient application addresses the comments and recommendations provided pursuant Chapter 7, Section 2 (D), *Recommended Revisions* (or, after finding that no revisions will be required):
 - The Director shall verify public notice has been given (see Chapter 7, Section 1) 4, Public Notice)
 - 2) The Director shall make a recommendation regarding the application and forward the recommendation and the application materials and referral comments to the next body that will consider it for further recommendation or approval.
 - 3) The Director shall set the application on the agenda of the next body that will consider the application.
 - 4) Generally, the application shall be heard during the next regular meeting of that body that meets the following two conditions:
 - i. There is sufficient time to meet applicable public notice requirements; and

- ii. There is available room on the agenda.
- 5) The Director shall coordinate with recommending and decision-making bodies to fix reasonable times for hearings. Said bodies are authorized to convene special meetings to hear applications as they determine appropriate.
- 6) The Director, or a designee, shall notify the applicant regarding the time and place of the public hearings.
- 7) When reviewed by the Planning Commission, The Planning Commission shall determine if the application complies with this Code. The Planning Commission shall recommend approval, approval with conditions, or denial.
- 8) When reviewed by the Board of County Commissioners, the Board of County Commissioners shall determine if the application complies with this Code. The Board of County Commissioners shall approve, approve with conditions, or deny the application.

C. Final Plat

1. **Generally.** Final plats may be approved by the Board of County Commissioners upon a finding that they are consistent with the preliminary plat and meet all applicable requirements of this Code.

Final Plat Review Process.

- a. Promptly after determination that a complete, sufficient application addresses the comments and recommendations provided pursuant to Chapter 7, Section 2 (D), Recommended Revisions, and that the application is consistent with the approved preliminary plat (or, after finding that no revisions will be required):
 - The Director shall verify public notice has been given if required (see 1) Chapter 7, Section 4, Public Notice)
 - 2) The Director shall make a recommendation regarding the application and forward the recommendation and the application materials and referral comments to the Board of County Commissioners that will consider it for approval.
 - 3) The Director shall set the application on the agenda of the County Commissioners.
 - 4) Generally, the application shall be heard during the next regular meeting of that body that meets the following two conditions:
 - i. There is sufficient time to meet applicable public notice requirements; and
 - ii. There is available room on the agenda.
 - 5) The Director shall coordinate with recommending and decision-making bodies to fix reasonable times for hearings. Said bodies are authorized to

- convene special meetings to hear applications as they determine appropriate.
- 6) The Director, or a designee, shall notify the applicant regarding the time and place of the public hearings.
- 7) When reviewed by the Board of County Commissioners, the Board of County Commissioners shall determine if the application complies with the approved preliminary plat and conditions of approval.
- 3. **Recordation.** Final plats may be recorded when all public improvements shown on the plat are installed and the County has granted preliminary acceptance of the improvements pursuant to Chapter 6, Section 1(C), *Acceptance of Public Improvements*.

D. Plat Correction

- 1. **Generally.** In accordance with C.R.S. § 30-28-133, the Board of County Commissioners may approve a correction plat if:
 - a. The sole purpose of such correction plat is to correct one or more technical errors in an approved final plat; and
 - b. Such correction plat is consistent with the applicable approved preliminary plat.
- 2. **Limitations.** If the technical error or errors of an approved plat meet the description of any errors under C.R.S. § 38-51-111(2), a surveyor's affidavit of correction, as defined in C.R.S. § 38-51-102, shall be prepared in lieu of a correction plat.

Section 5. Other Land Use Approvals

A. Location and Extent Certificate

- 1. **Generally.** The Planning Commission shall approve or disapprove the location and extent of any road; park; or other public way, ground, or space; public building or structure; or public utility, whether publicly or privately owned, as provided in C.R.S. § 30-28-110(1), except where such location and extent is established by final plat.
- 2. **Time Limitation.** The Planning Commission shall approve or disapprove a location and extent certificate within 30 days after the date the request for such certificate is formally presented. Failure to decide the request within 30 days shall constitute approval of the request, unless a longer period is agreed to by the applicant and the County.

B. Text Amendments

Amendments to the text of this Code shall require the same process as its original adoption, as specified in C.R.S. § 30-28-133, as amended.

C. Planned Unit Development

(Reserved)

D. Areas and Activities of State Interest

(Reserved)

Section 6. Vested Rights

A. Purpose

It is the purpose of this Division to provide procedures necessary to implement Article 68, Title 24, C.R.S., titled "Vested Property Rights".

B. Eligibility

Vested property rights shall not be created except upon specific application for approval of such rights by a landowner, as hereinafter provided in this Division, and approval by the Board of County Commissioners of a site specific development plan. Any landowner may, but is not required to, apply for the creation of vested property rights, provided that at least the following conditions exist:

- 1. The site is located within the unincorporated Delta County.
- 2. The site is zoned to permit the specific use or uses for which vesting is sought.
- 3. The landowner has completed and submitted all documents and information required by this Code and this Division, and notice and hearing requirements of this Code have been met.
- 4. The landowner has obtained all other related development approvals, including but not limited to variances, site plan, zoning changes, subdivision, or conditional uses.

C. Required Certifications

- 1. **Generally.** The proposed site specific development plan shall include the certifications set out in this on its cover page.
- 2. **Acknowledgment.** The acknowledgment of the property owner shall be in the following form (the notary block may be changed as appropriate to the type of entity and the location of the notary):

	Plan. I understand that failure to abide by the terms and
conditions of this Site	
	Specific Development Plan shall result in the forfeiture of any
development rights w	nich may be vested by virtue of the approval of this proposed Sit
Specific Developmen	Plan.

} ss: }	
}	
	re me this day of of

3. **Vested Rights Notice and County Approval Certification.** The notice of creation of vested rights shall be in the following form:

APPROVAL OF THIS PLAN MAY CREATE A VESTED PROPERTY RIGHT PURSUANT TO ARTICLE 68 OF TITLE 24, COLORADO REVISED STATUTES.		
Approved this day of, 20, 20, County Commissioners of Delta County, Colorado.	_, by the Board of	
County Commissioners of Dena County, Colorado.		
Chair		
APPROVED AS TO FORM:		
County Attorney		

_Page 134

D. Record of Regulations at Time of Application

- 1. **Meeting Required.** The Director shall schedule a completeness-check meeting with the applicant to confirm the completeness of the application form and proposed site specific development plan. The meeting shall take place within the time specified for completeness review in Chapter 7, Section 2 (A), *Completeness Review*, or at such other time as may be agreed to between the Director and the applicant.
- 2. **Record.** In order to ensure appropriate implementation of C.R.S. § 24-68-102.5, on the next business day following the Director's determination that the application form and proposed site specific development plan are complete, this Code and any amendatory ordinances resolutions in effect on that day shall become part of the County's official file on the matter.

E. Special Notice Requirements

1. **Generally.** The notice requirements of this apply to the hearing on the vested rights application. Notice is required after the hearing (if the application is approved or approved with conditions) in accordance with subsection (G) below, Effective *Date of Approval; Public Notice*.

2. Notice Requirements.

- a. *Mailing*. At least 10 calendar days prior to the public hearing date, the applicant shall send notice of the time, place, and subject matter of the public hearing by certified mail to the owners of all adjacent properties. The applicant shall obtain the names of said owners from the last preceding real property tax roll of the County Assessor's office.
- b. Posting.

- 1) Not less than 15 calendar days prior to the Board of County Commissioners public hearing date, the landowner shall cause the site to be posted by means of one or more signs, erected in a conspicuous location, with at least one sign posted along each street frontage of the subject property.
- 2) Signs shall be at least 3 ft. by 4 ft. in dimension, supported by corner posts, with the bottom of the sign face at least 4 ft. above ground level. Letters shall be at least one inch in height, or large enough to be intelligible from the nearest public street.
- 3) Signs shall read as follows:

NOTICE OF PUBLIC HEARING TO CREATE VESTED PROPERTY RIGHTS

NOTICE IS HEREBY GIVEN THAT APPLICATION HAS BEEN MADE TO CREATE VESTED PROPERTY RIGHTS FOR THIS SITE PURSUANT TO ARTICLE 68 OF TITLE 24, C.R.S.

A PUBLIC HEARING V	VILL BE H	ELD BEFORE THE BOARD OI	F
COUNTY COMMISSIC	NERS AT		ΑT
M. ON THE	OF	, 20	

ALL THOSE WISHING TO BE HEARD SHOULD BE PRESENT AT THE TIME AND PLACE STATED ABOVE.

[NAME OF LANDOWNER]

c. *Publication*. Notice of the public hearing shall be published in the County's legal newspaper at least 15 calendar days prior to the Board of County Commissioners hearing. The notice shall read as follows:

NOTICE OF PUBLIC HEARING TO CREATE VESTED PROPERTY RIGHTS

PURSUANT TO ARTICLE 68 OF TITLE 24, C.R.S., NOTICE IS HEREBY GIVEN THAT APPLICATION HAS BEEN FILED WITH DELTA COUNTY TO CREATE VESTED PROPERTY RIGHTS FOR THE PROPERTY DESCRIBED AS [general legal description or address].

OF
,
,
ULD

3. **Certified Statements.** The landowner shall submit to the Director, not less than seven calendar days prior to the scheduled public hearing date, certified statements that the mailing, posting, and publication did occur in compliance with the requirements set out in subsection (2), above. The statement certifying the adequacy of the sign posted on the subject property shall be accompanied by photographs showing the placement of the sign on the subject property, and shall be sufficiently legible to read the text of the notice on the sign. A publisher's affidavit is adequate to certify that the published notice meets the requirements of this Code.

F. Special Provisions for Stale Vested Rights Applications

- 1. **Generally.** An application form and proposed site specific development plan shall expire one year after the Director determines completeness pursuant to subsection (D) above, *Record of Regulations at Time of Application* if it is not pursued by the applicant.
- 2. **Required Revisions.** After the date specified in subsection (1), above, a site specific development plan may continue to be processed if:
 - a. There have been no changes to this Code since the completeness determination that could affect the decision on the application; or
 - b. There have been changes to this Code since the completeness determination that could affect the decision on the application, but:
 - 1) The Director determines that the application still complies with this Code; or
 - 2) The Applicant agrees to revise the application to comply with this Code, as amended since the completeness determination.

G. Effective Date of Approval; Public Notice

- 1. **Generally.** For all purposes, including judicial review and referendum, the effective date that a vested property right is deemed to be created shall be the date of publication of a notice advising the general public of the approval of the vested property right.
- 2. Notice Requirement.

a. *Contents of Notice*. The landowner shall cause such publication to be made, which shall occur not later than 14 days following the date of the second reading of the ordinance adopted by the Board of County Commissioners approval of the site-specific development plan by resolution. Such notice shall read:

VESTED PROPERTY RIGHTS CREATED		
20, Site-Spe legal de Site-Spe	is hereby given that on the day of, the Board of County Commissioners of Delta County approved a ecific Development Plan for the property described as [general escription or address]. This publication of the approval of such ecific Development Plan may have created vested property rights at to Article 68 of Title 24, C.R.S.	
describe	broved Site-Specific Development Plan, for the property ed hereinabove, has been recorded in the County of Delta in Bool at Page Such approval is subject to all rights of dum and judicial review.	
	[NAME OF LANDOWNER]	

b. *Proof of Notice*. A publisher's affidavit shall be provided to the Director as certification that the required notice pursuant to subsection (2) (a), above, was published.

H. Subsequent Regulation Prohibited

- 1. **Generally.** Any vested property right, once established, shall not be subject to any zoning or land use action by the County which would alter, impair, prevent, diminish or otherwise delay the development or use of the site as set forth in an approved site specific development plan, with the following exceptions:
 - a. Without payment of compensation by the County, upon the consent of the affected landowner;
 - b. Without payment of compensation by the County, upon the discovery of natural or man-made hazards on or in the immediate vicinity of the site, which hazards could not reasonably have been discovered at the time of site specific development plan approval or, if reasonably discoverable, are not the result of error or misrepresentation by the applicant or its agents, and which hazards, if uncorrected, would pose a serious threat to the public health, safety and welfare; or
 - c. As long as neither subsection (1)(a) nor (1)(b), above, has occurred, to the extent that the affected landowner receives just compensation for all costs, expenses and

liabilities incurred by the landowner, including, but not limited to, all fees paid in consideration of financing, and all architectural, planning and marketing, legal and other consultant fees incurred after approval of the site specific development plan by the County, together with interest thereon at the legal rate until paid. Just compensation shall not include any diminution in the value of the site that is caused by such action.

2. **Limitations.** The establishment of a vested property right pursuant to this Division shall not preclude the application of <u>ordinances resolutions</u> or regulations which are general in nature and are applicable to all property within the unincorporated Delta County, including, but not limited to, building, fire, plumbing, electrical, and mechanical codes.

I. Extension and Amendments

1. **Extensions.** No extension of the vesting period shall be granted unless such extension is approved by the Board of County Commissioners in its sole discretion following a public hearing. Such requests for extension shall be filed by the landowner, together with all materials and fees required by this Code to be submitted for original approval.

2. Amendments.

- a. Applications for amendment to an approved site specific development plan must be submitted and reviewed under the same procedures set forth in this Code as required for original approval.
- b. Amendments to an approved site specific development plan shall not automatically extend the approved vesting period. Specific application for the extension of an approved vesting period shall be processed in the same manner as the original approval.

J. Repealer

Nothing in this Division is intended to create any vested property right, but only to implement the provisions of Article 68, Title 24, C.R.S. In the event of the repeal of said article or a judicial determination that said article is invalid or unconstitutional, this Article shall be deemed to be repealed and the provisions hereof shall no longer be in effect.

K. Recording of Approvals

The following permits and approvals shall be recorded in the public records of Delta County at the applicant's expense: Minor Final Plats, Final Plats, Conditional Use Approvals, Development Agreements, Improvements Agreements, and Reimbursement Agreements.

L. Effect of Approvals

- 1. **Generally.** It is the intent of the Board of County Commissioners that development approved pursuant to this Code be carried out in a timely manner pursuant to the specifications, terms, and conditions of approval; and that the steps within each approval process be carried out with diligence.
- 2. Effect of Approval or Permit.

- a. Approval of an application means that the County approves the particular use, plan, or other specific activity for which the approval was granted. Physical development of land may require a sequence of related (and increasingly detailed) approvals.
- b. Supplemental materials that are provided in support of an approval become part of the approval unless otherwise noted in the approval itself.
- c. Approvals and permits may be transferred to a subsequent owner of the property for which the approval or permit was issued, unless the approval or permit is specifically designated as non-transferable by condition of approval. Transferred permits shall continue to be valid for their full original terms, and the transferee may apply for an amendment to the approval or permit in the same manner as the original applicant.

M. Duration of Approvals

- 1. **Approvals.** Except as provided in subsections (2) and (3), below, administrative approvals and approvals through public hearings shall expire one year from the date of approval if they are not utilized.
- 2. **Development Agreements.** A development agreement is valid for the term set out in the development agreement.
- Approvals That Do Not Lapse. Rezonings, vacations or abandonments of easements or right-of-way, text amendments, Master Plan amendments, and administrative appeals do not lapse.

N. Extensions of Approvals

- 1. **Generally.** The term of permits and approvals may be extended by written request according to the standards and procedures of this.
- 2. Timing of Application for Extension.
 - a. Written requests for extensions shall be received not later than 30 days prior to the expiration of the permit or approval.
 - b. Untimely requests for extensions will not be granted unless it is demonstrated that extraordinary circumstances (*e.g.*, an unusual severe weather event) justify the request. However, expired permits and approvals cannot be extended.
- 3. **Extensions for Extraordinary Circumstances.** The Board of County Commissioners may, by resolution, extend the term of all permits and approvals County-wide or in designated areas of the County in response to extraordinary circumstances, such as flood, wildfire, tornado, or other natural or man-made disaster which makes it temporarily infeasible to commence or continue with construction. The period of such extensions shall be determined by the Board of County Commissioners.
- 4. **Administrative Extensions.** Unless otherwise provided in the permit or approval, the Director may grant one extension of any permit or approval for a period not to exceed the

12 months. Such extensions may be granted upon timely written request with good cause shown.

5. Extensions after Hearing.

- a. Unless otherwise provided in the permit or approval, a hearing is required for:
 - 1) Extensions for terms that are longer than those which can be granted by the Director pursuant to subsection (4), above; and
 - 2) Second (and subsequent) extensions.
- b. Extensions of discretionary permits and approvals pursuant to this subsection shall be heard by the body that granted the original approval. Extensions of administrative permits and approvals pursuant to subsection (5) (a) 2., above, shall be heard by the Planning Commission.
- c. Extensions may be granted after hearing if it is demonstrated that:
 - 1) There is good and reasonable cause for the request; and
 - 2) The Applicant has provided reasonable assurances that it will perform (or cause to be performed) the work authorized by the permit or approval within the extended term.
- 6. **Extensions Pursuant to Permit or Approval Terms.** If a method of extension is provided within a permit, approval, or related development agreement between the applicant and the County, then such method of extension shall supersede this with respect to said permit, approval, or related agreement.

7. Effect of Appeals, Litigation, or Mediation.

- a. If there is an appeal, litigation, or mediation during the term of an approval granted by the County that limits the applicant's ability to use or develop land pursuant to the permit or approval, then the term shall be tolled for the duration of the appeal, litigation, or mediation, and the date shall be recalculated upon conclusion of the appeal, litigation, or mediation.
- b. The new expiration date shall be established by adding the number of days that the approval would have remained valid before the appeal, litigation, or mediation commenced to the date the appeal, litigation, or mediation was concluded by:
 - 1) The expiration of the subsequent appeal period after final judgment or order in the initial appeal or litigation, or, if no appeal is available, after issuance of the final judgment or order; or
 - 2) The termination of mediation by resolution of the conflict or impasse.
- c. This subsection does not apply to litigation regarding the enforcement of Delta County ordinances resolutions, including this Code.

O. Correction of Approvals

1. **Generally.** Permits and approvals may be corrected pursuant to this.

- 2. **Correction of Scrivener's Errors.** Permits and approvals, including plats, may be corrected by the Director or upon application to the Director as follows:
 - a. *Generally.* The Director may approve an application to reform a scrivener's error in a development approval, including an error in an application or notice, which error causes the permit or approval to inaccurately reflect the decision-maker's intent, and where it is demonstrated that:
 - 1) The correction does not include a change of judgment, policy, or prior intent of the decision-maker;
 - 2) The reformation of the permit or approval is essential to ensure that the documentation reflects the intent and decision of the decision-maker;
 - The record, including, but not limited to, the staff recommendation, minutes, and motion, evidences the clear intent of the decision-maker;
 - 4) The substance of the decision was clearly evident at the time of the decision, and there was no intent to deceive the public or the decision-maker on the part of the current applicant at any time;
 - 5) Failure to approve the reformation would lead to an unjust result;
 - 6) The error in the development approval did not mislead anyone in a way that would cause them to be prejudiced by the reformation; and
 - 7) Any errors related to public notice did not affect the legal sufficiency of the required notice.
 - b. *Correction within 30 Days*. In the alternative, the Director, within 30 days of the decision on an application for development approval, may correct a clerical or scrivener's error in the development approval if:
 - 1) The error is not related to public notice;
 - 2) The error causes the approval, as written, to inaccurately reflect the clear decision of the decision-maker; and
 - 3) The Director promptly notifies the applicant and the decision-maker regarding the corrections.
- 3. **Effect on Approval.** A permit or approval that is modified pursuant to this shall relate back to the date of the corrected approval, such that the effective date of the corrected language shall be deemed to be the same as the effective date of the original approval.

P. Denials

The denial of any plat, plan, or agreement shall be based only on a failure to conform to the requirements of this Code. The denial of a plat, plan, or agreement shall be supported by written findings specifying the provisions that the plat, plan, or agreement failed to address or satisfy.

Chapter 9. Approvals and Denials

Section 1. Approvals and Denials

A. Recording of Approvals

The following permits and approvals shall be recorded in the public records of Delta County at the applicant's expense: Minor Final Plats, Final Plats, Conditional Use Approvals, Development Agreements, Improvements Agreements, and Reimbursement Agreements.

B. Effect of Approvals

1. **Generally.** It is the intent of the Board of County Commissioners that development approved pursuant to this Code be carried out in a timely manner pursuant to the specifications, terms, and conditions of approval; and that the steps within each approval process be carried out with diligence.

2. Effect of Approval or Permit.

- a. Approval of an application means that the County approves the particular use, plan, or other specific activity for which the approval was granted. Physical development of land may require a sequence of related (and increasingly detailed) approvals.
- b. Supplemental materials that are provided in support of an approval become part of the approval unless otherwise noted in the approval itself.
- c. Approvals and permits may be transferred to a subsequent owner of the property for which the approval or permit was issued, unless the approval or permit is specifically designated as non-transferable by condition of approval. Transferred permits shall continue to be valid for their full original terms, and the transferee may apply for an amendment to the approval or permit in the same manner as the original applicant.

C. Duration of Approvals

- 1. **Approvals.** Except as provided in subsections (2) and (3), below, administrative approvals and public hearing approvals shall expire one year from the date of approval if they are not utilized.
- 2. **Development Agreements.** A development agreement is valid for the term set out in the development agreement.
- 3. **Approvals That Do Not Lapse.** Rezonings, vacations or abandonments of easements or rights-of-way, text amendments, Master Plan amendments, and administrative appeals do not lapse.

D. Extensions of Approvals

1. **Generally.** The term of permits and approvals may be extended by written request according to the standards and procedures of this.

2. Timing of Application for Extension.

- a. Written requests for extensions shall be received no later than 30 days prior to the expiration of the permit or approval.
- b. Untimely requests for extensions will not be granted unless it is demonstrated that extraordinary circumstances (*e.g.*, an unusual severe weather event) justify the request. However, expired permits and approvals cannot be extended.
- 3. **Extensions for Extraordinary Circumstances.** The Board of County Commissioners may, by resolution, extend the term of all permits and approvals County-wide or in designated areas of the County in response to extraordinary circumstances, such as flood, wildfire, tornado, or other natural or man-made disaster which makes it temporarily infeasible to commence or continue with construction. The period of such extensions shall be determined by the Board of County Commissioners.
- 4. **Administrative Extensions.** Unless otherwise provided in the permit or approval, the Director may grant one extension of any permit or approval for a period not to exceed the 12 months. Such extensions may be granted upon timely written request with good cause shown.

5. Extensions after Hearing.

- a. Unless otherwise provided in the permit or approval, a hearing is required for:
 - 1) Extensions for terms that are longer than those which can be granted by the Director pursuant to subsection (4), above; and
 - 2) Second (and subsequent) extensions.
- b. Extensions of discretionary permits and approvals pursuant to this subsection shall be heard by the body that granted the original approval. Extensions of administrative permits and approvals pursuant to subsection (5) (a) 2., above, shall be heard by the Planning Commission.
- c. Extensions may be granted after hearing if it is demonstrated that:
 - 1) There is good and reasonable cause for the request; and
 - The applicant has provided reasonable assurances that it will perform (or cause to be performed) the work authorized by the permit or approval within the extended term.
- 6. **Extensions Pursuant to Permit or Approval Terms.** If a method of extension is provided within a permit, approval, or related development agreement between the applicant and the County, then such method of extension shall supersede this with respect to said permit, approval, or related agreement.
- 7. Effect of Appeals, Litigation, or Mediation.
 - a. If there is an appeal, litigation, or mediation during the term of an approval granted by the County that limits the Applicant's ability to use or develop land pursuant to the permit or approval, then the term shall be tolled for the duration of the appeal,

- b. The new expiration date shall be established by adding the number of days that the approval would have remained valid before the appeal, litigation, or mediation commenced to the date the appeal, litigation, or mediation was concluded by:
 - 1) The expiration of the subsequent appeal period after final judgment or order in the initial appeal or litigation, or, if no appeal is available, after issuance of the final judgment or order; or
 - 2) The termination of mediation by resolution of the conflict or impasse.
- c. This subsection does not apply to litigation regarding the enforcement of Delta County ordinances or resolutions, including this Code.

E. Correction of Approvals

- 1. **Generally.** Permits and approvals may be corrected pursuant to this.
- 2. **Correction of Scrivener's Errors.** Permits and approvals, including plats, may be corrected by the Director or upon application to the Director as follows:
 - a. *Generally.* The Director may approve an application to reform a scrivener's error in a development approval, including an error in an application or notice, which error causes the permit or approval to inaccurately reflect the decision-maker's intent, and where it is demonstrated that:
 - 1) The correction does not include a change of judgment, policy, or prior intent of the decision-maker;
 - 2) The reformation of the permit or approval is essential to ensure that the documentation reflects the intent and decision of the decision-maker;
 - The record, including, but not limited to, the staff recommendation, minutes, and motion, evidences the clear intent of the decision-maker;
 - 4) The substance of the decision was clearly evident at the time of the decision, and there was no intent to deceive the public or the decision-maker on the part of the current applicant at any time;
 - 5) Failure to approve the reformation would lead to an unjust result;
 - 6) The error in the development approval did not mislead anyone in a way that would cause them to be prejudiced by the reformation; and
 - 7) Any errors related to public notice did not affect the legal sufficiency of the required notice.
 - b. *Correction within 30 Days*. In the alternative, the Director, within 30 days of the decision on an application for development approval, may correct a clerical or scrivener's error in the development approval if:
 - 1) The error is not related to public notice;

- 2) The error causes the approval, as written, to inaccurately reflect the clear decision of the decision-maker; and
- 3) The Director promptly notifies the applicant and the decision-maker regarding the corrections.
- 3. **Effect on Approval.** A permit or approval that is modified pursuant to this shall relate back to the date of the corrected approval, such that the effective date of the corrected language shall be deemed to be the same as the effective date of the original approval.

F. Denials

The denial of any plat, plan, or agreement shall be based only on a failure to conform to the requirements of this Code. The denial of a plat, plan, or agreement shall be supported by written findings specifying the provisions that the plat, plan, or agreement failed to address or satisfy.

Section 2. Continuances and Withdrawal

- 1. Continuances.
 - a. *At Applicant's Request*. Requests for continuance by the applicant of any proceeding called for in this Code may be granted at the discretion of the body holding the public meeting or public hearing. If granted, the applicant shall pay all additional costs associated with the rescheduling of the proceeding.
 - b. *At County's Initiative.* No public hearing shall continue for a period of more than 40 days from the date of commencement without the written consent of the applicant.
- 2. **Withdrawal.** Any application may be withdrawn, either in writing or on the record, prior to or during the meeting or hearing at which the application is considered, provided that it is withdrawn before official action is taken on the application.

Section 3. Successive Applications

- 1. **Generally.** It is the policy of the County not to hear successive applications for the same approval or permit after a substantially similar application is denied. The limitations of this prevent the consideration of successive applications.
- 2. **Time Required Between Substantially Similar Applications.** If an application for a permit or approval is denied, a substantially similar application will not be accepted for:
 - a. Six months from the date of denial in the case of administrative permits; and
 - b. 12 months from the date of denial for all other permits or approvals.
- 3. **Exceptions to Successive Application Restrictions.** The Director may allow exceptions to this if there has been a material change of circumstances that justifies consideration of a substantially similar application. By way of example and not limitation:
 - a. If a spacing requirement was the reason for the denial, and the use from which spacing is required moved away; or

b. If a subsequent amendment to this Code affects the application in a manner that could allow for its approval or approval with conditions.

Chapter 10. Administrative Modifications, Variances, Boundary **Adjustments**

Section 1. Administrative Modifications

A. Administrative Modifications and Reasonable Accommodations

- 1. **Generally.** The purpose of this is to provide a process to allow minor variations to dimensional or numerical standards of this Code in order to:
 - a. Facilitate efficiency in the development review and approval process;
 - b. Facilitate development in accordance with development applications that have received final approval; and
 - c. Allow for reasonable accommodations for disabled persons as required by Federal law.
- 2. **Authority of Director.** The Director may approve, approve with conditions, or deny administrative modifications or reasonable accommodations for any approvals and permits originally approved administratively, and for legally nonconforming development. This does not apply to situations where different amendment or modification procedures are established in this Code.

3. Standards for Administrative Modifications.

- a. Setbacks. The Director may approve administrative modifications to setbacks upon a finding that:
 - 1) The reduction of a setback is not more than 25 percent of the required setback:
 - 2) The reduction of the setback will not reduce the spacing from one use to another where such spacing is required;
 - 3) The reduction of the setback is not used to change setback requirements that are imposed to ensure compliance with Chapter 4 of this Code.
- b. Lot Area or Lot Width. The Director may approve an administrative modification to lot area or lot width, or both, on a minor final plat in accordance with Chapter 3, Section 1, *Lot Dimensions by Zoning District*.
- c. Limitations. No administrative modification may be approved under this subsection (c) if:
 - 1) The proposed modification would require an amendment to a previously executed agreement between the applicant and the County, or modify a condition or restriction placed on the subject property by the County (unless the agreement is amended or the condition or restriction removed):

- 2) The variation would adversely affect reasonable development expectations related to, or the present use and enjoyment of, adjacent land;
- 3) The variation would create a material negative impact on public health or safety; or
- 4) The variation would result in an encroachment that is prohibited by an easement, unless the impacted easement holders have submitted a written authorization for the encroachment.
- 4. Reasonable Accommodations. The Director may authorize a reasonable accommodation in order to allow for the administrative modification of standards of this Code in order to afford a disabled person equal opportunity to use and enjoy a dwelling, compared to a person who is not disabled, in accordance with applicable Federal Law.
- 5. **De Minimus Modifications.** If a proposed improvement is so minor in terms of the overall development as to have no impact on the other elements of the approved development or adjacent property, as determined by the Director, such site improvement shall not require an administrative variation. Upon the property owner's request, the Director shall recognize in writing that a proposed improvement is de minimus. The de minimus exception shall not be used in a manner such that its cumulative effect is to circumvent the application of this Code.

Section 2. Variances

A. Variances

1. **Generally.** The Board of Adjustment ("BOA") may authorize variances from the requirements of this Code, subject to terms and conditions fixed by the BOA. A variance from the terms of this Code shall be considered an extraordinary remedy, and the limitations set forth in subsection (2), below are intended to constrain the BOA's power to authorize variances.

2. Standards and Limitations.

- a. No variance shall be authorized unless the BOA finds all of the following:
 - 1) Due to the exceptional narrowness, shallowness, or shape of the subject property on the effective date of this Code, or exceptional topographic conditions, or other extraordinary and exceptional situation or condition of the subject property, the strict application of a regulation in this Code would result in peculiar and exceptional practical difficulties to, or exceptional and undue hardship upon, the owner of the subject property;
 - 2) A variance from the strict application of the regulation at issue would relieve such difficulties or hardship; and
 - 3) The requested variance would not create substantial detriment to the public good or substantially impair the intent and purpose of this Code.

- b. In determining whether difficulties to, or hardship upon, the owner of a subject property exist, as used in subsection (2)(a)1., above, the adequacy of access to sunlight for solar energy devices installed on or after January 1, 1980, is a permissible consideration.
- c. Neither a nonconforming use of neighboring lands or structures in the same zoning district, nor a permitted or nonconforming use of lands or structures in other zoning districts shall be grounds for the issuance of a variance.
- d. Under no circumstances shall the BOA grant a variance to allow a use that is prohibited by this Code in the zoning district in which the subject property is located.
- 3. **Conditions of Approval.** In granting any variance, the BOA may prescribe appropriate conditions and safeguards in conformity with this Code and the Master Plan and particularly the standards set forth in this. Violation of such conditions and safeguards, when made a part of the terms under which the variance is granted, shall be deemed a violation of this Code and punishable as provided in Chapter 17, *Enforcement*.
- 4. **Variances Run with the Land.** Every variance shall transfer and run with the land.
- 5. **No Precedent.** The granting of any variance shall not constitute or be construed as a precedent, ground or cause for any other variance.

Section 3. Boundary Adjustments

A. Boundary Adjustment:

- 1. **Generally.** Intended for adjustments or revisions of established, undisputed, existing boundary lines between parcels not previously subdivided, and where such adjustment does not result in the creation of an additional lot less than 35 acres.
- 2. Standards and Limitations.
 - a. For the transfer of ownership from one owner to another, all parties must acknowledge their agreement to permanently adjust a boundary lines(s) by their signature on the final plat for the boundary line adjustment. All signatures must be notarized.
 - b. The surveyor shall certify that new lots less than 35 acres are being created as a result of the boundary adjustment.

B. Process & Authority.

- 1. Parties interested in a boundary adjustment shall:
 - a. Complete an application provided by the Planning Department
 - b. Provide a draft plat from the applicant's surveyor showing the existing boundary and the proposed boundary adjustment of all affected parcels.
- 2. The Director shall review the proposed boundary adjustment to verify that no new lots are being created, and that no violations of this code are being created.
- 3. The Director shall forward the draft plat to the County Surveyor who shall review the plat for accuracy.
- 4. Once approved by the County Surveyor, the plat shall be recorded with the notarized

- signatures of all property owners, their surveyor, the mortgage company if applicable and the County Surveyor.
- 5. New deeds describing all affected lots shall be recorded with the approved plat.

Chapter 11. NONCONFORMITIES; DEVELOPMENT REVIEW BODIES AND PROCEDURES

Section 1. Nonconformities

A. Purpose and Application of Division

1. Purpose of Division.

- a. *Generally*. The application of this Code to existing development may create circumstances in which existing land uses, buildings, structures, lighting, or parking areas do not strictly conform to the Code's requirements. For existing lots or development (including uses, buildings, and structures) that are accordingly "legally nonconforming," this Division sets out equitable rules for whether, when, and how the regulations of this Code apply.
- b. *Conversion of Nonconformities*. Generally, nonconforming uses, buildings, and structures are not allowed to be enlarged, expanded, increased, or used as grounds for adding other uses, buildings, or structures that are now not allowed in the same zoning district. This Division provides standards by which minor nonconforming uses can be made "conforming" through a public hearing process.
- c. Reduction of Nonconformities. It is the policy of the County to encourage reinvestments in property that increase its value and utility and reduce its external impacts. Since bringing a developed parcel into full compliance with this Code may involve costs that may discourage reinvestment, subsection (D), Other Physical Nonconformities, provides a set of thresholds for determining when new construction or modifications to development trigger a requirement for increasing conformity with the various requirements of this Code.

2. Application of Division.

- a. Generally. This Division applies to uses, buildings, structures, lighting, and parking areas that were lawfully established, constructed, installed, planted, or created prior to the effective date of this Code, but do not conform to the requirements of this Code.
- b. *Effect of Division*. Nothing in this Division shall be interpreted to require a change in plans, construction, or designated use of any building, the construction of which commenced prior to the effective date of this Code or subsequent amendment, provided that construction.
- c. *Changes of Ownership*. Nothing in this Division shall be construed to affect or restrict changes in ownership, nor shall changes in ownership affect the application of any of the requirements of this Division.

d. *Evidence of Status*. Evidence that a nonconforming situation is a legal nonconformity and not a violation of this Code shall be submitted by the owner of the property or use upon request of the Director.

3. Exceptions to Division.

- a. *Existing Lots*. Lots of record that were created prior to the effective date of this Code are "conforming", regardless of their lot area, lot width, frontage, or zoning district.
- b. *Approved Uses*. Land uses that were approved pursuant to a specific development approval pursuant to the Specific Development Regulations that were in effect prior to the effective date of this Code are "conforming," provided that they continue to adhere to all applicable conditions of the approval.
- c. *Vested Rights*. This Division does not apply to site-specific development plans for which rights are vested, during the period of vested rights.
- d. *Natural Shifts of Zoning District Boundaries*. If a zoning district boundary changes as a result of a change in location of a river, stream, or ditch channel centerline, other natural boundary-defining feature, or road, such change of boundary does not render existing development nonconforming.
- e. Taking for Public Use. Any nonconformity of a building, structure, or parking area that is expressly created or caused by a conveyance of privately-owned land to a federal, state, or local government to serve a public purpose is conforming for the purposes of this Code, and is not subject to limitations in this Division. This exemption applies in cases where private land is obtained by a governmental entity for a public purpose, through condemnation, threat of condemnation, or otherwise, when that transaction creates a nonconformity in the remainder subject property in terms of setback, parking area, or other standards of this Code. However, this exemption does not apply to right-of-way dedication or other public conveyances of land required by the County in the course of subdivision, site plan, or other development approvals.

4. Unlawful Uses, Buildings, or Structures.

- a. Generally. This Division does not allow for the perpetuation of unlawful development. Such development is not "legally nonconforming," but instead, "unlawful," and is subject to all of the provisions of this Code (including enforcement provisions) and any other applicable law.
- b. Conversion to Lawful Use. If unlawful development becomes conforming on the effective date of this Code or any amendments thereto, then it shall be considered lawful development from that date forward, without prejudice to remedies that may be available to the County for the period that the development was unlawful.

B. Nonconforming Uses

- 1. **Generally.** This applies to lawfully nonconforming uses.
- 2. Continuation of Nonconforming Use.

- a. *Generally*. Subject to the provisions of this, a nonconforming use may be continued and maintained in reasonable repair, but shall not be altered or extended. The extension of a nonconforming use to a portion of a building or structure that was arranged or designed for the nonconforming use at the time of adoption of this Code is not an extension of a nonconforming use.
- b. *Casualty Loss*. If the building or structure in which a nonconforming use is conducted is damaged to the extent that the cost of repair exceeds 50 percent of the appraised value of the subject property (including the building) for tax purposes, then the nonconforming use of the property shall not be resumed.
- 3. **Change of Nonconforming Use.** If a nonconforming use is changed to a different use, the new use shall be a use that conforms to the regulations of the zoning district in which the use is located. After such change, all future use of the subject property shall comply with applicable provisions of this Code.
- 4. **Discontinuance of Nonconforming Use.** If a nonconforming use is discontinued from use for a period of 12 months, further use of the subject property shall conform to the requirements of this Code.

C. Nonconforming Buildings or Structures

- 1. **Generally.** This applies to lawfully nonconforming buildings or structures.
- 2. **Modifications to Nonconforming Building or Structure.** A building or structure that contains a conforming use, but is nonconforming as to the applicable bulk requirements of this Code, may be altered or extended, provided that the alteration or extension does not increase the degree of nonconformity with this Code.
- 3. **Completion of Building or Structure.** Nothing contained in this shall require any change in the plans, construction, alteration, or designated use of a building for which construction work has commenced prior to the effective date of this Code. Such buildings may be completed in accordance with plans, provided that completion of the buildings is diligently pursued.
- 4. Damage to Nonconforming Building or Structure.
 - a. Cost of Repair is 50 Percent or More of Appraised Value. If a nonconforming building or structure is damaged to the extent that the cost of repair is 50 percent or more of the appraised value of the subject property (including the building) for tax purposes, then future construction on the subject property shall conform to the requirements of this Code.
 - b. Cost of Repair is Less than 50 Percent of Appraised Value. If the cost of repair is less than 50 percent of the appraised value of the subject property (including the building) for tax purposes, then restoration is allowed, provided that it is commenced within 12 months after the damage and completed within 18 months after commencement.

D. Other Physical Nonconformities

1. Conforming Uses with Physical Nonconformities.

- a. *Generally*. A use that is allowed as-of-right or permitted by Chapter 2, Section 2, *Land Use by Zoning District*, or that meets all applicable limited use standards (in the case of a limited use) or conditional use standards (in the case of a conditional use), may be established, continued, maintained, modified, enlarged, or extended, even if other nonconformities are present on the subject property, such as:
 - 1) The use occupies a nonconforming building;
 - 2) The use occupies or otherwise utilizes a nonconforming structure;
 - 3) The use is illuminated by nonconforming lighting; or
 - 4) The use has nonconforming parking.
- b. No Implied Waivers. The authorization in subsection (a) (1), above, shall not be construed as a waiver of the requirements of this Code, or of this Division with respect to the nonconformities that are present on the subject property.
 Modifications to nonconforming buildings, structures, lighting, or parking may require correction or partial correction of physical nonconformities.

2. Nonconforming Encroachments on Sensitive Lands.

- a. *Generally*. Buildings and structures that encroach upon sensitive lands shall not be modified or expanded in ways that increase their impacts on the sensitive lands.
- b. *Change of Use*. Modifications to nonconforming landscaping or buffering are not required if the use of a building changes from one use to another without further changes to the subject property or the exterior of the building, unless the change of use requires limited or conditional use approval, in which case the conditions for approval may include requirements for avoidance or mitigation of impacts to sensitive lands.

3. Nonconforming Lighting.

- Building Expansions, Parking Improvements, and Expansions of Existing Uses.
 - 1) If an existing building, parking lot, or use is expanded or improved, new or relocated lighting shall be required to meet the requirements of Chapter 4, Section 7 (H), Exterior Lighting.
 - 2) Existing lighting shall be brought into compliance with Chapter 4, Section 7 (H), *Exterior Lighting*, when:
 - i. A building is expanded such that its floor area grows by 25 percent or more; or
 - ii. With respect to parking lot lighting, the land area occupied by a parking lot increases by more than 10 percent.

- b. *Change of Use.* Modifications to nonconforming lighting are not required if the use of a building changes from one use to another without further changes to the site or the exterior of the building, unless:
 - 1) A change of use requires additional parking, in which case the parking that is provided to meet that requirement must also comply with the standards in Chapter 4, Section 7 (H), Exterior Lighting; or
 - 2) A change of use requires limited or conditional use approval, in which case the conditions for approval may include requirements for lighting upgrades.

4. Nonconforming Parking.

- a. *Building Expansions and Expansions of Existing Uses*. If an existing building or use is expanded, additional parking is required only in proportion to the new area of the building or use.
- b. *Change of Use*. If the use of a building changes, resulting in a net additional demand for parking, then the number of new parking spaces that are required shall be calculated as the lesser of:
 - 1) The required parking for the new use according to Chapter 4, Section 3, *Parking*; or
 - 2) (Number of existing parking spaces) + ((number of parking spaces required for the new use) (number of parking spaces required for the existing use))
- c. *Redevelopment*. If an existing building is redeveloped, parking shall be brought into conformity with this Code.

Chapter 12. Appeals

Section 1. Appeals

A. Administrative Appeals to Board of Adjustment

- 1. **Generally.** The Board of Adjustment ("<u>BOA</u>") shall hear and decide appeals where it is alleged that there is an error in any order, requirement, decision or determination made by the Director in the administration of this Code. The BOA may reverse or affirm, wholly or partly, or may modify the order, requirement, decision or determination as ought to be made; where the BOA finds that the Director acted:
 - a. Without clear and convincing evidence to support the order, requirement, decision or determination; or
 - b. Beyond the Director's authority.
- 2. **Timing.** Appeals made to the BOA must be made in writing and filed with the Director within 30 days following the action or decision of the Director from which the appeal is taken.
- 3. **Automatic Stay; Exception.** An appeal from an order, requirement, decision or determination made by the Director shall stay all proceedings unless the Director certifies that such stay would cause imminent peril to life or property. The BOA shall consider the appeal within forty-five (45) days of the filing of the appeal.
- 4. Supermajority Vote Required.

B. Administrative Appeals to Board of County Commissioners

- 1. **Generally.** The Board of County Commissioners shall hear and decide appeals where it is alleged that there is an error in any order, requirement, decision or determination made by the Planning Commission in the administration of this Code.
- 2. **Parties to Appeal.** Any person or persons who are aggrieved by the decision of the Planning Commission may file an appeal. If the appeal is not brought by the applicant, the applicant shall be promptly notified that the applicant is a party to the appeal and has a right to participate in the processing of the appeal.
- 3. **Form of Relief.** The Board of County Commissioners may reverse or affirm, wholly or partly, or may modify the order, requirement, decision or determination as ought to be made; where the Board of County Commissioners finds that the Planning Commission acted:
 - a. Without clear and convincing evidence to support the order, requirement, decision or determination;
 - b. In error as to the interpretation of the applicable requirements of this Code; or
 - c. Beyond its authority.

4. **Timing.** Appeals made to the Board of County Commissioners must be made in writing and filed with the Director within 21 days following the action or decision of the Planning Commission from which the appeal is taken.

Chapter 13. ENFORCEMENT AND REMEDIES

Section 1. Violations and Remedies

A. Nature of Remedies

- 1. **Generally.** The remedies provided in this Code, whether administrative, civil, or criminal, shall be non-exclusive and cumulative, and shall be in addition to any other remedy provided by law.
- 2. **Each Day a Separate Offense.** Each day that a violation exists constitutes a separate offense.

B. Administrative Remedies

No permits to do work in the public right-of-way, County Road access permits, or other approvals or permits or address assignments will be issued that are applicable to or for the benefit of any property found to be in violation of this Code, any applicable statute or regulation until said violation has been cured or terminated, except in instances when road right-of-way or other lands for public purposes are established without the necessity of subdividing adjoining lands. Refusal to issue any such permit shall not be considered an exclusive remedy. The County, in addition to any other remedies provided in this document or by law, may institute judicial proceedings to prevent, enjoin, abate, or remove such violations.

C. Subdivision Violations and Remedies

1. Unlawful Subdivision.

- a. No person shall subdivide any parcel of land which is located in unincorporated Delta County into two or more parcels except in compliance with this Code, unless all parcels created by the division contain thirty-five (35) acres or more or as allowed for cluster developments in accordance with Section 30-28-401 et. seq. C.R.S.
- b. No lot within a subdivision created prior to the effective date of this document or approved by the Board of County Commissioners under the provisions of this document shall be further divided, rearranged, or reduced in area, nor shall the perimeter boundaries of any subdivision, or any lot within a subdivision, be altered in any manner without the approval of the Board of County Commissioners as provided for in this document.

2. Unlawful Conveyance.

a. No person shall offer for recording, in the office of the County Clerk and Recorder, a deed or contract for deed or installment land contract conveying or agreeing to convey a parcel of land less than thirty-five (35) acres, or interest therein, unless such a parcel of land has been subdivided or otherwise created in compliance with the rules set forth in this document or in compliance with previous regulations.

- b. No person shall transfer legal or equitable title or sell any subdivided land less than thirty-five (35) acres before a final plat for such subdivided land has been approved by the Board of County Commissioners and recorded or filed in the office of the County Clerk and Recorder.
- In compliance with C.R.S. § 38-28-110 (4) Any subdivider, or agent of a subdivider, who transfers legal or equitable title or sells any subdivided land before a final plat for such subdivided land has been approved by the Board of County Commissioners and recorded or filed in the office of the County Clerk and Recorder is guilty of a misdemeanor and, upon conviction thereof, shall be punished by a fine of not more than one-thousand dollars (\$1,000) nor less than five-hundred dollars (\$500) for each parcel of or interest in subdivided land which is sold. All fines collected under this paragraph (1) shall be credited to the general fund of the County. No person shall be prosecuted, tried, or punished under this paragraph (1) unless the indictment, information, complaint, or action for the same is instituted prior to the expiration of eighteen months after the recordation or filing in the office of the County Clerk and Recorder of the instrument transferring or selling such subdivided land. The Board of County Commissioners may provide for the enforcement of subdivision regulations by means of withholding building permits. No plat for subdivided land shall be approved by the Board of County Commissioners unless at the time of the approval of platting the subdivider provides the certification of the County Treasurer's office that all ad valorem taxes applicable to such subdivided land, for years prior to that year in which approval is granted, have been paid.
- d. The Board of County Commissioners of the County in which the subdivided land is located has the power to bring an action to enjoin any subdivider from selling subdivided land before a final plat for such subdivided land has been approved by the Board of County Commissioners.

D. Land Use Planning Violations and Remedies

- 1. In accordance with C.R.S. § 38-28-124(1)(a) it is unlawful to erect, construct, reconstruct, or alter any building or structure in violation of any regulation in, or of any provisions of, any zoning resolution, or any amendment thereof, enacted or adopted by the Board of County Commissioners under the authority of this part (1). Any person, firm, or corporation violating any such regulation, provision, or amendment thereof, or any provision of this part (1) is guilty of a misdemeanor and, upon conviction thereof, shall be punished by a fine of not more than one-hundred dollars (\$100), or by imprisonment in the County jail for not more than ten days, or by both such fine and imprisonment. Each day during which such illegal erection, construction, reconstruction, or alteration continues shall be deemed a separate offense.
- 2. In accordance with C.R.S. § 38-28-124(1)(b) it is unlawful to use any building, structure, or land in violation of any regulation in, or of any provision of, any zoning resolution, or any amendment thereto, enacted or adopted by any Board of County Commissioners under the authority of this part (1). Any person, firm, or corporation violating any such regulation, provision, or amendment thereof is guilty of a misdemeanor and, upon conviction thereof, shall be punished by a fine of not more than one-hundred dollars (\$100), or by

imprisonment in the County jail for not more than ten days, or by both such fine and imprisonment. Each day during which such illegal use of any building, structure, or land continues shall be deemed a separate offense.

Page 160

- 3. In accordance with C.R.S. § 38-28-124(2) in case any building or structure is or is proposed to be erected, constructed, reconstructed, altered, or used, or any land is or is proposed to be used, in violation of any regulation or provision of any zoning resolution, or amendment thereto, enacted or adopted by any Board of County Commissioners under the authority granted by this part (1), the County Attorney of the County in which such building, structure, or land is situated, in addition to other remedies provided by law, may institute an injunction, mandamus, abatement, or other appropriate action or proceeding to prevent, enjoin, abate, or remove such unlawful erection, construction, reconstruction, alteration, or use. In the event that there is no County Attorney or in the event that the Board of County Commissioners deems it appropriate, the Board of County Commissioners may appoint the District Attorney of the Judicial District to perform such enforcement duties in lieu of the County Attorney.
- 4. In accordance with C.R.S. § 38-28-124.5 (1) it is unlawful to erect, construct, reconstruct, alter, or use any building, structure, or land in violation of any regulation in, or of any provisions of, any zoning resolution or any amendment thereof, enacted or adopted by the Board of County Commissioners under the authority of this part (1). In addition to any penalties imposed pursuant to section 30-28-124, any person, firm, or corporation violating any such regulation, provision, or amendment thereof or any provision of this part (1) may be subject to the imposition, by order of the county court, of a civil penalty in an amount of not less than five-hundred dollars (\$500) nor more than one-thousand dollars (\$1,000). It is within the discretion of the County Attorney to determine whether to pursue the civil penalties set forth in this section, the remedies set forth in section 30-28-124, or both. Each day after the issuance of the order of the County court during which such unlawful activity continues shall be deemed a separate violation and shall, in accordance with the subsequent provisions of this section, be the subject of a continuing penalty in an amount not to exceed one-hundred dollars (\$100) for each such day. Until paid, any civil penalty ordered by the County court and assessed under this subsection (1) shall, as of recording, be a lien against the property on which the violation has been found to exist. In case the assessment is not paid within thirty days, it may be certified by the County Attorney to the County Treasurer, who shall collect the assessment, together with a ten percent penalty for the cost of collection, in the same manner as other taxes are collected. The laws of this state for assessment and collection of general taxes, including the laws for the sale and redemption of property for taxes, shall apply to the collection of assessments pursuant to this subsection (1). Any lien placed against the property pursuant to this subsection (1) shall be recorded with the Clerk and Recorder of the County in which the property is located.
- 5. In accordance with C.R.S. § 38-28-124.5 (2) in the event any building or structure is erected, constructed, reconstructed, altered, or used or any land is used in violation of any regulation or provision of any zoning resolution, or amendment thereto, enacted or adopted by any Board of County Commissioners under the authority granted by this part (1), the County Attorney of the County in which such building, structure, or land is situated, in addition to other remedies provided by law, may commence a civil action in County court

for the County in which such building, structure, or land is situated, seeking the imposition of a civil penalty in accordance with the provisions of this section.

Chapter 14. MEASUREMENTS, CALCULATIONS, RULES OF CONSTRUCTION, ACRONYMS AND DEFINITIONS

Section 1. MEASUREMENTS, CALCULATIONS, RULES OF CONSTRUCTION, ACRONYMS AND DEFINITIONS

A. Lot Area

Lot area is the area contained within the boundaries of a lot.

B. Lot Dimensions

- 1. **Lot Frontage.** Lot frontage is the length of the lot line that is coterminous with a road right-of-way.
- 2. **Lot Width.** Lot width is the distance between side lot lines, measured between the points where the front setback line intersects opposite side lot lines.
- 3. **Lot Depth.** Lot depth is the shortest distance between the front lot line and the rear lot line.

C. Setbacks

Setbacks are measured as offset distances from property lines.

D. Rules of Construction

- 1. **Generally.** For the purposes of this Chapter and unless the context clearly indicates otherwise, certain terms and words used herein shall be interpreted as follows:
 - a. The present tense includes the future tense;
 - b. The singular number includes the plural and the plural number includes the singular;
 - c. The words shall and must are mandatory and the word may is permissive;
 - d. The words used or occupied include the words intended, designed or arranged to be used or occupied; and
 - e. The word lot includes the words plot or parcel.
- 2. **Cross-References.** Unless otherwise explicitly stated as to a particular cross-reference in this Code:
 - a. Cross-references to Federal law (e.g., the AMERICANS WITH DISABILITIES ACT) or regulations, State statutes or regulations, or County ordinances, resolutions, or regulations (e.g., the Delta County Roadway Design and Construction Standards) are intended to refer to the current version of the cross-reference at the time they are applied. If a cross-referenced standard is amended or superseded such that its reference changes, it is the intent of this Code that the cross-reference be updated to

- the changed reference. The Director is authorized to update the cross-references in this Code to keep them current.
- b. Except as specifically provided in this Code, cross-references to model codes or standards (e.g., ICC Codes, ANSI Standards, or NFPA Standards) are intended to refer to the version of the cross-referenced model code or standard that is referenced. If a cross-referenced model code or standard is updated and the cross-reference in this Code does not include the phrase "as amended," then the County may apply the current version upon text amendment to this Code that updates the reference to the current version.
- c. If a cross-referenced standard is repealed and not replaced, it is the intent of this Code that the cross-referenced standard be preserved in the form it took immediately prior to its repeal.

E. Acronyms

Table 14.a, Table of Acronyms, sets out the acronyms that are used in this Code.

TABLE 14.a			
Acrony m	Meaning Table of Acronyms		
AASHTO	American Association of State Highway Transportation Officials		
ac.	Acre		
ADA	Americans with Disabilities Act		
ADA 502	2010 ADA Standards for Accessible Design § 502, as amended from time to time, and however subsequently titled or numbered		
ADT	Average Daily Traffic		
ANSI	American National Standards Institute		
Art.	Article		
ASTM	American Society for Testing and Materials		
ATM	Automated Teller Machine		
BFE	Base Flood Elevation		
BMP	Best Management Practice		
воа	Board of Adjustment		
ВОСС	Board of County Commissioners		
CAAP	Concentrated Aquatic Animal Production		
CAFO	Concentrated Animal Feeding Operation		
CATV	Cable Television		
CCR	Colorado Code of Regulations		
CDOT	Colorado Department of Transportation		
CDPHE	Colorado Department of Public Health and Environment		
C.F.R.	Code of Federal Regulations		

CMRS	Commercial Mobile Radio Service	
CNSDA	Colorado Notification of Surface Development Act, C.R.S. § 24-65.5-101, et seq.	
COGCC	Colorado Oil and Gas Conservation Commission	
C.R.S.	Colorado Revised Statutes	
dBA	A-weighted Decibels	
Div.	Division	
du	Dwelling Unit	
du/ac	Dwelling Units per Acre	
e.g.	exempli gratia (translation: "for example"), which is followed by illustrative, non-exclusive examples	
EOPC	Engineer's Opinion of Probable Cost	
EPA	United States Environmental Protection Agency	
Ft.	Feet	
GESC	Grading, Erosion, and Sediment Control	
ICC	International Code Council	
i.e.	id est. (translation: "that is"), which is followed by an elaboration of the topic	
ISDS	Individual Sewage Disposal System	
lf.	Linear Feet	
Max.	Maximum	
Min.	Minimum	
MUTCD	Manual on Uniform Traffic Control Devices for Streets and Highways	
N/A	Not Applicable	
NFPA	National Fire Protection Association	
NOV	Notice of Violation	
NPDES	National Pollutant Discharge Elimination System	
OGC Act	Colorado Oil and Gas Conservation Act, C.R.S. § 34-60-101, et seq.	
PC	Planning Commission	
ROW	Right-of-Way	
RV	Recreational Vehicle	
Sec.	Section	
sf.	Square Feet	
sp.	Parking Space (or Parking Spaces)	
U.S.	When preceded and followed by numbers, United States Reports (a Supreme Court Reporter); otherwise United States	
U.S.C.	United States Code	
U.S. DOJ	United States Department of Justice	
WWTP	Wastewater Treatment Plant	

Section 2. Definitions

A

Accessory Business Use of the Home means the use of a residence (including the land associated with the residence, and including a residence associated with an agricultural use) for a commercial operation, where:

- a. The commercial operation is subordinate to the residential use;
- b. The character of the residential use is not materially altered; and
- c. The commercial operation is conducted by the owner or occupant of the residential use.

Accessory Use means a use of land that:

- a. Is clearly subordinate in area, extent, and purpose to the principal use;
- b. Contributes to the comfort, convenience, or necessity of the principal use;
- c. Is operated by the owner of the principal use; and
- d. Is located on the same lot or parcel as the principal use.

Adult Entertainment means an exhibition, display, activity, or dance that involves the appearance or exposure to view of specified sexual activities or specified anatomical areas to an audience for consideration.

Agricultural and Agribusiness Uses, Operations, and Activities means a group of land uses that are related to grazing or raising livestock or land uses which produce products that originate from the land's productivity, such as farming, ranching, forestry, viticulture, floriculture, beekeeping, tree farming, hemp cultivation, animal husbandry, and horticulture including within greenhouses. The phrase "Agricultural and Agribusiness Uses, Operations, and Activities does not include the phrase "Intensive Agriculture" or any specific land uses within that group, nor does it include the phrase "Marijuana Uses" or any specific land uses within that group.

Agricultural Support and Rural Industries means a group of land uses that either provide support for agricultural operations, process agricultural outputs or other natural resources, or that are often located in rural areas due to the need for separation from population centers.

173

¹ Words and phrases that are highlighted with red type are defined elsewhere in this document.

Agricultural Workforce Housing means dwelling units that are located on the site of an agricultural or agribusiness use, operation, or activity or an intensive agriculture use, which provide housing for employees or contractors who work on the site.

Airport or Airstrip means any area of land or water that is used, or intended for use, for the landing and take-off of aircraft, and any appurtenant areas that are used, or intended for use, for supporting buildings (*e.g.*, hangars, fueling areas, terminals, or control towers), or other facilities or rights-of-way, together with all buildings and facilities located thereon. The term "Airport" refers to a publicly owned and managed facility that is open for public use without operational restrictions on its use. The term "airstrip" refers to a runway for take-off and landing of fixed-wing aircraft that is not open for public use (*e.g.*, use is limited to a single property owner, a property owners' association, or a public safety entity or governmental unit), or offers limited facilities for general aviation purposes.

Animal Units means a unit of measurement for determining the intensity of use of land for the keeping of livestock, by comparing the impacts of various animals to the impacts of a 1,000 lb. cow. Animal units are measured as provided in the table below.

Animal Units (1 AU = 1,000 lb. cow)				
Animal	Animal Unit ("AU") Calculation			
Cattle-Beef	1.0			
Cattle-Dairy	1.4			
Chicken	0.02			
Elk	0.5			
Geese, Ducks, Turkey	0.03			
Goat	0.[2][EC6]			
Horse	1.0			
Sheep	0.2			
Swine	0.4			
Bison	1.0			

Automobile Fueling or Service Station means a commercial facility that is used for the retail dispensing or sales of motor fuels; propane; Level 3 DC fast-charging of electric vehicles; washing of motor vehicles; towing of automobiles and light trucks (but not storage, wrecking, or salvage of inoperable automobiles or light trucks); and/or the sale and installation of lubricants, tires, batteries, brakes, mufflers, and similar vehicle repairs. The phrase "fueling/service station" does not include collision centers or facilities that provide transmission repair, engine overhauls, or repair of commercial vehicles. The phrase "Fueling or Service Station" includes associated retail stores that sell ready-to-eat food products (not intended for on-premises consumption), groceries, consumable motor vehicle supplies, or sundries.

B

Bed and Breakfast means a single-family dwelling unit in which a maximum of four guest rooms for overnight lodging (for terms of less than 30 days) is provided, which may include meals, and which is operated by the permanent resident of the dwelling unit.

Block means a unit of land bounded by streets or by a combination of streets and public land, railroad right of way, or any other barrier to the continuity of development.

Buffering or Buffering Strip means open space, landscaping areas, fences, walls, or any combination thereof used to physically separate or screen one use or property from another so as to visually shield or block noise, lights, or other nuisances.

\mathbf{C}

Campground means an area or tract of land on which accommodations for temporary occupancy (not to exceed six months in any one calendar year by any particular guest) are located, including for the parking or placement of recreational vehicles, such as motor homes, truck campers, mobile tiny homes, cabins, yurts, or tents used for human occupancy.

Camping Unit means any tent, trailer, cabin, lean-to, recreation vehicle, or similar structure established or maintained and operated in a campground or upon any property as temporary living quarters for recreation, education, agricultural worker housing, or vacation purposes.

Cemetery means a place that is dedicated to, used, and intended to be used for the permanent interment of human remains, and may include a burial plot for earth interments, a mausoleum for vault or crypt interments, a columbarium for cinerary interments, or any combination of one or more of the above. The term "cemetery" does not include areas of private property that are used for burials of members of the property owner's family.

Change of Use means any use that is substantially different from the previous use of a building or land.

Commercial, with reference to categories of land uses, means a group of land uses that involve general commercial activity.

Commercial Facility means land, structures, and/or buildings that are used for commercial purposes, but not including home businesses and incidental commercial activities.

Communal Living means more than one family (see definition of "Family") living on a property in more than one single-family detached dwelling unit, manufactured home, recreational vehicle, or tiny home built or installed for permanent living. Communal living may include shared community buildings such as a community meeting space.

Community Land Uses means a group of land uses that provide community gathering places or services, such as places of assembly, education, or internment of human remains.

Community Water System means a public water system that supplies at least 15 service connections used by year-round residents or that regularly supplies at least 25 year-round residents.

Conditional Use means a use that is permitted in a particular zoning district upon showing that such use in a specific location will comply with all the conditions and standards for the location or

operation of the use as specified in this land use code and authorized by the Board of County Commissioners.

Condominium means a building or group of buildings in which dwelling units, offices, or floor area are owned individually, and the structure, common areas, and facilities are owned by all owners on a proportional, undivided basis.

Corner Lot means a lot that has two street frontages that form a corner or sharp curve, generally due to a location at the intersection of two streets.

Covenants means a restriction on the use of the land set forth on the deed.

D

Delta County Roadway Design and Construction Standards means the Delta County Roadway Design and Construction Standards, dated December 12, 2005, including appendices, as such documents may be amended or superseded from time to time.

Developer. See "Subdivider or Developer"

Development Area means the portion of a property or lot remaining after the minimum setbacks, open space, park, or right-of-way dedication, and *stewardship areas* (See Chapter 4 Section 1A)

Density means the number of families, individuals, dwelling units, households, housing structures, or lots per acre per unit of land.

Disposition means a contract of sale resulting in the transfer of equitable title to an interest in subdivided land; an option to purchase an interest in subdivided land; a lease or an assignment of an interest in subdivided land; or any other conveyance of an interest in subdivided land which is not made pursuant to one of the foregoing.

Ditch Company means a person or organization (public or private) that owns, controls, or operates a ditch, reservoir, canal, or pipeline in which water is stored or through which water is transported for beneficial use, including but not limited to a mutual ditch company or an irrigation district. The phrase "ditch company" does not include the phrases "public water system."

Dwelling Unit means a building or portion of a building that provides complete independent living facilities, including permanent provisions for living, sleeping, eating, cooking and sanitation, for one family.

E

Easement means a grant of one or more of the property rights by the property owner to and/or for use by the public, a corporation, or another person or entity.

Egress means an exit.

Equestrian Facilities means a boarding stable, riding school or academy, riding arena, or exhibition facility for horses, donkeys, or mules, for animals not owned by the owner or lessee of the property. Equestrian facilities typically include barns, stables, corrals, riding arenas, and/or paddocks used for the feeding, housing, and exercising of horses.

Evidence means any map, table, chart, contract, or other document or testimony, prepared or certified by a qualified person to attest to a specific claim or condition, which evidence shall be relevant and competent and shall support the position maintained by the subdivider.

Exempt Well means a well that does not exceed 15 gallons per minute of production and used for ordinary household purposes, fire protection, the watering of poultry, domestic animals and livestock on farms and ranches and for the irrigation of not over one acre of home gardens and lawns but not used for more than three single-family dwellings.

F

Family means one or more persons related by blood, marriage, adoption, guardianship, or similar relationship (including domestic partners), occupying a dwelling unit and living as a single housekeeping unit.

Farm, Orchard, or Ranch means land that is used for commercial crop production, horticulture, floriculture, viticulture, or forestry, or to produce food or fiber products that originate from the land's productivity, and may include value-added agricultural processing (*e.g.*, a vineyard with an on-site winery, or a produce stand on a farm site are both within the definition of the phrase "Farm, Orchard, or Ranch"). The phrase "Farm, Orchard, or Ranch" does not include land that is used to produce food or fiber products for the personal use of the landowner, or for incidental commercial activities. The phrase "Farm, Orchard, or Ranch" does not include any of the specific land uses within the group "Intensive Agriculture," nor does it include any of the other specific land uses within the group "Agricultural and Agribusiness Uses, Operations, and Activities."

Farm Supply/Feed and Seed means a commercial facility that sells, rents, or repairs agricultural machinery, equipment, and supplies for use in soil preparation and maintenance, the planting and harvesting of crops, and other operations and processes pertaining to farming, beekeeping, or livestock operations.

G

Greenhouse means a building whose roof and sides are made largely of glass or other transparent or translucent material and in which the temperature and humidity can be regulated for the cultivation of plants for subsequent sale.

Growth Management Area means an unincorporated area surrounding a municipality within which both the County and the municipality agree to jointly participate in planning and the review of proposed developments in accordance with an Intergovernmental Agreement between the participating entities.

Guest Ranch means a working farm or ranch that also includes rooms for lodging that are rented to guests for terms of less than 30 days. Guest ranches may include areas for outdoor recreation and provide organized outdoor activities such as horseback riding, rock climbing, rafting, hiking, hunting, and fishing. Guest ranches may also provide meals for guests, and may be used for private special events (*e.g.*, private parties, corporate retreats, and weddings).

H

Hazardous Waste Landfill means all contiguous land, including publicly-owned land, under common ownership that is used for hazardous waste disposal as such phrase is defined in C.R.S. §

35-15-200.3(4), except that such term shall not include any site that is in compliance with an approved reclamation plan contained in a permit issued pursuant to Article 32 of Title 34, C.R.S., or Article 33 of Title 34, C.R.S.

Hemp Cultivation means a commercial facility that is used for cultivation of industrial hemp, which may include the processing of the industrial hemp on the land where it is produced (e.g., a CBD oil extraction facility on the site of the hemp cultivation operation is within the definition of "Hemp Cultivation").

Household means one or more persons, whether related or not, living together in a dwelling unit, with common access to and common use of all living and eating areas and all areas and facilities

Hunting, Fishing, or Watersports Club means a commercial facility that provides access to land or water to its members (and not to the general public) for the purposes of hunting, fishing, or watersports (e.g., swimming, boating, or water skiing), and which may include buildings that provide facilities for assembly, dining, camping, and/or temporary or seasonal lodging. Hunting, fishing, or watersports clubs may also be used for special events (e.g., private parties, corporate retreats, and weddings).

I

Improvements Agreement means a legally binding contract made by and between the developer/subdivider and the County whereby the developer guarantees the installation of all improvements (whether proposed by the developer/subdivider or required by the Board of County Commissioners or both) that are designed to serve the occupants of a development or subdivision or the general public, and provides for a financial security arrangement to ensure such installation.

Incidental Commercial Activities means the commercial use of residential property that is obviously subordinate to the residential use.

Individual Sewage Disposal System ("ISDS") means an absorption system of any size or flow, or a facility for collecting, treating, neutralizing, stabilizing or disposal of sewage, which is not a part of or connected to a sewage treatment works. More commonly known as a septic system.

Industrial Hemp means a plant of the genus *cannabis* and any part of the plant, whether growing or not, containing a delta-9 tetrahydrocannabinol concentration of no more than three-tenths of one percent on a dry weight basis.

Intensive Agriculture means a group of land uses that involve the raising, care, or feeding livestock, where the number of animals is equivalent to or greater than 50 animal units, and, the animals are stabled, confined, fed and/or maintained a total of 45 days or more in any 12-month period, and, where crops, vegetation, forage growth, or post-harvest residues are not growing, irrigated and sustained in the normal growing season over any portion of the lot or facility. The phrase "intensive agriculture" also includes concentrated aquatic animal production ("CAAP"). The phrase "intensive agriculture" does not encompass (without more) cattle and sheep that are moved between winter and summer pastures, and replacement heifers-breeding stock on property where other cattle are grazing. The phrase "Intensive Agriculture" includes:

> a. Minor Animal Feeding Operation ("MAFO"), which means any building or outdoor corral, pen, or other enclosure used to confine animals, where the number of

Delta County Land Use Code

- animals is between 50 and 14950 animal units, for the purpose of feeding or care, where no forage is harvested.
- b. Intense Animal Feeding Operation ("IAFO"), which means any building, outdoor corral, pen, or other enclosure used to confine animals, where the number of animals is between 150 and 999 animal units, for the purpose of feeding or care, where no forage is harvested.
- c. Concentrated Animal Feeding Operations ("Large CAFO"), which means any building, outdoor corral, pen, or other enclosure used to confine animals, where the number of animals is 1,000 or more animal units, for the purpose of feeding or care, where no forage is harvested.
- d. Concentrated Aquatic Animal Production ("CAAP"), which means a hatchery, fish farm, or other facility that is designated by the U.S. EPA (see 40 CFR 122.25), or which satisfies the following criteria:
 - 1) The facilities raise cold water fish species or other cold water aquatic animals in ponds, raceways, or other similar structures which discharge at least 30 days per year, except:
 - i. Facilities that produce less than 20,000 pounds of aquatic animals per year; and
 - ii. Facilities that feed less than 5,000 pounds of food during the calendar month of maximum feeding.
 - 2) If the facilities raise warm water fish species or other warm water aquatic animals in ponds, raceways, or other similar structures that discharge at least 30 days per year, except:
 - i. Closed ponds which discharge only during periods of excess runoff; or
 - ii. Facilities that produce less than 100,000 pounds of aquatic animals per year.
- e. Fish Hatchery (not "CAAP"), which means any facility, structure, lake, pond, tank, or tanker truck used for the purpose of propagating, selling, brokering, trading, or transporting live fish or viable gametes, except a concentrated aquatic animal production facility ("CAAP").

Interior Lot means a lot with one street frontage.

J

Junk means wrecked, scrapped, ruined, partially dismantled, dismantled, or inoperable and unlicensed motor vehicles (e.g., recreational vehicles, commercial vehicles, passenger vehicles, construction equipment, trucks, boats, and trailers); inoperable major appliances and equipment (e.g., water heaters, ranges, ovens, refrigerators, mowers); manufactured or mobile homes that are in a dilapidated, uninhabitable condition; construction debris or used construction materials; and household waste. The term "junk" does not include inoperable farm equipment.

Junk Storage means an area of land (outside of an enclosed building) that is used for the storage of junk, except where such junk is input for a rural medium industry or rural heavy industry (in which case the junk storage is considered part of the industrial use); materials that are stored in a salvage yard (see definition of phrase "Salvage Yard"); materials that are stored in a waste transfer station; or materials that are permanently disposed of in a landfill.

K

Kennel means a commercial facility for breeding, boarding, training, and/or selling of household pets. The term "kennel" does not include incidental commercial activities.

L

Landfill means an area of land that is used for the disposal of non-hazardous solid wastes.

Lodging (means a building or group of buildings in-which not less than 5 and not more than 10 provides guest rooms for overnight lodging (for terms of less than 30 days) is provided, which may also provide the following amenities:. (1) food service for guests; (2) conference rooms, ballrooms, and comparable special event space; (3) recreational activities or programming (e.g., swimming, golf, tennis, horseback riding, etc.); (4) personal services (e.g., spa services, fitness training, sports instruction, etc.); or (5) entertainment programming (not including in-room televisions or internet access). Inns or lodges may also be used for private special events (e.g., private parties, corporate retreats, and weddings).

Lot Frontage means the lot line that is coterminous with a road right-of-way.

Lot Line means a legal boundary of a lot.

M

Maintenance Agreement means an agreement signed by the developer to insure facilities or work to insure correction of failures of improvements required by these regulations, and/or to maintain the same.

Manufactured Home means:

- a. A building that:
 - 1) Is transportable in one or more sections;
 - 2) In the traveling mode is 8 body ft. or more in width or 40 body ft. or more in length; or, when erected on site, is 320 sf. or more in floor area;
 - 3) Is built on a permanent chassis;
 - 4) Is designed to be used as a dwelling unit with or without a permanent foundation when connected to the required utilities;
 - 5) Includes the plumbing, heating, air-conditioning and electrical systems contained therein; and
 - 6) Complies with the standards established under 42 U.S.C. § 5401 et seq., Manufactured Home Construction and Safety Standards; or
- b. Any structure that meets all the criteria of the above-stated definition except the size requirements (a)1, and with respect to which the manufacturer voluntarily files

a certification required by the Secretary of Housing and Urban Development that the structure complies with the standards established under 42 U.S.C. § 5401, et seq

Manufactured Home Park means a parcel of land that includes streets and utilities, and that is divided into spaces that are individually leased for the purpose of installing a manufactured home for residential purposes. Manufactured Home Parks are designed like a subdivision, providing all utilities and infrastructure, but spaces are leased, not sold. If spaces are to be sold, subdivision shall be required.

Marijuana Uses means the following uses:

- a. A medical marijuana center;
- b. A medical marijuana-infused product manufacturer;
- c. An optional premises cultivation operation;
- d. A medical marijuana testing facility;
- e. A retail marijuana cultivation facility;
- f. A retail marijuana products manufacturing facility;
- g. A retail marijuana store; or
- h. A retail marijuana testing facility;

as such phrases are defined by the Colorado Revised Statutes, as amended from time to time.

Minerals Extraction/Quarry means a commercial facility involving the extraction of salable minerals (including, but is not limited to, building stone, clay, coal, diatomaceous earth, gravel, precious or semi-precious stones or metals, or sand) from the earth. The phrase "Minerals Extraction/Quarry" does not include the phrase "Oil and Gas Extraction;" cut and fill operations within a single property or between properties under single ownership; or the construction, cleaning, or reshaping of irrigation ditches or reservoirs (even if the soil is sold for use as fill).

Minor Plat means a final plat where no more than two lots are created through subdivision.

Mitigation means methods used to alleviate or lessen the impact of development.

Multifamily means four or more dwelling units attached to one another by any means.

N

Non-Community Water System means a public water system that is not a community water system. A non-community water system is either a "transient, non-community water system" or a "non-transient, non-community water system."

Nonconforming means a lot, use, structure, or building where the lot, area, dimensions, or location of which was lawful prior to the adoption, revision, or amendment of this land use code but that fails by reason of such adoption, revision, or amendment to conform to the present requirements of this land use code.

Non-Transient, Non-Community Water System means a public water system that is not a community water system and that regularly serves at least 25 of the same individuals, corporations,

companies, associations, partnerships, municipalities, or State, Federal, or tribal agencies over six months per year.

0

Offices means a building or buildings from which professional, administrative, financial, clerical, brokering, real estate, medical, and limited technical services are provided by a group of three or more unrelated principals, contractors, or employees. The term "Office" includes, but is not limited to, the following businesses or services:

- a. Accounting, auditing, and bookkeeping;
- b. Advertising and graphic design;
- c. Architectural, engineering, and surveying services;
- d. Attorneys and court reporters;
- e. Brokering of motor vehicles, commodities, and other items where the thing brokered is not stored on-site;
- f. Business incubators (unless the businesses being incubated are classified as another type of use);
- g. Computer programming and data recovery services;
- h. Corporate headquarters;
- i. Data mining, data processing, data storage, and word processing services;
- j. Detective agencies;
- k. Government administration or services:
- l. Insurance;
- m. Interior design;
- n. Medical offices and clinics;
- o. Real estate sales and off-site rental services;
- p. Research and development (not including on-site manufacturing or fabrication, and not including marijuana uses);
- q. Retail catalog, internet, and telephone order processing, but not warehousing; and
- r. Shared office and virtual office services.

Official Hazard Area Maps means maps that are on file with the County that identify the general location of natural hazards.

Oil and Gas Extraction means exploration for and production of oil and/or natural gas.² **Oil and Gas Support Services** means commercial facilities that provide direct support to oil and gas extraction, including:

- a. Parking and maintenance of exploration, production, or workover equipment, or for tank and water service companies;
- b. Equipment and storage yards for road and pipeline construction contractors, and production unit set-up and maintenance contractors;
- c. Storage and rental yards for pipe and production equipment;
- d. Field offices that are used by production-related records and maintenance personnel;
- e. Disposal and recycling sites for production waste (except production water disposed through either secondary recovery or deep well disposal methods where the mode of transport to such injection wells is exclusively via pipeline from the source, and no on-site storage occurs)
- f. Oil and gas processing facilities and related equipment, including, but not limited to, compressors that are associated with gas processing or which compress gas to enter a pipeline for transport to market.
- g. Midstream activities, including the processing, storing, transporting, and marketing of oil, natural gas, and natural gas liquids.

The phrase "oil and gas support services" does not include businesses whose activities are primarily manufacturing and fabricating, or whose function is primarily general corporate offices.

Other Active Outdoor Recreation means active outdoor recreation activities not otherwise specifically defined by this Code, such as zip line parks, batting cages, and mini golf courses, or other similar activities. The phrase "other active outdoor recreation" does not include outdoor shooting ranges or other uses that are specifically defined in this Code.

Outdoor Theater means an outdoor area surrounded by rows of seats or benches (which may be tiered) or lawn seating areas, designed for the viewing of sporting events, rodeos, equestrian events, livestock exhibitions, concerts, or other organized entertainment; or an area of land that includes one or more large outdoor screens or other structures for the display of motion pictures,

183

² Note that this definition may be modified or expanded as the result of the work of the committee that is reviewing the County's oil and gas regulations.

as well as and an area for parking automobiles from which the motion pictures are viewed. The phrase "Outdoor Theaters" may include concession sales.

P

Paintball Course means an outdoor area of land used for mock war games using paintball guns or laser equipment. Paintball courses may include structures, bunkers, obstacles, vending, and pro shops.

Parks, Passive Recreation, Open Space, or Golf Course means areas of land that provide recreation opportunities outdoors for the public (open to the community) or residents of a subdivision or development, which are generally not commercial in nature (except golf courses, which may be commercial facilities). The phrase "Parks, Passive Recreation, Open Space, Golf Course" includes areas for recreational activities including, but not limited to:

- a. Jogging, cycling, tot-lots, fitness trails, and playgrounds;
- b. Sports fields (*e.g.*, soccer fields, baseball diamonds, or football fields) or outdoor sports courts (*e.g.*, tennis, racquetball, or basketball);
- c. Golf courses and golf driving ranges;
- d. Arboretums, wildlife sanctuaries, forests, and other natural areas which may be used for walking, snowshoeing, mountain biking, or hiking; or
- e. Passive recreation-oriented parks, including picnic areas.

Place of Assembly means an indoor <u>or outdoor spaceplace</u> where people gather for civic, cultural, <u>educational</u> or religious purposes, that is not more specifically defined elsewhere. The phrase "place of assembly" includes, but is not limited to, adult day care facility, church, community center, fraternal organization, grange hall, lecture hall, meeting hall, <u>religious or not religious retreat center</u>, mosque, and place of worship, private club, synagogue, or temple.

Plat means a map and supporting materials of certain described land prepared in accordance with subdivision regulations as an instrument for recording of real estate interests with the County Clerk and Recorder.

Preliminary Plan means the map of a proposed subdivision and specified supporting materials, drawn and submitted in accordance with the requirements of adopted regulations, to permit the evaluation of the proposal prior to detailed engineering and design.

Prohibited Uses means a group of land uses that are not allowed anywhere in the unincorporated Delta County.

Public Water System ("PWS") means a system for the provision to the public of water for human consumption through pipes or other constructed conveyances, if such system has at least 15 service connections or regularly serves an average of at least 25 individuals daily at least 60 days out of the year. The phrase includes:

a. Any collection, treatment, storage, and distribution facilities under control of the operator of such system and used primarily in connection with such systems.

b. Any collection or pretreatment storage facilities not under such control, which are used primarily in connection with such systems.

A Public Water System is either a "Community Water System" or a "Non-Community Water System." The phrase "Public Water System" does not include the phrase "Ditch Company."

R

Racetrack means a commercial facility consisting of a track, either paved or unpaved, which is used primarily for the sport of racing motor vehicles (e.g., cars, go-karts, motorcycles, or all-terrain vehicles). A racetrack may include seating, concession areas, restaurants, sky boxes, parking facilities, maintenance facilities, accessory offices, and accessory retail facilities. The phrase "race track" includes any facility used for driving automobiles under simulated racing or driving conditions (test tracks, "shakedown" tracks, or other similar facilities), regardless of whether they include seating, concession areas, or retail facilities for the general public.

Rebuttable Presumption means a fact that is presumed to exist unless it is disproved by a preponderance of the evidence.

Recreational Vehicle means +

a. A vehicle that is:

Delta County Land Use Code

- 1) Built on a single chassis;
- 2) 400 square ft. or less when measured at the largest horizontal projections;
- 3) Designed to be self-propelled or permanently towable by a light duty truck; and
- 4) Designed primarily not for use as a permanent dwelling but as temporary living quarters for recreational, camping, travel, or seasonal use.
- b. For all other purposes of this Code, a vehicular-type unit that is primarily designed as temporary quarters for recreational, camping, or travel use, that either has its own motive power or is mounted on or drawn by another vehicle.

Renewable Energy Facility means a commercial facility for the production of more than 100 kW of renewable energy (*e.g.*, solar, wind, or geothermal). The phrase "renewable energy facility" does not include the generation of renewable energy to cover the energy demands of the principal land use, even if the demands exceed 100 kW.

Replat means a procedure by which minor amendments may be made to an approved final plat where the revision involves minor lot line adjustments, minor right of way adjustments, or minor utility easement adjustments. All lands must be part of a previously approved plat, no additional lots or building site are created, no impacts to county roads or other service providers is created, or the revision corrects minor errors on the plat.

Resort or Conference Center Hotel means a commercial facility that provides more than 10 rooms for overnight accommodations for terms of less than 30 days, which may also provide the following amenities: (1) food service for guests; (2) conference rooms, ballrooms, and comparable special event space; (3) recreational activities or programming (*e.g.*, swimming, golf, tennis, horseback riding, etc.); (4) personal services (*e.g.*, spa services, fitness training, sports instruction, etc.); or (5) entertainment programming (not including in-room televisions or internet access).

Restaurant means any commercial facility in which the principal business is the sale of food and beverages to customers in a ready-to-consume state, for consumption either within the restaurant building, outside but on the premises, or off the premises, and which may include a drive-in or drive-through facility. Fermented malt beverages, and/or malt, special malt, or vinous and spirituous liquors may be served pursuant to applicable alcohol beverage licenses.

Retail Sales and Services means a commercial facility characterized by the selling of tangible goods/merchandise or services/intangibles directly to the consumer, generally without an appointment. The phrase "Retail Sales and Services" does not include terms and phrases that are more specifically defined (*e.g.*, "Marijuana Uses," "Automobile Fueling or Service Station," or "Truck Stop/Truck Wash").

Rural Heavy Industry means industrial uses that are not described specifically elsewhere, and which may be described in one of the following four ways:

- a. Primary processing or manufacturing or repair operations that involve:
 - 1) A material risk of significant environmental contamination, explosion, or fire;
 - 2) Perceptible ground vibration at the property line;
 - 3) Excessive noise or dust emissions at the property line and downwind;
 - 4) Large-scale outdoor storage of inputs or products;
 - 5) Significant outdoor installations of processing equipment;
 - 6) Outside emission of objectionable odors;
 - 7) More than 30 trips by semi-trailer trucks per day; or
- b. Processing of minerals (except precious and semi-precious stone cutting for jewelry or precision instruments such as lasers or watches), ores, or fossil fuels; or
- c. Activities that are required to undergo New Source Review under the Federal Clean Air Act, or are subject to construction or operation permits pursuant to the Colorado Stationary Sources Program or Title V of the Federal Clean Air Act; or
- d. Slaughterhouses or rendering plants.

Rural Light Industry means an industrial operation that does not emit unusual or excessive dust, smoke, fumes, gas, noxious odors, or noise, and which has operations that are generally confined within buildings or structures. Such uses may include, but are not limited to, grain elevators, grain storage and mixing, gun manufacturing, light manufacturing, warehouses, packing plants, and food or beverage processing and packaging facilities (including wineries, breweries, and distilleries) that are conducted entirely within enclosed buildings.

Rural Medium Industry means an industrial operation that may include outdoor storage or operations, or which emits dust, smoke, fumes, gas, noxious odors, or noise, but which does not involve material hazards or require an individual permit under the Clean Air Act or Clean Water Act. Such uses may include, but are not limited to, farm machinery manufacturing, assembly, or repair; motor vehicle body shops or repair shops; machine shops; manufacturing facilities, hemp

processing that involves outdoor storage or flammable chemicals; and food or beverage processing and packaging facilities (including wineries, breweries, and distilleries) that are not conducted entirely within enclosed buildings; and sawmills or pulp mills that do not qualify as "Rural Heavy Industry" due to their scale.

Rural Recreation and Hospitality means a group of land uses that involve outdoor recreation, overnight accommodations, and entertainment in the rural environment.

Rural Residential means a group of residential land uses that are permissible in the County.

S

Salvage Yard means a commercial facility that is maintained, used, or operated for storing, buying, or selling wrecked, scrapped, ruined, or dismantled motor vehicles or motor vehicle parts (such salvage yards are also referred to by Colorado statutes as "automobile graveyards").

Sawmill or Pulp Mill means a commercial facility where logs are sawn, split, shaved, stripped, chipped, or otherwise processed, or other plant materials are processed, to produce wood or fiber products. The phrase "sawmill or pulp mill" does not include the processing of timber for use on the same lot by the owner or resident of that lot.

Schools and Child Care Centers means facilities that are operated for the care and education of children, or that provide secondary or vocational education to children or adults. The phrase "Schools and Child Care Centers" does not include any facility that is licensed as a family child care home, a foster care home, or a specialized group facility that is licensed to provide care for three or more children pursuant to C.R.S. § 26-6-102(10), but that is actually providing care for three or fewer children who are determined to have a developmental disability by a community centered board, or who are diagnosed with a serious emotional disturbance.

Sensitive Lands means land that because of its elevation, topography, vegetation, unique or exceptional agricultural value, habitat or wildlife corridor value, water resource value, historic or cultural value has been determined by the Board of County Commissioners (as specified in this Code) or other agencies with jurisdiction to require special consideration or specific regulation.

Sexually-Oriented Business means any adult arcade, adult cabaret, adult lodging establishment, adult motion picture, adult theater, sexual encounter center, sexually oriented retail establishment characterized by an emphasis, depiction, display, or exhibition of specified sexual activities or specified anatomical areas or as specifically business defined by Colorado Revised Statutes or further defined through Colorado case law, as a sexually oriented business.

Shooting Range means a commercial facility with an outdoor area designed and operated for shooting firearms at targets (*e.g.*, skeet, trap, target, or comparable sport shooting). The phrase "shooting range" does not include the phrase "hunting, fishing, or watersports club," nor does it include hunting on public or private land.

Silviculture means the commercial cultivation of forest trees for wood or pulp. It does not include the phrases "hemp cultivation" or "marijuana uses," or the incidental sales of firewood or mulch that is created from trees that are removed, cut, or pruned in the normal course of landscape maintenance, land development, or disaster response.

Single-Family Detached Cluster Option means a group of single-family detached residences that are constructed on lots that are smaller than the applicable zoning district would otherwise allow, such that a portion of the original property may be put to use as open space, farmland, and/or an area for natural resource preservation.

Single-Family Detached Residence means a dwelling unit that occupies an individual building, and is separated from other buildings and dwelling units by outside walls. Tiny homes, recreational vehicles, yurts, or other structures that are not generally intended for permanent living may be considered single-family detached residences when connected to permanent, reliable infrastructure, including power, water, and either sewer or a permitted individual sewage disposal system.

Sketch Plan means a map of a proposed subdivision, drawn and submitted in accordance with the requirements of adopted regulations, to evaluate feasibility and design characteristics at an early state in the planning.

Slaughterhouse means a commercial facility where livestock is slaughtered and/or prepared (*e.g.*, butchering, processing, packing, or treating) for distribution (*e.g.*, to food distributors, retailers, restaurants, or directly to consumers). The facilities may be designed to accommodate the confinement of live animals prior to slaughter and the storage of meat products prior to distribution or sale.

Specified Anatomical Areas means and includes any of the following:

- a. Less than completely and opaquely covered human genitals, pubic region, buttocks, anus, or female breasts below a point immediately above the top of the areolae; or
- b. Human male genitals in a discernibly turgid state, even if completely and opaquely covered.

Specified Sexual Activities means and includes any of the following:

- a. The fondling or other intentional touching of human genitals, pubic region, buttocks, anus, or female breasts;
- b. Sex acts, actual or simulated, including intercourse, oral copulation, masturbation, or sodomy;
- c. Flagellation, mutilation or torture for purposes of sexual arousal, gratification, pleasure, or abuse;
- d. Human genitals in a state of sexual stimulation, arousal, or tumescence; or
- e. Excretory functions as part of or in connection with any of the activities set forth in list items (a) through (d) of this definition.

Subdivided Land. See "Subdivision or Subdivided Land"

Subdivider or **Developer** means any person, firm, partnership, joint venture, association, or corporation participating as owner, promoter, developer, or sales agent in the planning, platting, development, promotion, sale, or lease of a subdivision.

Subdivision or **Subdivided Land** means any parcel of land in the unincorporated Delta County that is to be used for condominiums, apartments, or any other multiple-dwelling units, unless such land when previously subdivided was accompanied by a filing that complied with the provisions of this Code, or previous Delta County Subdivisions, with substantially the same density, or which is divided into two or more parcels, separate interests, or interests in common, unless exempted as provided in this definition. As used in this definition, "interests" includes any and all interests in the surface of land but excludes any and all subsurface interests. The following are not included within the definition of "subdivision or subdivided land":

- a. Any division of land which creates parcels of land each of which comprises 35 or more acres of land and none of which is intended for use by multiple owners.
- b. Unless the method of disposition is adopted for the purpose of evading this Code, the terms "subdivision" and "subdivided land," shall not apply to any division of land:
 - Which creates parcels of land, such that the land area of each of the parcels, when divided by the number of interests in any such parcel, results in thirtyfive or more acres per interest;
 - Which could be created by any court in this state pursuant to the law of eminent domain, or by operation of law, or by order of any court in this state if the Board of County Commissioners is given timely notice of any such pending action by the court and given opportunity to join as a party in interest in such proceeding for the purpose of raising the issue of evasion of this Code prior to entry of the court order; and, if the Board does not file an appropriate pleading within 20 days after receipt of such notice by the court, then such action may proceed before the court;
 - 3) Which is created by a lien, mortgage, deed of trust, or any other security instrument;
 - 4) Which is created by a security or unit of interest in any investment trust regulated under the laws of this state or any other interest in an investment entity;
 - 5) Which creates cemetery lots;
 - 6) Which creates an interest in oil, gas, minerals, or water which is severed from the surface ownership of real property;
 - Which is created by the acquisition of an interest in land in the name of a husband and wife or other persons in joint tenancy or as tenants in common, and any such interest shall be deemed for purposes of this definition as only one interest;
 - 8) Which is created by the combination of contiguous parcels of land into one larger parcel. If the resulting parcel is less than 35 acres in land area, only one interest in said land is allowed. If the resulting parcel is greater than 35 acres in land area, such land area, divided by the number of interests in the

Delta County Land Use Code

- 9) Which is created by a contract concerning the sale of land which is contingent upon the purchaser's obtaining approval to subdivide, pursuant to this Code, the land which the purchaser is to acquire pursuant to the contract; and
- 10) Which creates a cluster development pursuant to the rural land use process.

Subdivision Improvements Agreement means one or more security arrangements that the County accepts in order to secure the actual cost of construction of such public improvements as are required by subdivision regulations within the subdivision.

Subdivision Regulations means those provisions of this Code that control the subdivision of land, including Chapter 4, Site Design and Environmental Stewardship; Chapter 5, Public Facilities, Infrastructure, and Services; Chapter 6, Land Dedication and Fees-in-Lieu; those of Chapter 8, Review Processes that specifically address subdivision (minor plats, preliminary plats, and final plats); Chapter 11, Nonconformities; Chapter 12, Appeals; Chapter 13, Enforcement & Remedies and related definitions. Standards that are included within the subdivision regulations are applied as provided in this Code (e.g., to conditional uses), and are not necessarily limited to subdivision approvals.

Surveyor means one who is licensed by the State of Colorado as a land surveyor and is qualified to make accurate field measurements and to mark, describe, and define land boundaries.

T

Tepee means a type of conical tent typically associated with Western Native American cultures, traditionally made from animal skins laid on a frame of long poles, with an opening at the top for ventilation and a flap door. For the purposes of this Code, a tepee is any structure of comparable form, scale, appearance, and function, regardless of whether traditional or modern materials are used.

Theater means a building that is used for dramatic, operatic, or other live performances, or for the display of motion pictures, which is open to the public, and where audience members pay for admission. The term "Theater" does not include the phrase "Sexually-Oriented Business."

Through Lot means a lot with a street frontage at the front and rear lot lines.

Tiny Home means a portable structure that is capable of being transported on State Highways in compliance with C.R.S. § 42-4-501, which meets the following criteria:

- a. It is primarily designed to provide temporary living quarters for recreational, camping, travel, or seasonal use;
- b. It is built on a single chassis mounted on wheels, or on skids; and
- c. It has a gross trailer area not exceeding 400 square ft. in the set-up mode.

The phrase "tiny home" does not include dwelling units that do not exceed 400 square ft. in floor area if they are constructed on a permanent foundation and not thereafter designed to be transported. Such dwelling units are "single-family detached dwelling units."

Transient, Non-Community Water System means a non-community water system that does not regularly serve at least 25 of the same individuals, corporations, companies, associations, partnerships, municipalities, or State, Federal, or tribal agencies over six months per year.

Truck Stop/Truck Wash means a commercial facility engaged primarily in the fueling, servicing, repair, washing, or parking of tractor trucks or similar heavy commercial vehicles, including the sale of accessories and equipment for such vehicles. The phrase "Truck Stop/Truck Wash" may also include overnight accommodations, showers, or restaurant facilities that are primarily for the use of truck crews.

U

Unincorporated means situated outside of cities and towns, so that, when used in connection with "territory," "areas," or the like, it covers, includes, and relates to territory or areas that are not within the boundaries of any city or town.

Utilities, Communications, Mining, Energy, Transportation, and Disposal Land Uses means a group of land uses that involve utilities, communications, mining, energy, transportation, and disposal.

V

Value-Added Agricultural Processing means the processing and/or packaging of agricultural products, for which the primary ingredient is raised or grown on the site of the processing or packaging. The phrase "Value-Added Agricultural Processing" may include the sales of such products. The phrase "Value-Added Agricultural Processing" does not include processing agricultural products into fuels, lubricants, paints, varnishes, or the like.

Veterinary Hospital or Clinic means a commercial facility where animals are brought for medical or surgical treatment, and where such animals may be held during the time of treatment and recuperation.

W

Water or Wastewater Treatment Plant means the facility or facilities within a public water system, that is (are) used to alter the physical, chemical, or bacteriological quality of the water (e.g., to make it potable) before it reaches the consumer; or a "Domestic Wastewater Treatment Facility," which is any facility or group of units used for the treatment of domestic wastewater or for the reduction and handling of solids and gases removed from such wastes, whether or not such facility or group of units is discharging into state waters; or an "Industrial Wastewater Treatment Facility," which is any facility or group of units used for the pretreatment, treatment, or handling of industrial waters, wastewater, reuse water, and wastes that are discharged into state waters. The phrase "Water or Wastewater Treatment Plant" does not include the phrase "on-site wastewater treatment system."

Wetland means those areas that are inundated or saturated by surface or groundwater at a frequency and duration sufficient to support, and that under normal circumstances do support, a prevalence of vegetation typically adapted for life in saturated soil conditions.

Wildfire means a fire occurring in a wildland, rural setting.

Wildfire Hazard Area means an area designated by the Colorado State Forest Service as having a high or severe wildfire hazard rating.

Wildfire Hazard Rating means a rating provided by the Colorado State Forest Service regarding an area's potential wildfire hazard.

Wildlife Habitat means a natural or man-made environment which contains the elements of food, shelter, water and space in a combination and quantity necessary for the survival of one or more wildlife species.

Wireless Communications Facility means a facility and all elements thereof, including but not limited to support towers, antennas, and accessory equipment buildings, that together facilitate communication by the electronic transmission of telephone, radio, television, internet, wireless, or microwave impulses of an FCC licensed carrier, but excluding those used exclusively for private radio and television reception, private citizen's band, or amateur radio communications.

Y

Yurt means a semi-permanent building (typically round in shape) that is constructed using a pole or lattice framework that is covered by fabric or other flexible material.

Appendix

Junk Ordinance

35 Acre Road Ordinance Resolution

Floodplain Regulations

Fire Impact Fee Resolutions (reserved)

Wireless Communications Facility Resolution

Municipal Intergovernmental Agreements

<u>Design and Installation Standards</u>Guidelines For UNDERGROUND IRRIGATION WATER CONVEYANCE

563384 02/13/2003 09:45A B961 P74 Rnn Eddins 1 of 7 R 0.00 D 0.00 Delta Cty, CO Clerk & Rec

GROWTH MANAGEMENT AGREEMENT

THIS AGREEMENT is entered into between the Town of Paonia ("Town") and the County of Delta ("County").

WHEREAS. The Delta County Master Plan provides that joint planning areas should be established to define the urban service boundaries around each municipality to direct development in and near municipalities where adequate infrastructure is available and services can be efficiently provided.

whereas, Delta County has pledged \$200,000.00 to help the Town of Paonia with the construction of its waste water treatment plant and the extension of its sewer line. In consideration of the payment of this \$200,000.00, the Town has agreed to extend sewer services to certain areas of the County and allow the property owners outside the Town of Paonia to connect to the sewer line. This Growth Management Agreement is negotiated as a result of the affects of the extension of sewer services and the co-operation between the parties.

WHEREAS, the parties wish to cooperate to provide for the efficient management and administration of growth in the developing area around the Town of Paonia by defining growth tiers based on present and future availability of municipal services. It is consistent with the Delta County Master Plan to direct growth to areas which have or can develop the infrastructure to provide for that growth.

WHEREAS, The parties have determined two tiers around the Town: Tier 1, consisting of that property which is presently or may be served by the Town utilities within the next five years and may be subject to annexation; and Tier 2, consisting of that property serviced by the Town water system, including private water systems using town water outside of Tier 1. The Tiers are shown on the map, attached hereto as Exhibit A and by reference incorporated herein; and

WHEREAS, the parties enter into this agreement pursuant to 29-20-105, C.R.S., as amended within the intention of cooperating with respect to land use planning in the identified area around the Town; and

WHEREAS, land development regulations within the Town of Paonia include a zoning map and ordinance along with subdivision regulations. The Town has adopted the Uniform Building Code. Land use regulation within the unincorporated areas of the County does not include either zoning or a building code, but does include subdivision, specific development and mobile home park regulations.

NOW THEREFORE, FOR AND IN CONSIDERATION of the mutual overlay and conditions set forth herein, the parties agree as follows:

GROWTH MANAGEMENT AGREEMENT

THIS AGREEMENT is entered into between the Town of Paonia ("Town") and the County of Delta ("County").

WHEREAS, The Delta County Master Plan provides that joint planning areas should be established to define the urban service boundaries around each municipality to direct development in and near municipalities where adequate infrastructure is available and services can be efficiently provided.

WHEREAS, Delta County has pledged \$200,000.00 to help the Town of Paonia with the construction of its waste water treatment plant and the extension of its sewer line. In consideration of the payment of this \$200,000.00, the Town has agreed to extend sewer services to certain areas of the County and allow the property owners outside the Town of Paonia to connect to the sewer line. This Growth Management Agreement is negotiated as a result of the affects of the extension of sewer services and the co-operation between the parties.

WHEREAS, the parties wish to cooperate to provide for the efficient management and administration of growth in the developing area around the Town of Paonia by defining growth tiers based on present and future availability of municipal services. It is consistent with the Delta County Master Plan to direct growth to areas which have or can develop the infrastructure to provide for that growth.

WHEREAS, The parties have determined two tiers around the Town: Tier 1, consisting of that property which is presently or may be served by the Town utilities within the next five years and may be subject to annexation; and Tier 2, consisting of that property serviced by the Town water system, including private water systems using town water outside of Tier 1. The Tiers are shown on the map, attached hereto as Exhibit A and by reference incorporated herein; and

WHEREAS, the parties enter into this agreement pursuant to 29-20-105, C.R.S., as amended within the intention of cooperating with respect to land use planning in the identified area around the Town; and

WHEREAS, land development regulations within the Town of Paonia include a zoning map and ordinance along with subdivision regulations. The Town has adopted the Uniform Building Code. Land use regulation within the unincorporated areas of the County does not include either zoning or a building code, but does include subdivision, specific development and mobile home park regulations.

NOW THEREFORE, FOR AND IN CONSIDERATION of the mutual overlay and conditions set forth herein, the parties agree as follows:

- 1. <u>TIER 1</u> To encourage Town standards and services when growth occurs in the area described as Tier 1, the following agreements apply to all developments within this area, unless exempted by mutual agreement of the Town and County.
- a. After adoption of this Growth Management Agreement, upon receipt by the County of any application for new development within Tier 1 or whenever a presentation for a new subdivision or new specific development activity within that area is made at a pre-submittal meeting between a developer and the Delta County Planning Staff, the County shall refer the proposed development or subdivision to the Town. The Town will then review the application. If the new development or subdivision plans to use Town water and/or sewer the Town will then consider annexation and if the property is annexed, become the "Approval Agency" and the County the "Review Agency." If the Town elects not to annex it will refer the application back to the County with recommendations to the County Planning Staff for Consideration. The County then remains the "Approval Agency" and the Town the "Review Agency".
- b. If the County considers the development/subdivision, the application shall nevertheless be submitted to the Town for its review as per statutory requirement (30-28-136 C.R.S.). The County will have the option to adopt and apply the standards recommended by the Town, including but not limited to subdivisions, mobile homes, recreational vehicles, building code, utility/access, storm water/drainage, setback/height restrictions and density. The Board of County Commissioners may condition its approval of a development on a requirement that the owners declare the intended use of the land, which declaration shall be binding, unless otherwise modified by the Board, and may require further implementation of Fire District 2 recommendations.
- **c.** Should the Town elect to annex the proposed development and become the "Approval Agency", compliance with Town standards will be required.
- d. Any new development/subdivision within Tier 1 will be required to have domestic water from a public or private domestic water source and sewer. The County will not authorize cisterns or wells for domestic water. The County will require water/sewer infrastructure to be built in compliance with Town standards. The County will require developers to be responsible for upgrading and/or extending water/sewer lines if necessary to provide service to the proposed development/subdivision. Upon successful annexation and completion of infrastructure to Town standards, the Town will take ownership of the main water/sewer lines.

- e. Any owner of real property in the unincorporated area of Delta County who requests to connect to the sewer line funded in part by the contribution of \$200,000.00 set forth above, shall be charged the "in-Town" price for the initial tap fee, so long as the agreement to connect occurs within one year of completion of the sewer line. Ongoing rates for the maintenance of sewer service shall be those fees which the Town has established or establishes for areas of service outside of the Town.
- **f.** Recognition and implementation of the intent of the West Elk Scenic and Historic Byway Corridor Management Plan shall be accomplished, to the greatest extent possible, by the entity of jurisdiction for areas adjacent to Highway 133.

2. TIER 2

- a. Any application for development/subdivision within this area shall be referred to the Town in accordance with statutory requirements (30-28-136 C.R.S.) for its review. The recommendations of the Town shall be considered and implemented to the greatest extent practicable, but will not be binding upon the County.
- b. County standards shall apply to new developments/subdivision within this area, including road easements, road standards, access/utility codes and the design standards set forth within subdivision and mobile home regulations. The County should consider such major factors as storm drainage, road easements and Fire District #2 recommendations in light of the proximity of this area to the Town.
- c. With respect to services, the County will encourage new developments/subdivisions to utilize Town domestic water and sewer if available within 2000 feet. Cisterns will not be authorized for domestic water. Wells will only be authorized if another water company other than the Town is over 2000 feet away, or in an unusual circumstance or hardship case.
- d. Any owner of real property in the unincorporated area of Delta county who requests to connect to the sewer line funded in part by the contribution of \$200,000.00 set forth above, shall be charged such rates for sewer service, including both tap fee and ongoing maintenance fee for the use of the sewer line, as the Town has established or establishes for such areas of service outside of Town.

3. ANNEXATION

- a. The Town will keep the County informed of its annexation plans. All annexations will be consistent with State Laws in effect at the time.
- **b.** Upon annexation, property shall be subject to the Town's jurisdiction.
- **c.** Upon the request of an owner of real property lying outside the limits of the Town of Paonia whose property qualifies for annexation to the Town pursuant to statute, the Board of Trustees of the Town shall take all steps reasonable and necessary to positively consider and accomplish the annexation of that property.
- **d.** The Town shall take all steps reasonable and necessary to annex any enclaves which are created by previous annexations at the end of the three (3) year period allowed by law, unless the Town and the County agree otherwise. The Town shall annex the entire width of any right-of-way, unless the County agrees otherwise.

4. COUNTY REGULATIONS

For purposes of this Agreement, "new development" includes any subdivision proposed, pursuant to the Delta County Subdivision Regulations, and specific development as defined in the Delta County Specific Development Regulations.

For purposes of this Agreement, "new construction" means any building, the construction of which is commenced after the date of adoption of any of the foregoing codes by the County, or any additions, alterations or repairs commenced after said date of adoption which affect more than 50% of the total area or increase the size of an existing building by more than 50% and is within Tier 1.

5. IMPLEMENTATION

In addition to this Intergovernmental Agreement, the Town and the County agree to keep the other informed of their planning efforts that will affect the intention of this Agreement. They agree to make reasonable efforts to negotiate and enter into additional intergovernmental agreements, when necessary, with respect to law enforcement and road maintenance or any other purpose as described by State Laws in effect at the time. The Town

and the County shall further work together in good faith to resolve any differences that may arise and shall consider mediation with the Department of Local Affairs or some other person or entity in an effort to resolve such differences without litigation. All elements of this agreement shall be consistent with State Statutes governing statutory town and counties.

6. ANNUAL REVIEW

This Agreement shall be reviewed annually by representatives of the governing bodies of the Town and the County which shall meet to discuss the effectiveness of this agreement and their planning efforts. The course of the review should inquire into the extent of compliance with this agreement, the consistency with the Delta County Master Plan and the Town of Paonia's Comprehensive Plan. This agreement may be modified as necessary with the mutual consent of the Town and the County. A public hearing will be conducted with respect to such modification upon the request of either party.

7. TERM/TERMINATION

This agreement shall commence upon execution by both governing bodies hereto, and shall expire at the end of ten (10) years; provided, however, that the agreement shall be automatically renewed for additional ten (10) year periods, unless earlier terminated as provided herein. Either party may terminate this agreement after five (5) years upon sixty-days written notice to the other, unless for cause; provided however, that within the sixty (60) day period, a public meeting must be conducted jointly by the Delta County Board of County Commissioners and the Paonia Town Council. Notice of such meeting shall be published in the Delta County Independent at least seven (7) days before the public If either party gives notice of its intent to terminate meeting. this agreement for cause, at any time, a public hearing shall be held to consider such action, after notice of such hearing has been published in the Delta County Independent at least seven (7) days prior to the date of the public hearing.

Executed this Hth day of January, 2003.

TOWN OF PAONIA, COMPRADO

ATTEST:

Robert D. Johnson

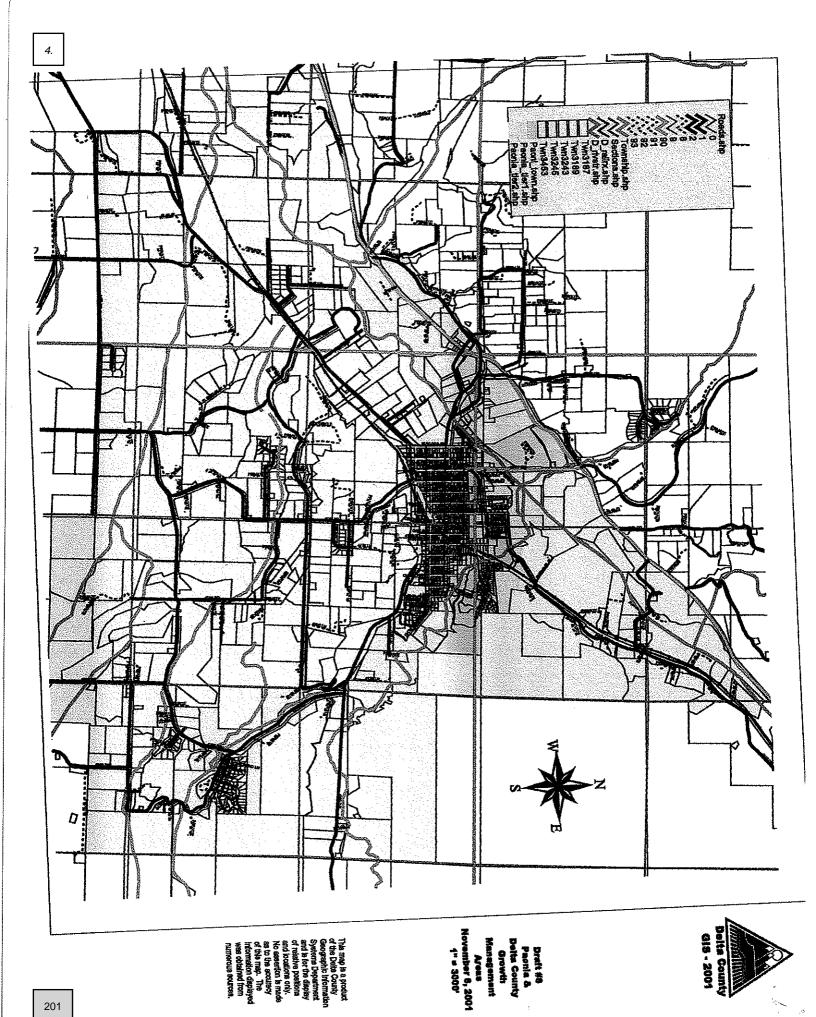
Paonia Town Clerk

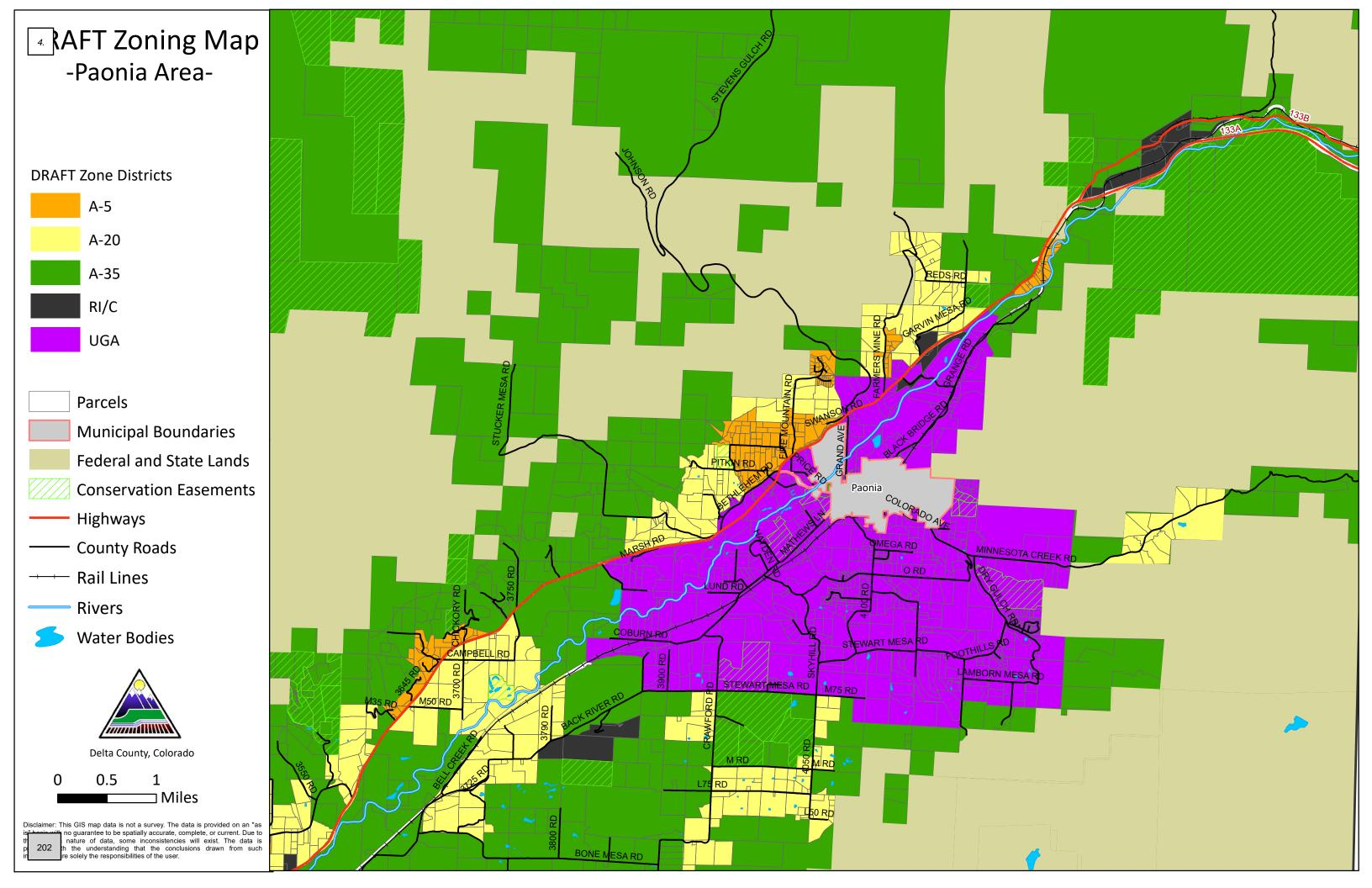
Growth Management Agreement County of Delta/Town of Paonia

COUNTY OF DELTA, COLORADO

By: Hayden, Chairman Board of County Commissioners

Delta County Clerk and Recorder





Section 2. Land Use by Zoning District

A. Interpretation of Land Use by Zoning District Tables

- 1. **Generally.** Table 2.b, below, *Land Use by Zoning District* describes which land uses are permitted as-of-right without review, permitted as-of-right after review, permitted if certain conditions are met, permitted after public hearing if certain conditions are met, and not allowed in each zoning district.
- 2. **Legend.** The following symbols are used in the tables in this Division:
 - a. "A" means "allowed as-of-right." These uses must comply with applicable standards of this Code, but do not require review for compliance before they are established. However, they may require other types of permits (*e.g.*, well permits, septic permits, or access permits).
 - b. "P" means "allowed, with a zoning permit." These uses require a zoning permit. Zoning permits are issued by the Director after administrative review for compliance with the general requirements of this Code prior to establishment of the use. *See* Chapter 9, Section 1, *Approvals and Denials*. Other types of permits (*e.g.*, well permits, septic permits, or access permits) may also be required.
 - c. "L" means "limited use." Limited uses require a zoning permit and sketch or site plan approval. Zoning permits are issued by the Director After administrative review for compliance with specific standards that pertain to the use, as well as the general requirements of this Code. Applications for limited uses may be referred to specific referral agencies. If there is an asterisk (*) next to the L, then public notice of the application is required pursuant to Chapter 8, Section 4, *Preliminary and Final Plats Public Hearing Review. See* Chapter 9, Section 1, *Approvals and Denials.* Other types of permits (*e.g.*, well permits, septic permits, or access permits) may also be required.
 - d. "C" means "conditional use." Conditional uses are subject to public hearing review for compliance with specific standards that pertain to the use, the general standards for all conditional uses, and the general requirements of this Code. Applications for conditional uses will be referred to referral agencies. Public notices of hearings on the application are required pursuant to Chapter 8, Section 4, *Preliminary and Final Plats Public Hearing Review*. Conditional use permits are issued by the Planning Department County after public hearing review and approval by the Board of County Commissioners. *See* Chapter 9, Section 2, *Continuances and Withdrawal*. Other types of permits (*e.g.*, well permits, septic permits, or access permits) may also be required.
 - e. "—" means that the use is not allowed in the specified zoning district.
- 3. **Multiple Uses.** In instances where a proposed development will combine more than one listed use, each listed shall be evaluated independently for compliance with applicable standards.

AGENDA SUMMARY FORM

PAONIA		
Summary:		
Notes:		